ENGINEERING & PROPERTY MANAGEMENT



PROJECT STRATEGY REPORT

	May 26, 2012	
PAGE #	PROJECT TYPE	# OF PROJECTS
ECONOMIC DEVELOPMENT		6
1-3	Business Corridor Program	3
4	Eastside Strategy	1
5	Economic Development – Misc.	1
6	Smart Growth	1
FACILITIES		13
7-8	Facilities Maintenance	2
9-10	Facilities Replacement	2
11-19	New Facilities	9
NEIGHBORHOC	DDS	66
20-22	Area Plans	3
23-47	Neighborhood Improvements	25
48-59	Sidewalks, Non-Thoroughfare	12
60	Sidewalks, Non-Thoroughfare (on hold)	1
61-79	Sidewalks, Thoroughfare	19
80-85	Sidewalks, Thoroughfare (on hold)	6
STORM WATER		56
86-110	Flood Control	25
111-117	Minor Capital Improvements	7
118-125	Stream Restoration	8
126-127	Transit Project Support	2
128-141	Water Quality/Pollution Control	14
TRANSPORTAT	TION	42
142-146	Center City Transportation Program	5
147-150	Farm-To-Market Roads	4
151-155	Intersection Capacity & Multi-Modal	5
156-163	Local Roads	8
164-167	Minor Roadway Improvements	4
168	Public Transit	1
169-170	State Road Projects	2
171	Street Connectivity	1
172-183	Transportation Miscellaneous	12
TOTAL # OF PR		183

<u>IMPORTANT NOTE</u>: SEE THE "NOTICE TO USERS" FOLLOWING THE COVERSHEET FOR A SUMMARY OF CHANGES MADE FROM LAST MONTH'S REPORT.

NEXT REPORT: JUNE 30, 2012

NOTICE TO USERS

➡ PLEASE BE AWARE THAT WE ARE CONTINUING TO MAKE CHANGES TO IMPROVE THE REPORT'S QUALITY. IF YOU HAVE A NEED FOR PRECISE SCHEDULE INFORMATION FOR A PROJECT, PLEASE CONTACT THE PROJECT MANAGER TO ENSURE YOUR NEED IS MET.

➡ THE FOLLOWING ARE NEW OR REVISED PROJECT LISTINGS:

PAGE #	PROJECT NAME	REMARKS
9	CMU Dry Storage Shed	New Listing
10	Fire Investigations Facility Renovations	New Listing
12	BSS Spratt Street Upfit	New Listing
17	Fire Station #20 Renovations	New Listing
67	Mineral Springs Road Sidewalk	Reactivated
73	South Boulevard Sidewalk	Reactivated
96	Hinsdale-Tinkerbell SDIP	New Listing

➡ THE FOLLOWING PROJECTS WERE NOTED AS BEING COMPLETE, ON HOLD INDEFINITELY, OR CANCELED IN THE LAST EDITION OF THIS REPORT, AND ARE OMITTED FROM THIS REPORT:

PROJECT TYPE	PROJECT NAME	REASON FOR OMISSION
Sidewalk	Murrayhill/Wedgewood Sidewalk	Completed
Transportation	Fred D. Alexander Blvd., Section B-2	Completed

E&PM'S ASSIGNED PROJECT I.D. NUMBER
USUALLY THE PROJECT LOCATION & TYPE
IDENTIFIES THE CIP SECTION
IDENTIFIES THE SPECIFIC CIP PROGRAM
THE PROJECT'S PRIMARY ACCOUNT NUMBERS
E&PM'S PRIMARY CONTACT FOR THE PROJECT
PM'S OFFICE PHONE #
ENGINEER / ARCHITECT DESIGNING THE PROJECT

Project Summary:

A BRIEF DESCRIPTION OF THE PROJECT AND ITS GOALS.

Project Update:

Look Ahead:	COMMENTS CONCERNING ACTIVITIES & MILESTONES EXPECTED TO OCCUR IN THE NEXT 90 DAYS.
Current Status:	A BRIEF SUMMARY OF ACTIVITIES AND ISSUES DEALT WITH IN THE PAST 30 DAYS, OR UPCOMING IN THE NEXT 30 DAYS DAYS.
Last Month:	CURRENT STATUS COMMENTS FROM THE PREVIOUS MONTH'S REPORT.

Cost & Schedule Commitments:

Estimated Cost @ Completion:		IF E&PM HAS ESTABLISHED A TARGET FOR THE TOTAL OVERALL COST OF COMPLETING THE PROJECT,THAT FIGURE WILL APPEAR HERE. A "\$0" FIGURE WILL APPEAR IF THE TARGET HAS NOT BEEN SET.
Planning Activities: Design Activities: Real Estate Activities: Bid Phase Activities:	FOR THESE PHASES, E&PM WILL GIVE THE START AND END DATES IN A "QUARTER OF THE CALENDAR YEAR" FORMAT FOR ANY PHASE UNDERWAY OR EXPECTED TO START IN THE NEXT 90 DAYS. DATES FOR A PHASE MAY CHANGE FROM MONTH TO MONTH, DEPENDING OF THE PROGRESS OF OUR WORK. IF A PHASE IS SCHEDULED TO START MORE THAN 90 DAYS AFTER THE REPORT DATE, ITS SCHEDULE IS LISTED AS "TBD" = "TO BE DETERMINED"	
	IFE	PM HAS ESTABLISHED A TARGET SCHEDULE FOR CONSTRUCTING THE
Construction Activities Landscape Bid Activitie Landscape Activities:	PRO IN A "TBD WOF	JECT, THE START AND END DATES PER THAT SCHEDULE WILL APPEAR HERE "QUARTER OF THE CALENDAR YEAR" FORMAT. IF NO TARGET HAS BEEN SET, " IS SHOWN. A SCHEDULE FOR LANDSCAPING MAY ALSO BE SHOWN IF SUCH RK IA A PART OF THE PROJECT, AND A CONSTRUCTION TARGET SCHEDULE BEEN SET.

PRINTING DATE

A VICINITY MAP IS INCLUDED FOR EACH PROJECT TO INDICATE ITS GENERAL LOCATION AND LIMITS.

TABLE OF CONTENTS

_

ReportDate

Project Name

10th/Central/Louise Pedestrian Improvements	20
911 Communications Center	11
Alanhurst / Cherrycrest SWCIP	86
Ardrey Kell Pedestrian Improvements at Lancaster Hwy	172
Ardrey Kell S'walk and Pedestrian Beacon	173
Arrowood Rd / Nations Ford Rd Intersection Improvements	151
Ashley Farm Pond Rehabilitation	128
Ashley/ Tuckaseegee Sidewalk	61
Back Creek Church Rd- FTM Improvements	147
Ballantyne C. Sidewalk at Brittany Oaks Drive	62
Ballantyne Commons Prkwy/ Elm Ln Intersection	152
Barringer Bridge Replacement	174
Bay St-Pecan Ave Intersection Improvements	175
Beatties Ford Rd Business Corridor	1
Beatties Ford Rd. (Capps Hill Mine Rd. to Sunset Rd.) Widening	156
Beckwith-Meadow SDIP	87
Belmont - NCDOT Improvements	23
Betty Coleman Pond Improvements	129
Birnen Pond Improvements	130
Blenhein Storm Water CIP	88
Blue Heron Drive Sidewalk Improvements	48
Bongaard Pond Improvement Project	131
Boyce Road Sidewalk (Sardis to Terrace)	49
Brentwood Place	89
Brevard St (MLK Blvd to Trade) Improvements	157
Brookshire-Hovis-Oakdale Intersection Improvements	153
Browne Road Left-Turn Lane at Hucks Road	164
Bryant Park Area Plan	21
BSS Spratt Street Upfit	12
Carmel Rd 1 (Carmel Commons-Johnston) Sidewalk	63
CATS Bus Stop Improvements	168
CATS Fuel Fare Wash Facility Renovation - N. Davidson St	13
Cedars East Storm Drainage Improvements	111
Celia Ave Culvert	90
Central Yard Washout Facility	132
Cherokee/ Scotland Flood Control	91
City Boulevard Extension	176
City View Stream Restoration	118
CMPD Eastway Station	14
CMPD Steele Creek Station	15
CMS-South Park Watershed Enhancement	133
CMU Dry Storage Shed	9
Coliseum Creek Stream Restoration	119
Collins Park Branch Stream Restoration	120

ReportDate

Project Name	Page
Colonial Village/ Sedgefield NIP	24
Commonwealth-The Plaza Business Corridor	2
Community House Rd FTM	148
Conv Ctr Ph 2 Mechanical Upgrades	7
Conv Ctr Ph 3 Mechanical Upgrades	8
Conway / Briabend Storm Drainage CIP	92
Cottonwood / Joe Sidewalk	50
Coulwood Stream Restoration	121
Coulwood/Gum Branch/Kentberry Sidewalk	51
Delta Lake NIP	25
East Ford Rd. Sidewalk	52
East Forest Ph2 NIP	26
Eastburn Storm Water CIP	93
Eastway / Medford Drainage Improvements	27
Eastway-Sheffield NIP	28
Eastwoods NIP	29
Edgewater/Rosecrest SDI	94
Enclave Pond Rehab	134
Enderly Park NIP	30
Farm Pond NIP	31
Fifth St Sidewalk Widening	177
Fifth St. Streetscape	22
Finchley-Purser/Shamrock Hills NIP	32
Fire Administration Headquarters	16
Fire Investigations Facility Renovations	10
First Ward Storm Drainage Improvements	126
Fourth St (Tryon-Brevard) Sidewalk Widening	142
Freedom Drive Widening	169
FS 20 Renovation	17
FY08 Accessible Ramp/S'Walk Installation	178
Gaynor SWCIP	95
Glassy Creek Stream Restoration	122
Graham Street Sidewalk at I-85	64
Greenhaven / Pierson Drive Storm Drainage Improvements	112
Grove Park NIP	33
Hampton Storm Drainage CIP	113
Hill Street Minor SDI	114
Hinsdale-Tinkerbell SDIP	96
Hope Valley / Oak Forest NIP	34
Hoskins Rd. S'walk (Rozzelles Ferry to Tennessee Ave)	65
Howie Acres NIP, Phase 2	35
Hunter Acres Pond	135
Idlewild Road Widening	158
Ivey's Pond & Dam Enhancement	136
Johnson & Wales Way/4th St/Trade St	143

ReportDate

Project Name	Page
Johnston-Oehler FTM	149
Kenilworth / Romany SDIP	97
Kilborne (Eastway-Central) Sidewalk	80
Lincoln Heights SDIP	115
Lincoln/W Hts 1 NIP	36
Lincoln/W Hts 2 NIP	37
Little Rock Road Realignment	170
Louise Ave CIP	98
Louise Ave. Equip. Maintenance Facility Expansion	18
Lyon Court SDIP	99
Mallard Creek (Crescent View to Lexington Approach) SdWlk	66
Manning-Wintercrest Sidewalk	53
Markland/ Wedgefield Sidewalk	54
McAlway/ Churchill Storm Water Improvements	100
McCrorey Heights NIP	38
McDonald Avenue Sidewalk	55
McDonald Pond Rehabilitation	137
McKee / Providence Intersection Improvements	154
Meadowridge SWCIP	101
Michael Baker Bridge Replacement	179
Milhaven Lane Sidewalk	56
Mineral Springs Rd (Burgundy to Neal) Sidewalk	67
Myrtle / Morehead Storm Drainage Improvements	102
N Church St. Improvements at Wadsworth Place	180
N. Tryon Business Corridor (Dalton Ave. to 30th St.)	3
Nations Ford Sidewalk (Tryon-Tyvola)	68
Nevin NIP	39
Nevin Rd (Lake Rd- Alpine Ln) Sidewalk	69
Nevin Rd - Gibbon Rd Sidewalk	81
Newell Stream Restoration Project	123
Newell-South NIP	40
NorthPark Pond	138
Oakdale Road FTM Improvements	150
Oakhurst Redevelopment	5
Old Mt. Holly Sidewalk (Windy Valley to Toddville)	57
Old Statesville Rd at David Cox Road	165
Orvis Street Sidewalk	58
Overpass / Underpass Projects	144
Park Rd Pedestrian Crossing	70
Parkwood Ph 1 Storm Drainage Improvements	103
Pawtucket NIP, Phase 1	41
Pete Brown Road Extension	171
Peterson Drive SDI	104
Pickway Pond	139
Poindexter LRT X-ing	6

_

Project	Name
---------	------

Ponderosa NIP	42
Poplar 2-Way Conversion	145
Pressley Rd Culvert Replacements	116
Princeton-Somerset Storm Drainage Improvements	117
Prosperity Church Rd Intersection Improvements	166
Prosperity Ridge Connection	167
Prosperity Village NW Thoroughfare Extension	159
Providence (Mammoth Oaks to Barden) Sidewalk	82
Rea Road Widening	160
Reedy Creek Stream Restoration	124
Remount (West Blvd - RR Tracks) Sidewalk	71
Renaissance Park Stream Restoration	125
Revolution Park NIP	43
Robinhood / Dooley SWCIP	105
Rozzelles Ferry Sidewalk (Hovis to Old Mt. Holly)	72
Sedgefield Area Safe Routes to Schools	59
Shadowlake Pond Rehabilitation	140
Shamrock Gardens NIP	44
Sharon (Bramwyck-Chandworth) Sidewalk	83
Shillington Storm Water CIP	106
Shopping Center Drive Extension	161
South Blvd (Carolina Pavillion to Westinghouse) Sidewalk	73
Statesville Road (I-85 to Sunset) Widening	162
Stonewall Street Improvements	163
Streetcar Starter Project (Trade/Brevard to Elizabeth/Hawthorne)	4
Sugar Creek Rd (Eastway-Anderson) Sidewalk	74
Sugaw Creek/Ritch NIP	45
Sunnyvale-Chandworth SWCIP	107
Sunset Road Sidewalk	84
Sweden Rd. Equip. Maintenance Facility Expansion	19
Thermal Road Median at Charter Place	181
Thomasboro-Hoskins Ph4-Bradford	46
Toddville Rd S'walk (Freedom to Tuckaseegee)	75
Trade Street SWCIP	127
Tryon (Billy Graham to I-77) Sidewalk	76
Tryon (Carson-Stonewall) Road Conversion	146
Tryon (Tyvola-Nations Ford) Sidewalk	85
Tryon Hills NIP	47
Tryon St/Austin Drive Safety Improvements	182
Underscape Improvements	183
University City Blvd. Sidewalk	_00 77
Water Oak SDIP	108
West Blvd (Dawnalia Dr to RR Bridge) Sidewalk	78
West Tyvola (Old Steele Creek Rd - West Blvd) Sidewalk	79
Westridge/ Allenbrook Drainage / Stream Restoration	109

ReportDate

Page

ReportDate

Table of Contents

_

Project Name	Page
Wilson Pond	. 141
Wiseman SDI	. 110
Woodfox / Rounding Run Sidewalk	. 60
WT Harris Blvd/The Plaza Intersection Imp	. 155

PROJECT REPORTS

Project Number:	512-07-062
Project Title:	Beatties Ford Rd Business Corridor
Program Category:	ECONOMIC DEVELOPMENT
Program Title:	Business Corridor Program
Fund/Center:	2010/0049320
Project Mgr:	Tom Russell
Project Mgr Phone:	704-336-4639
Consultant:	URS Corporation - North Carolina

Project Summary:

This FY07 project is part of the CED (Community Economic Development, formerly Business Corridor) program. It will provide median and pedestrian refuges along Beatties Ford Road from LaSalle St. to I-85. Other improvements may include stamped cross-walks and landscaping.



 Project Update:
 Look Ahead:
 Complete real estate acquisition, bid phase, and utility relocation.

 Current Status:
 (May 2012) Real Estate acquisition complete for all 42 parcels. Bid Phase started March 6, 2012 and continues. Bid opening is scheduled for May 31, 2012. Duke Energy started their utility relocation work on May 16, 2012.

 Last Month:
 (April 2012) Real Estate acquisition is essentially complete for 42 parcels. 42 of the 42 parcels have been acquired. Waiting for 3 parcels to be closed out by the attorney's office. Bid Phase is underway. Project was advertised on May 12, 2012. Bid opening is scheduled for June 7, 2012. Council award date is scheduled for July 23, 2012. Still waiting on Duke Energy to start utility relocation work. (March 2012) Real Estate acquisition is in full progress for 42 parcels. 40 of the 42 parcels have been acquired. Bid Phase started March 6, 2012. Utility poles for relocation have been staked by

Cost & Schedule Commitments:

Estimated Cost @ Completion:	\$3,650,000.00
Planning Activities:	Complete
Design Activities:	Complete
Real Estate Activities:	Complete
Bid Phase Activities:	In-progress/End 3rd Q 2012
Construction Activities:	Start 1st Q 2013/End 4th Q 2013

May 26, 2012

Project Number:	512-07-063	
Project Title:	Commonwealth-The Plaza Business Corridor	
Program Category:	ECONOMIC DEVELOPMENT	
Program Title:	Business Corridor Program	
Fund/Center:	2010/0049322	
Project Mgr:	Tom Russell	
Project Mgr Phone:	704-336-4639	
Consultant:	KIMLEY-HORN AND ASSOCIATES, INC.	

Project Summary:

This FY07 project is part of the CED (Community Economic Development, formerly Business Corridor) program. It will provide streetscape enhancements along Commonwealth Avenue from Pecan Avenue to The Plaza, and along the Plaza from Commonwealth Ave, to Central Avenue. Improvements may include sidewalks, planting strips, pedestrian refuge islands, stamped cross-walks, street trees, landscaping, etc.



Vicinity Map

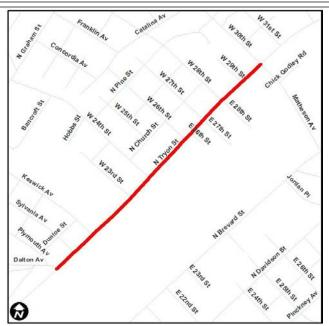
Project Update:	
Look Ahead:	Complete construction.
Current Status:	(May 2012) Construction started on February 9, 2012. Construction continues. Storm Drainage installation is complete
Current Status.	by Ferebee Construction on right side of Commonwealth Avenue from Pecan towards the Plaza. Demolition of right side is complete and curb/gutter installation has begun. Concrete work continues for curb/gutter and sidewalk on right side of Commonwealth from Pecan to the Plaza.
Last Month:	(April 2012) Construction started on February 9, 2012. Construction continues. Storm Drainage installation is complete by Ferebee Construction on right side of Commonwealth Avenue from Pecan towards the Plaza. Demolition of right side is complete and curb/gutter installation has begun. (March 2012) Construction started on February 9, 2012. Construction continues. Additional "businesses are open" signs are up. CMU installation of new 6" waterline was
Cost & Schedule Co	completed on Thomas Avenue. Storm Drainage installation by Ferebee Construction continues on Commonwealth
Cost & Schedule Co	ommunents.
Estimate	d Cost @ Completion: \$3,400,000.00

Planning Activities: Complete Design Activities: Complete Real Estate Activities: Complete Bid Phase Activities: Complete Construction Activities: In-progress/End 3rd Q 2013

Project Number:	512-10-039	
Project Title:	N. Tryon Business Corridor (Dalton Ave. to 30th St.)	
Program Category:	ECONOMIC DEVELOPMENT	
Program Title:	Business Corridor Program	
Fund/Center:	2010/0047440	
Project Mgr:	Tom Russell	
Project Mgr Phone:	704-336-4639	
Consultant:	KIMLEY-HORN AND ASSOCIATES, INC.	

Project Summary:

This project will promote economic development for this area through infrastructure improvements. The project will extend along North Tryon Street from Dalton Avenue to 30th Street. It will provide a safer pedestrian environment by installing traffic calming features, crosswalks, sidewalks, planting strips, decorative lighting, and bike lanes, and by reducing the number and / or size of driveway openings. The project addresses City Council's goals for incenting development and supporting growth in distressed business corridors.



Vicinity Map

Project Update: Look Ahead:	Complete planning phase and start design phase.
Current Status:	(May 2012): Kimley Horn is incorporating project team's comments to finalize Planning Report. Project team is working on council action for design amendment for the new recommended one-way pair alternative and green roads initiative.
Last Month:	(April 2012): Project team presented project again at the NorthEnd Partners meeting on April 4, 2012. Kimley Horn completed draft Planning Report and project team is currently reviewing. Project will require design amendment for the new recommended one-way pair alternative. (March 2012): Second public meeting for the planning phase occurred on February 21, 2012 at Extravaganza from 6-8 pm where the preferred alternative One-Way pair was presented. Kimley Horn is currently working on wrapping up the Planning Report and then design will start. Project will require

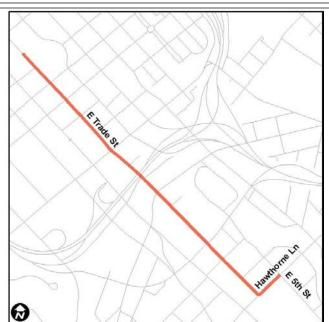
Estimated Cost @ Completion:\$0.00Planning Activities:In-progress/End 2nd Q 2012Design Activities:Start 2nd Q 2012/End 3rd Q 2014Real Estate Activities:TBDBid Phase Activities:TBDConstruction Activities:TBD

May 26, 2012

Project Number:	512-11-001	
Project Title:	Streetcar Starter Project (Trade/Brevard to Elizabeth/Hawl	
Program Category:	ECONOMIC DEVELOPMENT	
Program Title:	Economic Development - Miscellaneous	
Fund/Center:	2010/0049345	
Project Mgr:	John Mrzygod	
Project Mgr Phone:	704-336-2245	
Consultant:	URS Corporation - North Carolina	

Project Summary:

The Streetcar Starter Project will design and build the a streetcar system from the Charlotte Transit Center to Presbyterian Hospital along Trade Street and Elizabeth Avenue. The project is partially funded by an FTA Urban Circulator Grant.



Vicinity Map

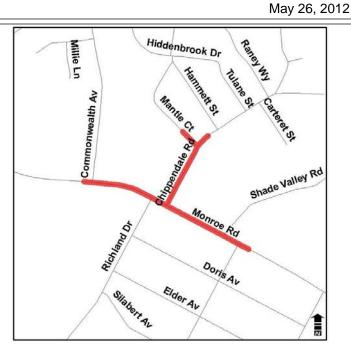
Project Update: Look Ahead:	Complete the construction plans in the 3rd quarter of 2012 and begin bid phase.
Current Status:	(May 2012) The 90% plans have been reviewed and comments are being resolved. The specifications are being reviewed and comments are being resolved. The Safety & Security Documents are being worked on and will be completed by the end of July. The first utility work on the corridor is underway and scheduled to be completed by the end of May. Other companies have began work this month. Working to resolve final issues in order to complete the bid package.
Last Month:	(April 2012) The 90% Track & Civil Plans have been reviewed and the comments have been returned to the consultant for resolution. The 90% Systems Plans were submitted and are under review. Draft specifications and a draft cost estimate have been submitted for review. The first utility work on the corridor is underway; others are scheduled to begin in May. Continuing to work through utility coordination issues.

Estimated Cost @ Completion: \$37,000,000.00 Planning Activities: Design Activities: In-progress/End 2nd Q 2013 Real Estate Activities: In-progress/End 1st Q 2013 Bid Phase Activities: Start 3rd Q 2012/End 4th Q 2012 Construction Activities: Start 1st Q 2013/End 1st Q 2015

Project Number:	512-12-026
Project Title:	Oakhurst Redevelopment
Program Category:	ECONOMIC DEVELOPMENT
Program Title:	InHouse Planning & Design Dev
Fund/Center:	2010/0000000
Project Mgr:	Jack Fulghum
Project Mgr Phone:	704-336-3646
Consultant:	In-House Design Project

Project Summary:

This project is being built to promote community growth and redevelopment and improve safety by widening Monroe Road with the addition of left-turn lanes and realigning Chippendale Road to form intersection with Richland Drive. The project will include curb and gutter, storm drain, sidewalk, and bike lane.



Vicinity Map

Project Update: Look Ahead:	Approval of change control to set BSC and budget. 50% plans sent to utilities for review and design.
Current Status:	Working on 50% plans.
Last Month:	25% review.

Cost & Schedule Commitments:

Estimated Cost @ Completion: \$0.00 Planning Activities: Complete Design Activities: In-progress/End 4th Q 2014 Real Estate Activities: TBD Bid Phase Activities: TBD Construction Activities: TBD

Project Number:	512-12-017
Project Title:	Poindexter LRT X-ing
Program Category:	ECONOMIC DEVELOPMENT
Program Title:	Smart Growth
Fund/Center:	2010/0049444
Project Mgr:	Sharon Buchanan
Project Mgr Phone:	704-336-2044
Consultant:	Consultant Not Required

Project Summary:

Project will consist of design and construction of a new street crossing over the Lynx Blue Line track at Poindexter Dr. This project is a public/private initiative. City is participating at a 2/3 level up to \$800K

(Vicinity Map Not Yet Available)

Vicinity Map

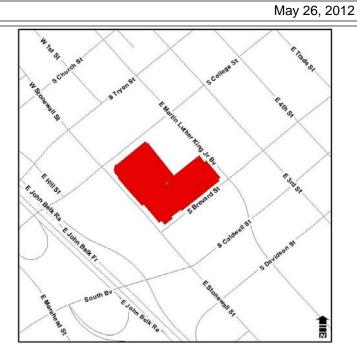
Project Update: Look Ahead:	Complete 90% design by June 25, 2012.
Current Status:	April 2012 - The 60% design plans were reviewed by the project team May 17. CATS is still working to get the Communications and Signalization Consultant under contract.
Last Month:	April 2012 - The contract with Gannett Fleming is being executed and design is underway via a Letter of Intent. The final draft of the Project Plan is being reviewed by the Core Team Members (including 12 from CATS).

Estimated Cost @ Completion:	\$1,300,000.00
Planning Activities:	
Design Activities:	In-progress/End 1st Q 2013
Real Estate Activities:	
Bid Phase Activities:	Start 3rd Q 2012/End 4th Q 2012
Construction Activities:	Start 1st Q 2014/End 1st Q 2014

Project Number:	512-12-019
Project Title:	Conv Ctr Ph 2 Mechanical Upgrades
Program Category:	FACILITIES INVESTMENT
Program Title:	Facilities Maintenance
Fund/Center:	2038/0033702
Project Mgr:	Jeff Furr
Project Mgr Phone:	704-336-7046
Consultant:	Consultant Not Required

Project Summary:

Convention Center Mechanical Improvements includes design and construction of energy improvements to the chiller system. This work involves the repiping, addition of new pumps, sensors and controls, and operations that will result in improved in-door air quality and energy efficiencies.



Vicinity Map

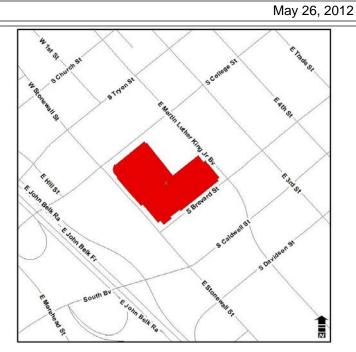
Project Update: Look Ahead:	Complete construction documents and specifications and begin bid phase. Continue to look for ways to maintain or lower project costs. The specifications may include bid alternates in efforts to ensure project costs are within budgeted funds. Schedule work so that construction can begin shortly after the DNC.
Current Status:	Construction documents are complete and bid phase is underway. System modifications include piping system rework to improve flow and control within and between the facilities, conversion of pumps/motors to variable speed drives, and to improve system operations of the chiller and boilers. The project team will continue meeting with Duke Energy over the coming weeks as the energy incentive rebate process moves forward. The project team has met several times to discuss funding availability and strategies. The bid documents include 2 alternates and associated allowances that will be implemented as funding availability is determined following bid opening. The boiler system (Phase III) plans are no
Last Month:	Construction documents continue to be reviewed and revised due to results of the completed optimization study which was presented to the project team on 3/26/12. The study identified design modifications to be made to the piping system, motor sizes, and controls. These changes will have minor implications to the project construction cost and will set up the chiller plant for further optimization efforts by Johnson Controls Inc. The project team will be meeting with Duke Energy in the coming days to begin the energy incentive rebate process. The incentive rebate amount has not yet

Estimated Cost @ Completion:	\$1,250,000.00
Planning Activities:	
Design Activities:	Complete
Real Estate Activities:	
Bid Phase Activities:	In-progress/End 4th Q 2012
Construction Activities:	Start 2nd Q 2014/End 3rd Q 2014

Project Number:	512-12-020
Project Title:	Conv Ctr Ph 3 Mechanical Upgrades
Program Category:	FACILITIES INVESTMENT
Program Title:	Facilities Maintenance
Fund/Center:	2038/0033702
Project Mgr:	Jeff Furr
Project Mgr Phone:	704-336-7046
Consultant:	Consultant Not Required

Project Summary:

Convention Center Mechanical Improvements includes design and construction of energy improvements to the boiler system. This work involves the repiping, addition of new pumps, sensors and controls, and operations that will result in improved in-door air quality and energy efficiencies.



Vicinity Map

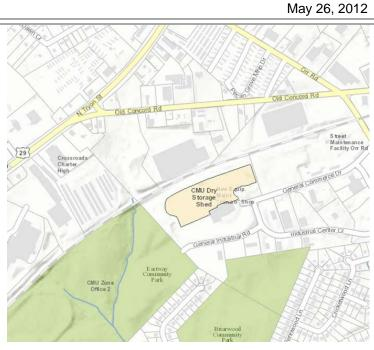
Project Update: Look Ahead:	Complete construction documents and specifications and begin bid phase. Continue to look for ways to maintain or lower project costs. The specifications may include bid alternates in efforts to ensure project costs are within budgeted funds. Schedule work so that construction can begin shortly after the DNC.
Current Status:	Construction documents are complete and bid phase is underway. System modifications include piping system rework to improve flow and control within and between the facilities, conversion of pumps/motors to variable speed drives, and to improve system operations of the chiller and boilers. The project team will continue meeting with Duke Energy over the coming weeks as the energy incentive rebate process moves forward. The project team has met several times to discuss funding availability and strategies. The bid documents include 2 alternates and associated allowances that will be implemented as funding availability is determined following bid opening. The boiler system (Phase III) plans are no
Last Month:	Construction documents continue to be reviewed and revised due to results of the completed optimization study which was presented to the project team on 3/26/12. The study identified design modifications to be made to the piping system, motor sizes, and controls. These changes will have minor implications to the project construction cost and will set up the boiler plant for further optimization efforts by Johnson Controls Inc. The project team will be meeting with Duke Energy in the coming days to begin the energy incentive rebate process. The incentive rebate amount has not yet

Estimated Cost @ Completion:	\$450,000.00
Planning Activities:	
Design Activities:	Complete
Real Estate Activities:	
Bid Phase Activities:	In-progress/End 4th Q 2012
Construction Activities:	Start 2nd Q 2014/End 3rd Q 2014

Project Number:	512-11-032
Project Title:	CMU Dry Storage Shed
Program Category:	FACILITIES INVESTMENT
Program Title:	Facilities Replacement
Fund/Center:	0000/000000
Project Mgr:	David Smith
Project Mgr Phone:	704-336-4626
Consultant:	ARMSTRONG GLEN, P.C.

Project Summary:

Construction of a new dry storage shed for CMUD Zone 2 to protect items such as stone, topsoil, etc. that are sensitive to moisture. The building will be approximately 85' deep x 42' wide x 26' tall, constructed with reinforced concrete walls and a rolled steel beam roof structure. Four storage bins for materials will be provided and due to the open building front, no lighting will be needed, nor will any mechanical or electrical systems.



Vicinity Map

Project Update: Look Ahead:	Continue design of structure.
Current Status:	May: Preliminary design of structure is nearing completion. Encumbered contract has been received from Contracts.
Last Month:	April: Still waiting for contract to be encumbered. Design is proceeding under a letter of intent.

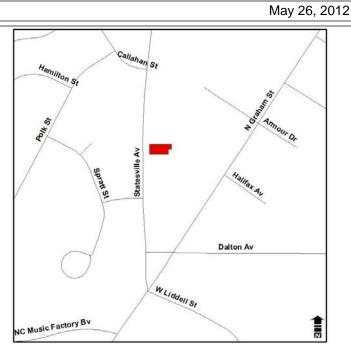
Cost & Schedule Commitments:

Estimated Cost @ Completion: \$0.00 Planning Activities: Design Activities: In-progress/End 1st Q 2013 Real Estate Activities: Bid Phase Activities: TBD Construction Activities: TBD

Project Number:	512-12-052
Project Title:	Fire Investigations Facility Renovations
Program Category:	FACILITIES INVESTMENT
Program Title:	Facilities Replacement
Fund/Center:	2010/0047794
Project Mgr:	Bruce Miller
Project Mgr Phone:	704-336-4469
Consultant:	Consultant Not Required

Project Summary:

This existing facility will be renovated to house the Fire Arson Task Force (Fire Investigations). This facility is located at 1222 Statesville Avenue.



Vicinity Map

Project Update: Look Ahead:	Convene project team and begin development of the intiation document
Current Status:	May 2012: New project just starting.

Last Month:

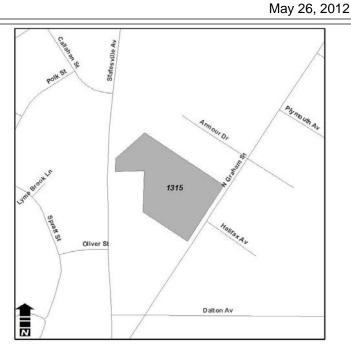
Cost & Schedule Commitments:

Estimated Cost @ Completion: \$0.00 Planning Activities: Design Activities: Real Estate Activities: Bid Phase Activities: Construction Activities:

Project Number:	512-11-037
Project Title:	911 Communications Center
Program Category:	FACILITIES INVESTMENT
Program Title:	New Facilities
Fund/Center:	2010/
Project Mgr:	Bruce Miller
Project Mgr Phone:	704-336-4469
Consultant [.]	

Project Summary:

This project will involve design and construction of a co-located Communications Center housing CMPD, CFD, Mecklenburg County Emergency Operations Center (EOC), Mecklenburg County Sheriff's Office and potentially Medic. If availability of funding permits, 311, CDOT's traffic cameras and a data center may be built into this hardened facility. The facility will be constructed on a 4.79 acre site located at 1315 N. Graham St., adjacent to the future Fire Administration Headquarters located at 500 Dalton Avenue. An additional 2.14 acres at 1419 N. Graham St. abutting this site may potentially be purchased if warranted by facility needs, and if funding is available.



Vicinity Map

Project Update:	
Look Ahead:	Complete Programming Study for possible user groups and space needs. Develop Scope of Services and fee proposal negoiations.
Current Status:	(May 2012) A final copy of the Programming Study has been completed, and the Programming Study presentation is scheduled for May 24, 2012. G. H. Griffin Wrecking Co., Inc. is currently dismantling the old Parnell-Martin building at 1315 N. Graham Street. The BSC schedule for the new facility will be set after City Council approval of funds and completion of Schematic Phase. Project Manager, Bruce Miller at 704-336-4469.
Last Month:	(April 2012) A draft copy of the Programming Study has been submitted to the project team for review and the final Programming Study presentation is scheduled for May 24, 2012. G. H. Griffin Wrecking Co., Inc. were given a NTP on April 13, 2012, to start the dismantlement of the old Parnell-Martin building at 1315 N. Graham Street. The BSC schedule for the new facility will be set after City Council approval of funds and completion of Schematic Phase. Projec Manager, Bruce Miller at 704-336-4469.

Cost & Schedule Commitments:

Estimated Cost @ Completion: \$0.00 Planning Activities: Design Activities: Start 3rd Q 2012/End 1st Q 2014 Real Estate Activities: In-progress/End 1st Q 2014 Bid Phase Activities: TBD Construction Activities: TBD

Project Number:	512-12-039
Project Title:	BSS Spratt Street Upfit
Program Category:	FACILITIES INVESTMENT
Program Title:	New Facilities
Fund/Center:	0000/000000
Project Mgr:	Monifa Hendrickson
Project Mgr Phone:	704-432-2577
Consultant:	Consultant Not Required

Project Summary:

New walls, ceilings, plumbing, ductwork, HVAC controls and new electrical wiring will provide updates to the existing 5,000 SF office space at 531 Spratt Street. Demolition and new construction will renovate existing office space for new offices, new workstations, a new conference room and a new breakroom. This upfit project is in support of consolidating the BSS technology support team into one location.

(Vicinity Map Not Yet Available)

Vicinity Map

Project Update: Look Ahead:	May 2012: Complete bid advertisement and prepare for City Council action item. Begin furniture coordination and finalize FFE product selection. Coordinate relocation of existing City of Charlotte teledata service equipment.
Current Status:	April 2012: Issue design documents for final review and approval. Prepare final documents for the bid phase and finalize the bid schedule. Finalize coordination of relocation of existing City of Charlotte teledata service equipment.
Last Month:	March: 2012: Establish project budget and identify funding source(s). Finalize IDPS documents and coordinate the approval process. Finalize project requirements and coordinate design development.

Cost & Schedule Commitments:

Estimated Cost @ Completion: \$0.00 Planning Activities: TBD Design Activities: In-progress/End 2nd Q 2014 Real Estate Activities: Bid Phase Activities: TBD Construction Activities: TBD

Project Number:	512-11-046
Project Title:	CATS Fuel Fare Wash Facility Renovation - N. Davidson 5
Program Category:	FACILITIES INVESTMENT
Program Title:	New Facilities
Fund/Center:	2010/8020210
Project Mgr:	Monifa Hendrickson
Project Mgr Phone:	704-432-2577
Consultant:	GANNETT FLEMING , INC.

Project Summary:

This North Davidson BOD Facility Renovation and STS Expansion project involves the renovation and expansion an existing CATS Bus Operations Division Facility. Improvements will support CATS bus maintenance activities and allow this campus to service up to 200 fixed route buses and 100 paratransit buses. The proposed Fuel Fare Wash Facility Renovation project will provide upgrades to the existing Fuel Fare Wash Facility and replacement of the existing fuel tank farm. The CATS Fuel Fare Wash facility is located at 929 North Davidson. This project is funded as part of CATS' \$20.7 million of American Recovery and Reinvestment Act (ARRA) stimulus funding through the Transit Capital Assistance Urbanized Program.



Vicinity Map

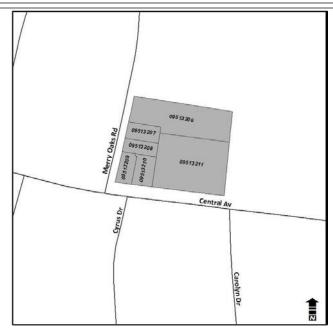
Project Update: Look Ahead:	May 2012: Schedule kickoff meetings, begin construction and mobilize contractors onsite. Finalize environmental coordination for underground tank removal and contaminated material disposal. Finalize installation of the temporary fueling stations and bus fleet parking during construction.
Current Status:	April 2012: Construction contract execution is in progress. Draft environmental coordination documents have been submitted for review on the underground tank removal and contaminated material disposal. Temporary fueling stations and bus fleet parking coordination during construction is in progress.
Last Month:	March 2012: The construction contract execution for Contract D1 Fueling System Upgrade is pending City Council approval. Kick off meetings and mobilization are scheduled to begin.

Estimated Cost @ Completion:	\$0.00
Planning Activities:	Complete
Design Activities:	In-progress/End 2nd Q 2012
Real Estate Activities:	
Bid Phase Activities:	In-progress/End 2nd Q 2012
Construction Activities:	

Project Number:	512-11-004
Project Title:	CMPD Eastway Station
Program Category:	FACILITIES INVESTMENT
Program Title:	New Facilities
Fund/Center:	2010/0047791
Project Mgr:	Michelle Haas
Project Mgr Phone:	704-336-3654
Consultant:	C-DESIGN

Project Summary:

This project will construct a new CMPD building facility to meet current and future needs of the Eastway Patrol and Administration division in addition to housing Neighborhood Services' code enforcement.



Vicinity Map

May 26, 2012

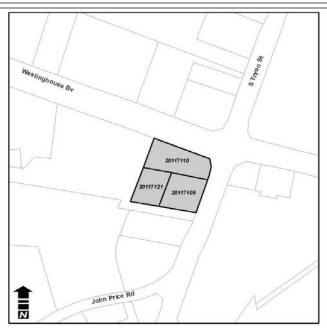
Project Update: Look Ahead:	Look Ahead: Rezoning process continues. Architect beginning Design Development Phase. Exisiting structures will be demolished over the next few months.
Current Status:	May 2012 The Community Meeting required as par tof teh rezoning process was held on May 24th. Architect will prepare the required report for the rezoning process. Schematic Design plans and cost estimate were presented to the Facility Review Committee. At this stage of the project, it appears to be over budget; will do a revised cost estimate during Design Development.
Last Month:	April 2012: Demolition will begin in early May on 3 of the 6 parcels. The architect has submitted schematic design documents. A Facilities Review Committee meeting is scheduled for April 30th. The required Community meeting has been scheduled for May 24th .

Estimated Cost @ Completion:	\$0.00
Planning Activities:	In-progress/End 3rd Q 2012
Design Activities:	In-progress/End 1st Q 2013
Real Estate Activities:	In-progress/End 4th Q 2012
Bid Phase Activities:	TBD
Construction Activities:	TBD

512-11-005
CMPD Steele Creek Station
FACILITIES INVESTMENT
New Facilities
2010/0047792
Michelle Haas
704-336-3654
LITTLE DIVERSIHED ARCHITECTURAL CONSULTING

Project Summary:

This project will construct a new CMPD building facility to meet current and future needs of the Steele Creek Patrol and Administration division.



Vicinity Map

Project Update: Look Ahead:	Construction continues projected to finish July/August 2012
Current Status:	May 2012 Construction continues. Landscaping will be delayed until fall 2012 due to schedule requiring planting to occur in July. HVAC nearly complete. Interior painting continues. Curb being poured. Concrete scheduled to occur in early June. Project is on schedule for August completion.
Last Month:	April 2012: Construction continues to progress. Installation of HVAC equipment continues, data cabling has begun, interior finishes to begin soon. Construction scheduled to be complete in July/August 2012.

Estimated Cost @ Completion:	\$7,000,000.00
Planning Activities:	
Design Activities:	Complete
Real Estate Activities:	In-progress/End 1st Q 2012
Bid Phase Activities:	Complete
Construction Activities:	In-progress/End 2nd Q 2013

Project Number:	512-09-004
Project Title:	Fire Administration Headquarters
Program Category:	FACILITIES INVESTMENT
Program Title:	New Facilities
Fund/Center:	0000/
Project Mgr:	Bruce Miller
Project Mgr Phone:	704-336-4469
Consultant:	FRYDAY & DOYNE, INC.

Project Summary:

Design and construct a new building approximately 36,500 square feet. This building will consolidate some of the following operations; Fire Administration, Emergency Management, and Prevention. The Fire Department will determine and access which operations will be housed in this facility.



Vicinity Map

Project Update: Look Ahead:	Complete construction.
Current Status:	(May 2012) Backfilling foundation walls, underslab plumbing and electrical rough-in ongoing, and CMU walls are being constructed. The BSC construction completion is on schedule for 4th quarter 2013. Project Manager, Bruce Miller at 704-336-4469.
Last Month:	(April 2012) Site grading for the building pad, concrete footings, and block masonry to finish floor elevation has been completed. The BSC construction completion is on schedule for 4th quarter 2013. Project Manager, Bruce Miller at 704-336-4469.
Cost & Schedule Co	ommitments:
Estimate	d Cost @ Completion: \$16,750,000.00
	Planning Activities

Planning Activities:	
Design Activities:	Complete
Real Estate Activities:	Complete
Bid Phase Activities:	Complete
Construction Activities:	In-progress/End 2nd Q 2014

May 26, 2012

Project Number:	512-12-027
Project Title:	FS 20 Renovation
Program Category:	FACILITIES INVESTMENT
Program Title:	New Facilities
Fund/Center:	2010/0036770
Project Mgr:	Bruce Miller
Project Mgr Phone:	704-336-4469
Consultant:	Consultant Not Required

Project Summary:

Project Description: The Project involves planning, design, and construction administration of expansion and renovations of Fire Station #20. This Station is located at 9400 Nations Ford Road. Renovations will include adding an exercise room and bringing station up to today's standards in size, use and function. Expansion will be approximately 1100 square feet.

(Vicinity Map Not Yet Available)

Vicinity Map

Project Update: Look Ahead:	Start Design
Current Status:	(May 2012) The contract with Studio 1 Architects for the renovation of Fire Station 20 has been completed and signed by the Architect. Waiting on final approval from Manager's office and fund encumberance. Project Manager, Bruce Miller at 704-336-4469.
Last Month:	(April 2012) Contracts is in the process of writing and finalizing the design contract with Studio 1 Architects for the renovation of Fire Station 20. Project Manager, Bruce Miller at 704-336-4469.

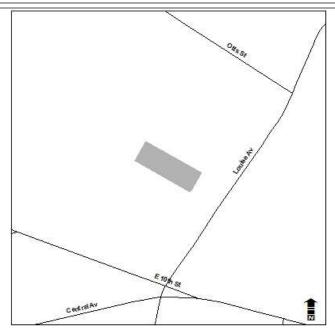
Cost & Schedule Commitments:

Estimated Cost @ Completion: \$0.00 Planning Activities: Design Activities: In-progress/End 1st Q 2013 Real Estate Activities: Bid Phase Activities: TBD Construction Activities: TBD

Project Number:	512-11-002
Project Title:	Louise Ave. Equip. Maintenance Facility Expansion
Program Category:	FACILITIES INVESTMENT
Program Title:	New Facilities
Fund/Center:	2010/0026445
Project Mgr:	David Smith
Project Mgr Phone:	704-336-4626
Consultant:	MORRIS-BERG ARCHITECTS, INC.

Project Summary:

Expansion of existing metal building shop for the addition of 2 drive through bays designed to accommodate large and heavy fire apparatus vehicles. Construction includes new or relocated shop vehicle lifts, fluids pumps and shop mechanical systems, oil/water separator and systems, heating and ventilation, and lighting. Site work includes asphalt pavement removal and replacement, concrete pavement, and storm drainage.



Vicinity Map

Project Update: Look Ahead:	Get final Certificate of Occupancy, receive O&M manuals from the contractor.
Current Status:	May: Concrete pad for above ground storage tank for waste oil has been installed. After tank has been placed and plumbing connections made, project will be able to receive final C.O.
Last Month:	April. Temporary Certificate of Occupancy has been obtained and the building is substantially complete. Equipment Management personnel have started using the new maintenance bays.

Cost & Schedule Commitments:

Estimated Cost @ Completion:	\$1,700,000.00
Planning Activities:	
Design Activities:	Complete
Real Estate Activities:	Complete
Bid Phase Activities:	Complete
Construction Activities:	Completed

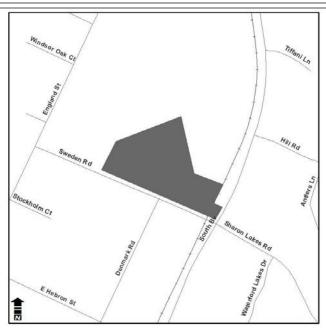
Page 18

May 26, 2012

Project Number:	512-11-003
Project Title:	Sweden Rd. Equip. Maintenance Facility Expansion
Program Category:	FACILITIES INVESTMENT
Program Title:	New Facilities
Fund/Center:	2010/
Project Mgr:	David Smith
Project Mgr Phone:	704-336-4626
Consultant:	THE FWA GROUP, P.A.

Project Summary:

Expand metal building by adding 2 drive-thru bays to the most feasible section of the facility. Consider new two story addition with parts/tires on bottom and office space on upper. Incorporation of new and relocated shop vehicle lift and alignment equipment, fluids pumps and calibration controls, HVAC, mechanical, and interior lighting upgrades. Added floor drains are possible, a new oil/water separator will be installed and storm drainage is included. Site conditions may include evaluation and redesign of vehicular circular patterns and queuing.



Vicinity Map

Project Update: Look Ahead:	Respond to questions during bid phase and issue addenda if necessary.
Current Status:	May: Project will be advertised for bid in early June. Bid phase documents have been delivered to Contracts.
Last Month:	April: BSS-IT review of the building is complete and telecommunications designer has completed their plans and submitteed to the architect. Building permit review is scheduled at Mecklenburg County during the second week of May.

Cost & Schedule Commitments:

Estimated Cost @ Completion: \$0.00 Planning Activities: Design Activities: In-progress/End 2nd Q 2012 Real Estate Activities: Bid Phase Activities: In-progress/End 4th Q 2012 Construction Activities: TBD

Project Number:	512-12-029
Project Title:	10th/Central/Louise Pedestrian Improvements
Program Category:	NEIGHBORHOODS
Program Title:	Area Plan Projects
Fund/Center:	0000/0025132
Project Mgr:	Sharon Buchanan
Project Mgr Phone:	704-336-2044
Consultant:	Consultant Not Required

Project Summary:

This project includes pedestrian crossing improvements at the intersection of 10th/Central/Louise. A planning study will be completed to determine what can be done.

(Vicinity Map Not Yet Available)

Vicinity Map

Project Update: Look Ahead:	Complete professional services process by August 2012.
Current Status:	May 2012: Contract preparation and negotiation is underway. The draft Project Plan is being prepared.
Last Month:	April 2012: Consultant selection is complete and contract preparation will begin next week. The draft Project Plan is being prepared.

Estimated Cost @ Completion:	\$0.00
Planning Activities:	TBD
Design Activities:	TBD
Real Estate Activities:	TBD
Bid Phase Activities:	TBD
Construction Activities:	TBD

Project Number:	512-09-038
Project Title:	Bryant Park Area Plan
Program Category:	NEIGHBORHOODS
Program Title:	Area Plan Projects
Fund/Center:	2010/0025130
Project Mgr:	Sharon Buchanan
Project Mgr Phone:	704-336-2044
Consultant:	In-House Design Project

Project Summary:

Project includes pedestrian improvements along Morehead Street from Wilkinson Blvd to Freedom Dr.



Vicinity Map

Project Update: Look Ahead:	Decorative Pedestrian Lighting installation to be complete by 4th Qtr 2012.
Current Status:	May 2012 - Duke's subcontractor is installing bases for the lights. Light installation will begin next month.
Last Month:	April 2012 - Duke will begin installation of the bases for the lights within the next month.

Cost & Schedule Commitments:

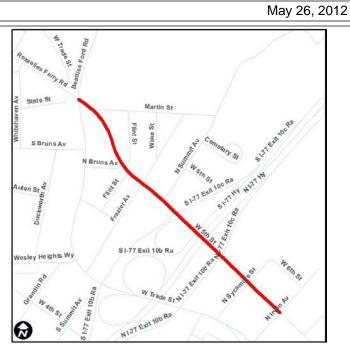
Estimated Cost @ Completion: \$1,200,000.00 Planning Activities: Complete Design Activities: In-progress/End 1st Q 2013 Real Estate Activities: Complete Bid Phase Activities: Complete Construction Activities: Completed

May 26, 2012

512-10-023
Fifth St. Streetscape
NEIGHBORHOODS
Area Plan Projects
2010/0025131
Sharon Buchanan
704-336-2044
In-House Design Project

Project Summary:

Project will include streetscape improvements along 5th Street from Johnson C Smith University to Irwin Avenue.



Vicinity Map

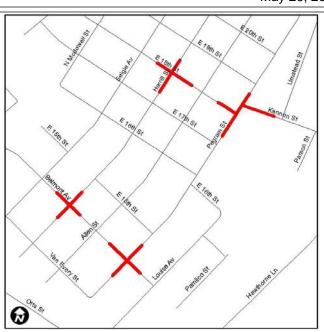
Project Update: Look Ahead:	Real Estate acquisition is scheduled to begin in October 2012.
Current Status:	May 2012: Right-of-way design is complete and plans have been revised and submitted to Survey for plat preparation. A few project team members attended a neighborhood meeting in Biddleville on May 17 to present the project and answer questions. The attendees were very excited about the project.
Last Month:	April 2012: Right-of-way design plans have been distributed to the team for review and the review meeting will be held May 18.

Estimated Cost @ Completion:	\$3,500,000.00
Planning Activities:	Complete
Design Activities:	In-progress/End 3rd Q 2013
Real Estate Activities:	TBD
Bid Phase Activities:	TBD
Construction Activities:	Start 4th Q 2014/End 4th Q 2015

Project Number:	512-07-078
Project Title:	Belmont - NCDOT Improvements
Program Category:	NEIGHBORHOODS
Program Title:	Neighborhood Improvements
Fund/Center:	2010/0047871
Project Mgr:	Jonathan Sossamon
Project Mgr Phone:	704-432-0406
Consultant:	In-House Design Project

Project Summary:

This project entails making intersection improvements at several sites throughout the Belmont Neighborhood. The focus of this project will be to help control speeds and to provide a more pedestrian-friendly atmosphere.



Vicinity Map

Project Update: Look Ahead:	June, '12: The contract execution phase completes and the PCC is expected.
Current Status:	May,'12: The execution phase of the contract continues.
Last Month:	April,'12: NCDOT and City approved the bid winner and City Council approved the contract. The contract is being executed.

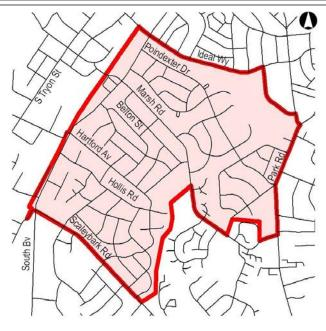
Cost & Schedule Commitments:

Estimated Cost @ Completion: \$1,250,000.00 Planning Activities: Complete Design Activities: Complete Real Estate Activities: Complete Bid Phase Activities: In-progress/End 3rd Q 2012 Construction Activities: TBD May 26, 2012

Project Number:	512-07-032
Project Title:	Colonial Village/ Sedgefield NIP
Program Category:	NEIGHBORHOODS
Program Title:	Neighborhood Improvements
Fund/Center:	0000/0047867
Project Mgr:	Lamar Davis
Project Mgr Phone:	704-336-6006
Consultant:	US INFRASTRUCTURE OF CAROLINA, INC.

Project Summary:

Colonial Village/Sedgefield NIP is a neighborhood bordered by Ideal Way, Park Road, Scaleybark Rd, Industry Rd. Other streets included are Freeland Lane, Yorkshire Dr, and E Cama Street. Proposed project improvements may include (a) roadway and pedestrian improvements, such as curb and gutter, pedestrian refuge islands, bulb outs, signalized crossing improvement, construction of planted medians, new marked pedestrian crossings, pedestrian signals and roadway accommodations for bicycles; (b) new curb alignment to accommodate vehicles, transit, cycles and pedestrians; (c) storm drainage improvements; and (d) water and sewer line replacements.



Vicinity Map

May 26, 2012

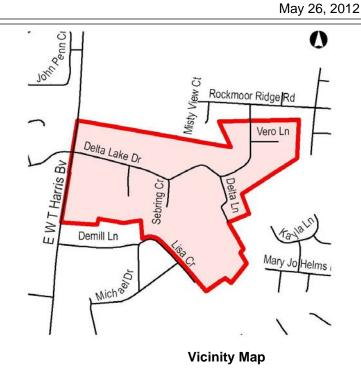
Project Update:	
Look Ahead:	Construction for the Park Road Drainage Improvement Project will continue.Street resurfacing will be handled through Street Maintenance Contract B which will begin in May of 2012 for the NIP project.The Landscaping Project will begin fall 2012.
Current Status:	(May 15, 2012) Construction is 65% complete. The neighborhood Improvement Project is complete with the exception of improvements proposed for a section of Sunset Drive from Park Road to Poindexter Drive. The Park Road Drainage Improvement project is in progress.
Last Month:	(April 20 2012) Construction is 60% complete. The neighborhood Improvement Project is complete with the exception or improvements proposed for a section of Sunset Drive from Park Road to Poindexter Drive. The Park Road Drainage Improvement project is in progress. The improvements will begin at the Kenilworth Ave and Park Road Intersection and end on Sunset Drive.

Estimated Cost @ Completion: \$5,000,000.00 Planning Activities: Complete Design Activities: Complete Bid Phase Activities: Complete Construction Activities: In-progress/End 3rd Q 2012

Project Number:	512-07-065
Project Title:	Delta Lake NIP
Program Category:	NEIGHBORHOODS
Program Title:	Neighborhood Improvements
Fund/Center:	2010/0047872
Project Mgr:	Kristie Kennedy
Project Mgr Phone:	704-336-6194
Consultant:	KIMLEY-HORN AND ASSOCIATES, INC.

Project Summary:

This project will involve making various infrastructure improvements, such as curb and gutter, sidewalk and storm drainage, within the Delta Lake neighborhood. This neighborhood is located off of Harris Boulvard at Delta Lake Drive.



Project Update: Look Ahead:	Construction will extend through February 2013.
Current Status:	May 2012 - Construction Supervisor is Marvin Allen and Inspector is Andre Powell. PCC was held May 9th. Erosion control and tree protection field meeting was held May 21st. Construction will begin on May 29th. Utility relocation is complete.
Last Month:	April 2012 - Plans and project manuals have been delivered to Construction group. Awaiting PCC to be scheduled.

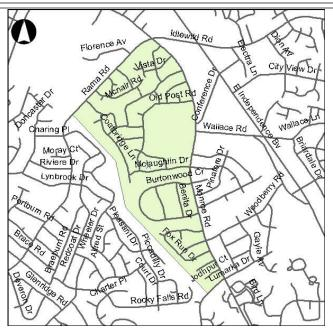
Cost & Schedule Commitments:

Estimated Cost @ Completion: \$2,300,000.00 Planning Activities: Complete Design Activities: Complete Bid Phase Activities: Complete Construction Activities: In-progress/End 2nd Q 2013

Project Number:	512-10-031
Project Title:	East Forest Ph2 NIP
Program Category:	NEIGHBORHOODS
Program Title:	Neighborhood Improvements
Fund/Center:	2010/0047857
Project Mgr:	Kristie Kennedy
Project Mgr Phone:	704-336-6194
Consultant:	ARMSTRONG GLEN, P.C.

Project Summary:

This is a 2008 Neighborhood Bond Project that will provide neighborhood improvements in the areas bounded by Rama Road to the north, Monroe Road to the east, Thermal Road to the south and Railroad to the west. Improvements include features such as sidewalks, curb and gutter, driveway aprons, storm drainage, and landscaping.



Vicinity Map

Project Update: Look Ahead:	RE team will continue with valuation of 6931 Old Post Road and determine if PO can afford to relocate. This process could take 4 to 6 months. Once this is complete, the project team will finalize the design to remove the house and the project will move into real estate acquisition phase.
Current Status:	May 2012 - SWS has determined they will own/maintain the detention pond if neighbors do not want the property. A meeting has been scheduled for May 31st with Mark Barringer to gauge his interest in owning this property. Negotiations continue to relocate the PO where detention pond will be placed. She is currently looking at houses. Change control to update schedule and budget is set for July 2012.
Last Month:	April 2012 - Response to Councilmember Autry is complete. Negotiations are ongoing with PO's at 6931 and 6937 Old Post Road. Consultant is determining if trees can be planted in and around the detention pond. This could make the offer of land to PO at 6937 Old Post more attractive. Change control to update schedule and budget is set for July 2012.

Cost & Schedule Commitments:

Estimated Cost @ Completion: \$0.00 Planning Activities: Complete Design Activities: In-progress/End 2nd Q 2013 Real Estate Activities: TBD Bid Phase Activities: TBD Construction Activities: TBD

May 26, 2012

Project Number:	512-08-069
Project Title:	Eastway / Medford Drainage Improvements
Program Category:	NEIGHBORHOODS
Program Title:	Neighborhood Improvements
Fund/Center:	2701/0035800
Project Mgr:	Keith Carpenter
Project Mgr Phone:	704-336-3650
Consultant:	FINKBEINER, PETTIS & STROUT, INC.

Project Summary:

This project involves drainage improvements in connection with the Central Avenue Streetscape Improvement Project. These improvements to the undersized downstream system are necessary because of upgrades made to the Central Avenue drainage system. The existing system will be brought up current standards from the Central/Medford intersection to a point of discharge across Eastway Drive and north of Central Avenue.



Vicinity Map

Project Update:	
Look Ahead:	Bid Phase is complete. Construction will begin in June with a 70 day duration.
Current Status:	May 25 - Shoring plans were approved by NCDOT with some additional comments that we are now addressing. Some revisions to the Traffic Control Plans were needed to allow for the active shoring required for the project. The revised
	TCP's were approved by NCDOT and forwarded to the contractor. The contractor has given us an estimated cost for the revisions of \$39k. A CO is now being prepared. Construction NTP will be issued in June.
Last Month:	April 27 - Shoring plans were approved by NCDOT. Some revisions to the Traffic Control Plans were needed to allow
	for the active shoring required for the project. The revised TCP's were approved by NCDOT and forwarded to the contractor on April 23rd. PCC was held on March 8th. Construction NTP will be issued in May. March 30 - Shoring plans are being reviewed by NCDOT. PCC was held on March 8th. We are still awaiting approval of the shoring and
	traffic control plans by NCDOT before issuing the NTP. Feb 24 - Shoring plans are being reviewed by NCDOT. A PCC
Cost & Schedule Co	ommitments:
Estimate	d Cost @ Completion: \$800,000.00

stimated Cost @ Completion:	\$800,000.00
Planning Activities:	Complete
Design Activities:	Complete
Real Estate Activities:	Complete
Bid Phase Activities:	Complete
Construction Activities:	In-progress/End 1st Q 2013

Project Number:	512-07-028
Project Title:	Eastway-Sheffield NIP
Program Category:	NEIGHBORHOODS
Program Title:	Neighborhood Improvements
Fund/Center:	0000/0047860
Project Mgr:	Keith Carpenter
Project Mgr Phone:	704-336-3650
Consultant:	KIMLEY-HORN AND ASSOCIATES, INC.

Project Summary:

This is a 2008 Neighborhood Bond Project that will provide improvements in the area bordered by Eastway Drive on the west, Central Avenue on the north, Albemarle Road and Sharon Amity Road on the east, and Independence Boulevard on the south.Improvements may include sidewalk, curb & gutter, driveway aprons, storm drainage, landscaping, lighting, etc.



Vicinity Map

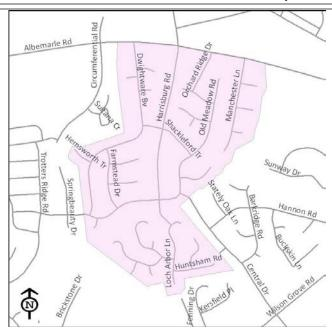
Project Update: Look Ahead:	Acquistions were completed with approval on the Nov 28th City Council agenda. Bid Phase will begin following the end of condemnations. There are 20 parcels whick require slow take condemnations which will extend the start of the bid phase into mid 2012. The current BST for the start of Bid is 2nd Qtr 2012.
Current Status:	May 25 - Slow take condemnations are underway and will be completed in mid to late 2012. There were 20 condemnations on this project. Final plans have been distributed for sign-off, the sign-off meeting is scheduled for June 4th. Bid will follow.
Last Month:	April 27 - No change. Slow take condemnations are underway and will be completed in mid 2012. There were 20 condemnations on this project. March 30 - No change. Slow take condemnations are underway and will be completed in mid 2012. There were 20 condemnations on this project. Feb 24 - No change. Slow take will be completed in mid 2012. There were 20 condemnations on this project. Jan 27 - Condemnations were approved by Council on Nov 28th. The 6 month slow take condemnation process is now underway. Bid will follow as the condemnations conclude in mid
Cost & Schedule Com	mitments:

Estimated Cost @ Completion:	\$3,400,000.00
Planning Activities:	Complete
Design Activities:	Complete
Real Estate Activities:	In-progress/End 3rd Q 2012
Bid Phase Activities:	Start 2nd Q 2012/End 4th Q 2012
Construction Activities:	Start 3rd Q 2013/End 2nd Q 2014

Project Number:	512-08-053
Project Title:	Eastwoods NIP
Program Category:	NEIGHBORHOODS
Program Title:	Neighborhood Improvements
Fund/Center:	2010/0047880
Project Mgr:	Cary Chereshkoff
Project Mgr Phone:	704-336-7040
Consultant:	US INFRASTRUCTURE OF CAROLINA, INC.

Project Summary:

This project will provide various infrastructure improvements (sidewalk, curb & gutter, drainage, etc.) in the neighborhood, which is bordered by Albemarle Road, Wilgrove-Mint Hill Road, Wilson Grove Road, tributaries of McAlpine Creek, and the Mint Hill town limits. Full funding for the project is provided through a 2010 bond referendum.



Vicinity Map

Project Update: Look Ahead:	May 2012: Consultant will summarize all comments and respond to comments on the 90% plans. The next progress meeting is scheduled for June 14, and we will discuss when to have our nect public meeting.
Current Status:	May 2012: Collecting comments from team members on 90% plans. A storm water field meeting is scheduled for May 24. Project Team decided to add side streets off of Manchester to the resurfacing scope of the project. team is investigating ways to get a neighborhood sign installed at Manchester and Alebemarle, as well as a 'no u-turn' sign.
Last Month:	April 2012: Newsletter was mailed updating residents on project status. 90% plans were submitted April 18. A progress meeting is scheduled for May 10, and formal comments are due by May 18. A utility coordination field meeting is scheduled for May 15. March 2012: Newsletter is being drafted to communicate project status to residents. USI will be leading the effort to find a resident to initiate CDOTs petition process to have a stop sign installed at Dwightware and Shackleford. The next plan submittal will be early April 2012. Feb 2012: CDOT implementation investigated the

Estimated Cost @ Completion:	\$2,200,000.00
Planning Activities:	Complete
Design Activities:	In-progress/End 4th Q 2013
Real Estate Activities:	TBD
Bid Phase Activities:	TBD
Construction Activities:	Start 4th Q 2014/End 3rd Q 2015

Project Number: 512-07-034 Project Title: Enderly Park NIP Program Category: NEIGHBORHOODS Program Title: Neighborhood Improvements Fund/Center: 2010/0047862 Project Mgr: Kristie Kennedy Project Mgr Phone: 704-336-6194 Consultant: BARBARA H. MULKEY ENGINEERING, INC.

Project Summary:

This project will involve making various infrastructure improvements, such as curb and gutter, sidewalk and storm drainage, within the Enderly Park neighborhood bounded by Tuckaseegee Road, Camp Greene and Freedom Drive.



Vicinity Map

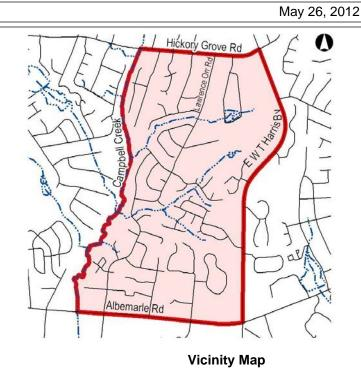
Project Update:	
Look Ahead:	Bid phase will begin in June and extend through September.
Current Status:	May 2012 - 100% project sign-off is complete. Documents and plans will be submitted to Contracts in the beginning of
	June to start the bid phase.
Last Month:	April 2012 - It has been determined the bid phase can begin on time in May. There will only be a few condemnations following the sidewalk slow take process. Contracts will be notified of the delayed availability of these parcels. 100% design plans are being reviewed and sign-off will be completed this month.
Cost & Schedule Co	ommitments:

Estimated Cost @ Completion: \$5,000,000.00 Planning Activities: Complete Design Activities: Complete Real Estate Activities: In-progress/End 4th Q 2012 Bid Phase Activities: TBD Construction Activities: Start 2nd Q 2013/End 1st Q 2015

Project Number:	512-07-029
Project Title:	Farm Pond NIP
Program Category:	NEIGHBORHOODS
Program Title:	Neighborhood Improvements
Fund/Center:	2010/0047861
Project Mgr:	Keith Carpenter
Project Mgr Phone:	704-336-3650
Consultant:	KIMLEY-HORN AND ASSOCIATES, INC.

Project Summary:

This is a 2010 Neighborhood Bond Project that will provide neighborhood improvements in the area bounded by Campbell Creek to the west, WT Harris Blvd. to the east, Hickory Grove Rd. to the north and Albemarle Rd. to the south. Improvements may include features such as sidewalks, curb and gutter, driveway aprons, storm drainage, landscaping, lighting, etc.



Project Update: Look Ahead: Project began acquisition phase in March 2011, the acquisition was completed in Jan 2012 with slow take condemnations running through mid 2012. The Bid phase is scheduled to begin 2nd Quarter 2012. Current Status: May 25 - Slow take condemnations are underway and will be completed in mid to late 2012. There were 5 condemnations on this project. Final plans have been distributed for sign-off, the sign-off meeting is scheduled for June 4th. Bid will follow. Last Month: April 27 - Revisions to the stream restoration plan are complete, easement acquisition is complete. On the NIP portion of the project we are now awaiting finilized slow takes on the condemnations. There were 5 condemnations on this project which require use of the slow take process. Bid Phase is planned to begin in mid 2012. March 30 - Revisions to the stream restoration plan are complete. We have modified the plats accordingly and are in the process of contacting the property owners on the parcels with changes. On the NIP portion of the project we are now awaiting finilized slow

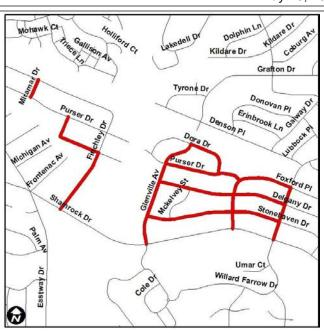
Cost & Schedule Commitments:

Estimated Cost @ Completion:	\$2,700,000.00
Planning Activities:	Complete
Design Activities:	Complete
Real Estate Activities:	In-progress/End 3rd Q 2012
Bid Phase Activities:	Start 2nd Q 2012/End 4th Q 2012
Construction Activities:	Start 2nd Q 2013/End 4th Q 2013

Project Number:512-08-051Project Title:Finchley-Purser/Shamrock Hills NIPProgram Category:NEIGHBORHOODSProgram Title:Neighborhood ImprovementsFund/Center:2010/0047877Project Mgr:Mark GrimshawProject Mgr Phone:704-336-4549Consultant:TURNBULL SIGMON DESIGN, PA

Project Summary:

This project will provide various infrastructure improvements (sidewalk, curb & gutter, drainage, etc.) in the neighborhood, which is bordered by the RR tracks to the north, Tipperary Place to the east, Shamrock Drive to the south, and Eastway Drive to the west. Full funding is provided through a 2010 bond referendum.



Vicinity Map

Project Update:	
Look Ahead:	Over the next 90 days, Phase I RE Acquisition will continue. Phase II Acquisition plats will be created and acquisition will begin.
Current Status:	May 24, 2012 - Phase I Real Estate Acquisition continues. Approx. 131 of 142 parcels have been closed. Approx. 13 parcels have been submitted for condemnation. 90% additional storm drainage design review is complete. Phase II Acquisition plat creation is underway (approx. 63 parcels). Phase II Acquisition Phase is scheduled to begin 2nd Qtr 2012 and is on schedule.
Last Month:	April 27, 2012 - Phase I Real Estate Acquisition continues. Approx. 131 of 142 parcels have been closed. Approx. 13 parcels have been submitted for condemnation. Merrick submitted 90% additional storm drainage design plans for review on April 17th. Once complete, Phase II plats will be created (approx. 16 parcels). Phase II RE Acquisition Phase is scheduled to begin 2nd Qtr 2012 and is on schedule. CCD#4 has been approved and submitted to Process Manager. March 30, 2012 - Phase I Real Estate Acquisition continues. Approx. 117 of 142 parcels have been closed.

Estimated Cost @ Completion: \$2,900,000.00 Planning Activities: Complete Design Activities: In-progress/End 2nd Q 2013 Real Estate Activities: In-progress/End 2nd Q 2013 Bid Phase Activities: TBD Construction Activities: Start 2nd Q 2014/End 1st Q 2015

Project Number:	512-07-066
Project Title:	Grove Park NIP
Program Category:	NEIGHBORHOODS
Program Title:	Neighborhood Improvements
Fund/Center:	2010/0047873
Project Mgr:	Kristie Kennedy
Project Mgr Phone:	704-336-6194
Consultant:	KIMLEY-HORN AND ASSOCIATES, INC.

Project Summary:

This project will involve making various infrastructure improvements, such as curb and gutter, sidewalk and storm drainage, within the Grove Park Neighborhood (formerly referred to as "Linda Lake" neighborhood). This neighborhood is located off of Harris Boulvard near the intersection of Milton Road.



Vicinity Map

Project Update: Look Ahead:	Construction will extend through September 2012.
Current Status:	May 2012 - Consultant at Kimley-Horn and PM met with contractor, United Construction, on May 1st to discuss a grade issue along Linda Lake Drive. Grades were fixed in the field. Construction is 20% complete.
Last Month:	April 2012 - PCC was held April 16th. United Construction began work on April 20th.

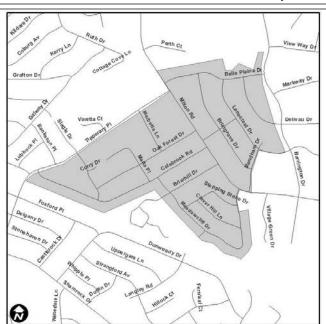
Cost & Schedule Commitments:

Estimated Cost @ Completion: \$1,650,000.00 Planning Activities: Complete Design Activities: Complete Bid Phase Activities: Complete Construction Activities: In-progress/End 4th Q 2012

Project Number:	512-08-054	
Project Title:	Hope Valley / Oak Forest NIP	
Program Category:	NEIGHBORHOODS	
Program Title:	Neighborhood Improvements	
Fund/Center:	2010/0047881	
Project Mgr:	Cary Chereshkoff	
Project Mgr Phone:	704-336-7040	
Consultant:	ATKINS (formerly named PBS&J)	

Project Summary:

This project will provide varions infrastructure improvements (sidewalk, curb & gutter, drainage, etc.) in the neighborhood located on both sides of Milton Road and bounded by Tipperary Place on the west, the railroad lines on the south, the rear property lines of Belle Plaine Drive on the north, and Meadowcliff and Barrington Drives on the east. Full funding for the project is tentatively planned to be provided through a 2010 bond referendum.



Vicinity Map

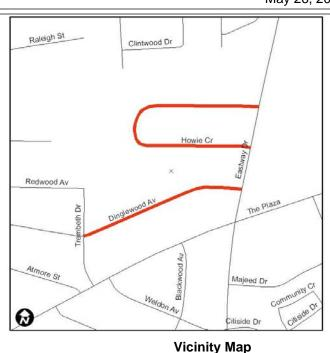
Project Update:	
Look Ahead:	May 2012: Continue plat creation.
Current Status:	May 2012: Survey request for plat creation was submitted to Survey. Plats with TCE's only have been completed in
	house, and Real Estate has reviewed them. Remaining plats will be completed 3rd quarter 2012.
Last Month:	April 2012: 99% plans were submitted March 23. Survey request for plat creation was submitted to Survey. March 2012: 99% plans were submitted March 23. Survey request for plat creation will be submitted when Real Estate Data sheet is received from Atkins. The plats with only TCEs will be done in house. Feb 2012: 99% plans to be submitted
	February 2012. Jan 2012: Consultant submitted 90% design submittal on December 19. The project team had a review meeting on January 23. Some team members had not completed their review, and will do so by January 27. The

Estimated Cost @ Completion:	\$4,000,000.00
Planning Activities:	Complete
Design Activities:	In-progress/End 1st Q 2014
Real Estate Activities:	TBD
Bid Phase Activities:	TBD
Construction Activities:	Start 4th Q 2014/End 4th Q 2015

Project Number:	512-08-061
Project Title:	Howie Acres NIP, Phase 2
Program Category:	NEIGHBORHOODS
Program Title:	Neighborhood Improvements
Fund/Center:	2010/0047842
Project Mgr:	Keith Carpenter
Project Mgr Phone:	704-336-3650
Consultant:	ARCADIS G & M, INC.

Project Summary:

The second phase of the Howie Acres NIP will involve infrastructure work on Dinglewood Avenue and a portion of Howie Circle.



 Project Update:
 Look Ahead:
 Acquisition was concluded on March 26, 2012. The Bid Phase will begin in mid to late 2012 as the condemnation process concludes for the 4 parcels which were condemned.

 Current Status:
 May 25 - Acquisition was completed on March 26th. There are 2 condemnations total and one Meck. County parcel to be completed. Bid and Constructin will begin later in 2012 as the parcels near settlement.

 Last Month:
 April 27 - Acquisition was completed on March 26th. There are 2 condemnations total and one Meck. County parcel to be completed. Bid and Constructin will begin later in 2012 as the parcels near settlement.

 Last Month:
 April 27 - Acquisition was completed on March 26th. There are 2 condemnations total and one Meck. County parcel to be completed. Bid and Constructin will begin later in 2012 as the parcels near settlement. March 30 - Acquisition was completed on March 26th. There are 4 condemnations total -three were approved on March 26th, the remainding 1 will be on Council Agenda in April. Bid and Constructin will begin later in 2012 as the condemnations near settlement. Feb 24 - No change, acquisition is scheduled for completion on March 26th. So far we have 30 of 36 parcels signed with 3

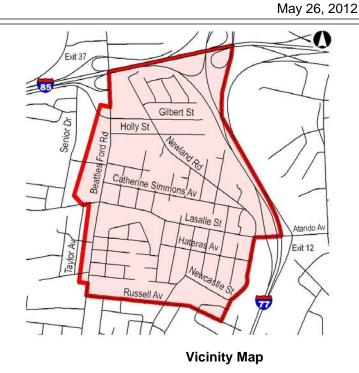
 Cost & Schedule Commitments:

Estimated Cost @ Completion: \$1,500,000.00 Planning Activities: Design Activities: Complete Real Estate Activities: In-progress/End 4th Q 2012 Bid Phase Activities: Start 3rd Q 2012/End 4th Q 2012 Construction Activities: Start 3rd Q 2013/End 4th Q 2013

Project Number:	512-07-039
Project Title:	Lincoln/W Hts 1 NIP
Program Category:	NEIGHBORHOODS
Program Title:	Neighborhood Improvements
Fund/Center:	0000/0047858
Project Mgr:	Lamar Davis
Project Mgr Phone:	704-336-6006
Consultant:	GANNETT FLEMING / INC.

Project Summary:

Lincoln Heights is located between Russell Avenue, Beatties Ford Road, Interstate 77 and 85. Wilson Heights is located between Interstate 85, Beatties Ford Road and Friendship Village Place. The project is proposing, but not limited to making improvements such as the installation of curb and gutter, sidewalk , planting strips and drainage improvements.



Project Update: Look Ahead:	The NIP project is in the warranty phase. Landscaping project will begin fall of 2012.Street resurfacing will be handled through Street Maintenance Contract B which will begin in May 2012.
Current Status:	(May 15,,2012) NIP is in the warranty phase. The Landscaping Project is in the design phase.
Last Month:	(April 20,2012) NIP is in the warranty phase. The Landscaping Project is in the design phase.

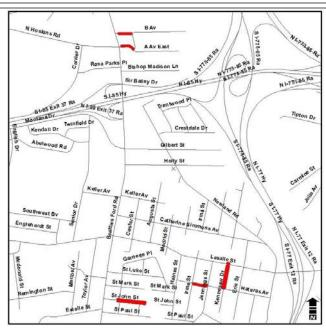
Cost & Schedule Commitments:

Estimated Cost @ Completion: \$5,300,000.00 Planning Activities: Complete Design Activities: Complete Real Estate Activities: Complete Bid Phase Activities: Complete Construction Activities: Completed

Project Number:	512-12-021
Project Title:	Lincoln/W Hts 2 NIP
Program Category:	NEIGHBORHOODS
Program Title:	Neighborhood Improvements
Fund/Center:	2010/0047887
Project Mgr:	Lamar Davis
Project Mgr Phone:	704-336-6006
Consultant:	GANNETT FLEMING , INC.

Project Summary:

This is Lincoln Wilson Heights NIP Phase 2.Improvements such as sidewalk installation, curb and gutter and drainage improvements will be made to Kennesaw Drive and St. John Street in Lincoln Heights and A and B Avenues in Wilson Heights. The NIP project is located between Russell Ave., Beatties Ford Road, I-77 and Friendship Place.



Vicinity Map

Project Update: Look Ahead:	The Bid Phase will be complete and construction will begin 3th Qtr 2012.
Current Status:	(May 15, 2012) The Lincoln Wilson Heights NIP Phase 2 project is in the bid phase. Proposed improvements will take palce on Kennesaw Drive and a section of Hateras Avenue between Irma Street and Jennings Street within the Lincoln Heights neighborhood and A and B Avenues within the Wilson Heights neighborhood. Blyhte Development had the lowest Bid and the Construction contract will be awarded by Council on May 29, 2012.
Last Month:	(April 20, 2012) The Lincoln Wilson Heights NIP Phase 2 project is in the bid phase. Proposed improvements will take palce on Kennesaw Drive and a section of Hateras Avenue between Irma Street and Jennings Street within the Lincoln Heights neighborhood and A and B Avenues within the Wilson Heights neighborhood.
Cost & Schedule Co	ommitments:

Estimated Cost @ Completion:	\$1,000,000.00
Planning Activities:	
Design Activities:	Complete
Real Estate Activities:	Complete
Bid Phase Activities:	In-progress/End 3rd Q 2012
Construction Activities:	Start 3rd Q 2012/End 1st Q 2013

Project Number:	512-07-038
Project Title:	McCrorey Heights NIP
Program Category:	NEIGHBORHOODS
Program Title:	Neighborhood Improvements
Fund/Center:	0000/0047859
Project Mgr:	Lamar Davis
Project Mgr Phone:	704-336-6006
Consultant:	GANNETT FLEMING , INC.

Project Summary:

McCrorey Heights is located between Oaklawn Avenue, Beatties Ford Road and Brookshire Freeway. Project improvements may include curb and gutter, sidewalks, planting strips and storm drainage improvements, and other work as identified through the public involvment process,



Vicinity Map

Project Update: Look Ahead:	The warranty phase will be in progress. Street resurfacing will be handled through Street Maintenance Contract B which will begin in May 2012. Landscaping plans are in the design phase.
Current Status:	(May 15, 2012) Construction is complete. The contractor is working on punch list items.
Last Month:	(April 20, 2012) Construction is complete. The final walk through took place on Wednesday April 18, 2012.

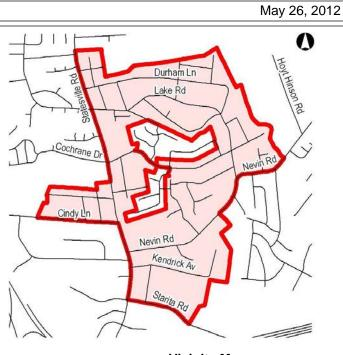
Cost & Schedule Commitments:

Estimated Cost @ Completion: \$2,200,000.00 Planning Activities: Complete Design Activities: Complete Bid Phase Activities: Complete Construction Activities: In-progress/End 3rd Q 2012

D	
Project Number: 512-07-036	
Project Title: Nevin NIP	
Program Category: NEIGHBORHOODS	
Program Title: Neighborhood Improvements	
Fund/Center: 2010/0047865	
Project Mgr: Keith Carpenter	
Project Mgr Phone: 704-336-3650	
Consultant: STV / RALPH WHITEHEAD ASSOCIAT	ES, INC.

Project Summary:

This project will include making various infrastructure improvements, such as curb and gutter, sidewalk and storm drainage, within the Nevin neighborhood bounded by Statesville Road, Starita Road, and Durham Lane.



Vicinity Map

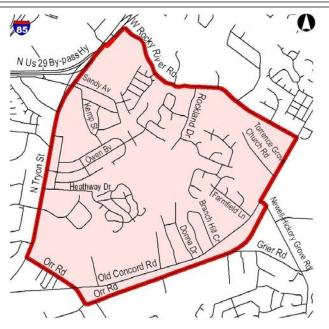
Project Update:	
Look Ahead:	The 6 month condemnation process is underway. Currently we expect the end of condemnation/beginning of Bid in 2nd Qtr 2012.
Current Status:	May 25 - Slow take condemnations are underway and will be completed in mid to late 2012. There were 8 condemnations on this project. Final plans have been distributed for sign-off, the sign-off meeting will be scheduled for early June. Bid will follow.
Last Month:	April 27 - Acquisitions were completed on Nov 28th. We are now in the slow take condemnation process with 8 parcels. The Bid Phase is scheduled to begin in mid 2012 as the condemnations are processed. March 30 - Acquisitions were completed on Nov 28th. We are now in the slow take condemnation process with 8 parcels. The Bid Phase is scheduled to begin in mid 2012 as the condemnations are processed. Feb 24 - Acquisitions were completed on Nov 28th. We are now in the slow take condemnation process with 8 parcels. Plans will be distributed for sign-off in

Estimated Cost @ Completion:	\$2,500,000.00
Planning Activities:	Complete
Design Activities:	Complete
Real Estate Activities:	In-progress/End 3rd Q 2012
Bid Phase Activities:	Start 2nd Q 2012/End 1st Q 2013
Construction Activities:	Start 2nd Q 2013/End 1st Q 2014

Project Number:	512-07-026
Project Title:	Newell-South NIP
Program Category:	NEIGHBORHOODS
Program Title:	Neighborhood Improvements
Fund/Center:	2010/0047864
Project Mgr:	Cary Chereshkoff
Project Mgr Phone:	704-336-7040
Consultant:	ATKINS (formerly named PBS&J)

Project Summary:

The Newell-South Neighborhood is bounded between North Tryon Street, Orr Road, Old Concord Road and West Rocky River Road. Sidewalk is proposed on Owen, Kemp, Gray, Creekstone, Blue Rock, and Rockland. Proposed Phase 2 of the Toby Creek Greenway will extend through the neighborhood at Rocky River Road and Rockland Drive. An overland connector is proposed along Rockland. The proposed sidewalks within the neighborhood will provide safe pedestrain connection to the Greenway as well as the BLE corridor and the proposed Tom Hunter Station.



Vicinity Map

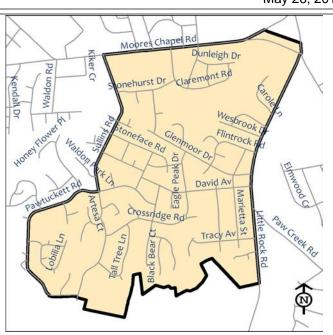
	Project Update: Look Ahead:	May 2012 - Continue Real Estate Acquisition.
Schedule change and Project Budget Change. Real Estate Acquisition request was submitted. Real Estate kick off meeting is scheduled for March 29. Newsletter draft has been submitted to Communications Team. Website has been updated. Feb 2012 - Survey request was submitted for plat revisions. 27 plats need to be revised before we can beg	Current Status:	May 2012 - Real Estate Acquisition continues; Plat revisions are being completed per Agent's requests.
updated. Feb 2012 - Survey request was submitted for plat revisions. 27 plats need to be revised before we can beg	Last Month:	Schedule change and Project Budget Change. Real Estate Acquisition request was submitted. Real Estate kick off
Cost & Schedule Commitments:	0	

stimated Cost @ Completion:	\$3,050,000.00
Planning Activities:	Complete
Design Activities:	In-progress/End 1st Q 2013
Real Estate Activities:	In-progress/End 1st Q 2013
Bid Phase Activities:	TBD
Construction Activities:	Start 2nd Q 2014/End 2nd Q 2015

Project Number:	512-08-052
Project Title:	Pawtucket NIP, Phase 1
Program Category:	NEIGHBORHOODS
Program Title:	Neighborhood Improvements
Fund/Center:	2010/0047879
Project Mgr:	Kristie Kennedy
Project Mgr Phone:	704-336-6194
Consultant:	ARMSTRONG GLEN, P.C.

Project Summary:

This project will provide various infrastructure improvements (sidewalk, curb & gutter, drainage, etc.) in the neighborhood, which is bordered by Moore's Chapel Road to the north, Little Rock Road to the east, RL Smith District Park to the south, and Pawtuckett Road to the west.



Vicinity Map

Project Update: Look Ahead:	Bid phase will continue through August 2012.
Current Status:	May 2012 - Utility field meeting was held May 1st. A couple plan sheets were revised due to utility comments. Bid opening is scheduled for July 17th. Mike Carsno has been assigned as Construction Supervisor and John Trogdon as Construction Inspector.
Last Month:	April 2012 - PM and Consultant have answered questions from Contracts. Awaiting bid schedule from Contracts. Utility relocation will begin in May. Utility field meeting scheduled for May 1st.

Cost & Schedule Commitments:

Estimated Cost @ Completion:	\$3,400,000.00
Planning Activities:	Complete
Design Activities:	Complete
Real Estate Activities:	Complete
Bid Phase Activities:	In-progress/End 4th Q 2012
Construction Activities:	Start 1st Q 2013/End 4th Q 2013

Project Number:	512-08-048
Project Title:	Ponderosa NIP
Program Category:	NEIGHBORHOODS
Program Title:	Neighborhood Improvements
Fund/Center:	2010/0047874
Project Mgr:	Mark Grimshaw
Project Mgr Phone:	704-336-4549
Consultant:	US INFRASTRUCTURE OF CAROLINA, INC.

Project Summary:

This project will provide various infrastructure improvements (sidewalk, curb & gutter, drainage, etc.) in the neighborhood, which is bordered by West Boulevard, a Norfolk-Southern RR line, Seymour Drive, and the rear property lines of parcels on the east side of Kenhill Drive. Full funding is provided through a 2008 bond referendum.



Vicinity Map

Project Update:	
Look Ahead:	During the next 90 days, Phase I & II RE Acquisition will continue. Coordination with Norfolk Southern RR company will continue.
Current Status:	May 24, 2012 - Phase I & II Real Estate Acquisition continues. Phase I - approx. 44 of 58 parcels have been closed and 14 condemnations have been submitted. Phase II consists of two parcels owned by Mecklenburg County. Negotiations are ongoing. USI has completed 70% additional storm water design. Awaiting comments from Norfolk Southern RR (approx. 50% complete) before next review submittal by USI.
Last Month:	April 27, 2012 - Phase I & II Real Estate Acquisition continues. Phase I - approx. 44 of 58 parcels have been closed and 14 condemnations have been submitted. Phase II consists of two parcels owned by Mecklenburg County. Negotiations are ongoing. USI has completed 70% additional storm water design. Awaiting comments from Norfolk Southern RR (approx. 50% complete) before next review submittal by USI. CCD#4 has been approved and submitted to Process Manager. March 30, 2012 - Phase I RE Acquisition continues. Approx. 43 of 58 parcels have been closed.

Cost & Schedule Commitments:

Estimated Cost @ Completion:	\$2,300,000.00
Planning Activities:	Complete
Design Activities:	In-progress/End 1st Q 2013
Real Estate Activities:	In-progress/End 1st Q 2013
Bid Phase Activities:	TBD
Construction Activities:	TBD

Project Number:	512-07-035
Project Title:	Revolution Park NIP
Program Category:	NEIGHBORHOODS
Program Title:	Neighborhood Improvements
Fund/Center:	2010/0047863
Project Mgr:	Lamar Davis
Project Mgr Phone:	704-336-6006
Consultant:	BARBARA H. MULKEY ENGINEERING, INC.

Project Summary:

This project will involve making various Infrastructure improvements, such as curb and gutter, sidewalk and storm drainage, within the Revolution Park neighborhood bounded by West Boulevard, Beech Nut Road and Barringer Drive.



Project Update:	
Look Ahead:	Contractor will be working on pre punch list items.Street resurfacing will be handled through Street Maintenance Contract B which will begin in May 2012.Landscaping is in the design phase.
Current Status:	(May 15, 2012) Construction is 90% complete. Storm water improvements along Mayflower from Norma Street to Philips Avenue are complete.All concrete work is complete with the exception of some driveways, sections of sidewalk and curb along Philips Avenue between Mayflower Road and Remount Road. Asphalt patch work throughout the project will be implemented and curb radius installation along Barringer Drive at Mayflower and Philips will be installed.
Last Month:	(April 20, 2012) Construction is 80% complete. Storm water improvements along Mayflower from Norma Street to Philips Avenue is in progress.

Cost & Schedule Commitments:

Estimated Cost @ Completion: \$4,750,000.00 Planning Activities: Complete Design Activities: Complete Bid Phase Activities: Complete Construction Activities: In-progress/End 3rd Q 2012

Project Number:	512-08-050
Project Title:	Shamrock Gardens NIP
Program Category:	NEIGHBORHOODS
Program Title:	Neighborhood Improvements
Fund/Center:	2010/0047876
Project Mgr:	Mark Grimshaw
Project Mgr Phone:	704-336-4549
Consultant:	URS Corporation - North Carolina

Project Summary:

This project will provide various infrastructure improvements (sidewalk, curb & gutter, drainage, etc.) in the neighborhood, which is bordered by Shamrock Drive to the north, Eastway Drive to the east, Country Club Drive to the south, and Anne Street to the west. Full funding is provided through a 2010 bond referendum.



Vicinity Map

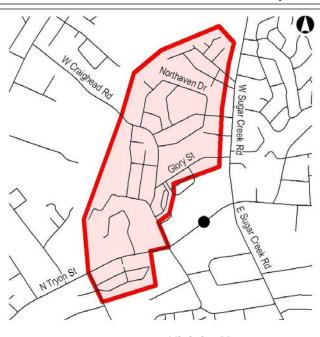
Project Update: Look Ahead:	During the next 90 days, Real Estate Acquisition will continue.
Current Status:	May 24, 2012 - RE Acquisition began March 30, 2012 and is in progress.
Current Status.	May 24, 2012 - NE Acquisition began March 30, 2012 and is in progress.
Last Month:	April 27, 2012 - RE Acquisition began March 30, 2012. CCD#4 has been approved and submitted to Process Manager. March 30, 2012 - Plat creation is complete. Project Team has completed resolving storm drainage design issues. RE Acquisition scheduled to begin 1st Quarter 2012. All acquisition materials will be submitted to Real Estate Division today.

Estimated Cost @ Completion: \$3,200,000.00 Planning Activities: Complete Design Activities: In-progress/End 1st Q 2013 Real Estate Activities: In-progress/End 2nd Q 2013 Bid Phase Activities: TBD Construction Activities: Start 4th Q 2013/End 3rd Q 2014

Project Number:512-07-037Project Title:Sugaw Creek/Ritch NIPProgram Category:NEIGHBORHOODSProgram Title:Neighborhood ImprovementsFund/Center:2010/0047866Project Mgr:Keith CarpenterProject Mgr Phone:704-336-3650Consultant:STV / RALPH WHITEHEAD ASSOCIATES, INC.

Project Summary:

This project will involve making various infrastructure improvements, such as curb and gutter, sidewalk, and storm drainage, within the Sugaw Creek (Ritch Avenue) neighborhood bounded by Sugar Creek Road on the west and North Tryon Street to the north.



Vicinity Map

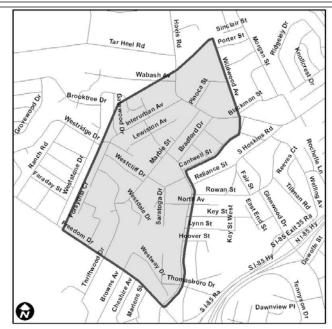
Project Update:	
Look Ahead:	Bids were taken on March 22nd, City Council awarded the construction contract on April 23rd. Utility relocations are underway. Construction will begin in early June.
Current Status:	May 25 - The construction contract was awarded by Council on April 23rd. United Construction will be the contractor. Tree removal for the utility relocations is complete, relocations are underway. NTP is expected in early June.
Last Month:	April 27 - The construction contract was awarded by Council on April 23rd. United Construction will be the contractore. Of the 3 condemnations for this project 2 are still pending and should be settled in May. Tree removal for the utility relocations is complete, relocations are underway. NTP is expected in early June. March 30 - The construction contract to be on the Council docket for award on April 23rd. Bids were taken on March 22nd with United Construction the low bidder. Of the 3 condemnations for this project 2 are still pending. Tree removal for the utility relocations are

stimated Cost @ Completion:	\$3,300,000.00
Planning Activities:	Complete
Design Activities:	Complete
Real Estate Activities:	In-progress/End 2nd Q 2012
Bid Phase Activities:	In-progress/End 2nd Q 2012
Construction Activities:	Start 1st Q 2013/End 3rd Q 2013

Project Number:	512-08-057
Project Title:	Thomasboro-Hoskins Ph4-Bradford
Program Category:	NEIGHBORHOODS
Program Title:	Neighborhood Improvements
Fund/Center:	2010/0047834
Project Mgr:	Kristie Kennedy
Project Mgr Phone:	704-336-6194
Consultant:	HDR ENGINEERING, INC. OF THE CAROLINAS

Project Summary:

This project is the fourth and final phase of the Thomasboro/Hoskins NIP. Funding for the project was approved via the 2006 bond referendum. The project is bordered by Wildwood Ave. to the north, Forsythia Circle and Interurban Ave to the west, Bradford Dr and Cantwell St to the east and Freedom Drive to the south. The project will examine the needs of the area and propose infrastructure, such as, curb & gutter, sidewalk, and storm drainage. The project is coupled with several Storm Water Services projects.



Vicinity Map

Project Update: Look Ahead:	The bid phase will continue through August.
Current Status:	May 2012 - Bid opening will occur May 24th then Contracts will prepare the contract for Council approval on June 25th. Utility relocation began in May.
Last Month:	April 2012 - Bid documents have been finalized. Project still on track to meet May 24th bid opening.

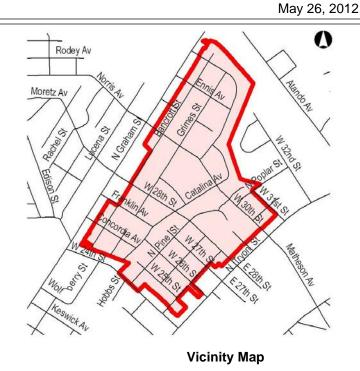
Cost & Schedule Commitments:

Estimated Cost @ Completion: \$5,450,000.00 Planning Activities: Complete Design Activities: Complete Real Estate Activities: Complete Bid Phase Activities: In-progress/End 3rd Q 2012 Construction Activities: Start 1st Q 2013/End 4th Q 2014

Project Number:	512-07-031
Project Title:	Tryon Hills NIP
Program Category:	NEIGHBORHOODS
Program Title:	Neighborhood Improvements
Fund/Center:	0000/0047868
Project Mgr:	Lamar Davis
Project Mgr Phone:	704-336-6006
Consultant:	US INFRASTRUCTURE OF CAROLINA, INC.

Project Summary:

Tryon Hills NIP is bounded by N Tryon St, N Graham St, W 24th Street, W and 31st Street. Proposed improvements may include (a) roadway and pedestrian improvements, such as curb and gutter, pedestrian refuge islands, bulb outs, signalized crossing improvement, construction of planted medians, new marked pedestrian crossings, pedestrian signals, and roadway accommodations for bicycles; (b) new curb alignment to accommodate vehicles, transit, cycles and pedestrians; (c) storm drainage improvements; and (d) water and sewer line replacements.



 Project Update:
 Look Ahead:
 Slow take process continues.Once slow take is complete, the Bid phase is scheduled to begin June 2012.All parcels with the exception of 2 will be acessible for construction in July 2012.

 Current Status:
 (May 15, 2012) 16 parcels out of 145 parcels are going through the slow take process.

 Last Month:
 (April 20, 2012) 16 parcels out of 145 parcels are going through the slow take process.

Cost & Schedule Commitments:

Estimated Cost @ Completion:	\$4,000,000.00
Planning Activities:	Complete
Design Activities:	Complete
Real Estate Activities:	In-progress/End 3rd Q 2012
Bid Phase Activities:	Start 3rd Q 2012/End 4th Q 2012
Construction Activities:	Start 4th Q 2012/End 3rd Q 2013

Project Number:	512-10-012
Project Title:	Blue Heron Drive Sidewalk Improvements
Program Category:	NEIGHBORHOODS
Program Title:	Sidewalk - Non-Thoroughfare
Fund/Center:	2010/0331072
Project Mgr:	Sam Barber
Project Mgr Phone:	704-336-4721
Consultant:	US INFRASTRUCTURE OF CAROLINA, INC.

Project Summary:

This project will provide an eight-foot wide planting strip and a five-foot wide sidewalk along Blue Heron Drive from Pineville-Matthews Drive to Castlekeep Drive.



Vicinity Map

Project Update:	
Look Ahead:	Complete Acquisition then start bid phase.
Current Status:	May' 2012: Acquisition is underway. 14 of 28 parcels have been acquired.
Last Month:	April' 2012: Real Estate kick-off meeting scheduled for 4/26/2012. March' 2012: Plats are currently being reviewed by Real Estate. February, 2012: Plat Preparation Continues September' 2011: Plat preparation is underway. January' 2012: Plat preparation is underway. Change contrrol is currently being prepared to reflect change in schedule. August' 2011: 90% design plans were submitted on 7/26/11. Review comments are due oby 8/22/11. Plan review meeting scheduled for 8/31/11. June' 2011: 70% plan review comments have been received and are being implemented onto
Cost & Schedule Con	
	innunents.

stimated Cost @ Completion:	\$550,000.00
Planning Activities:	Complete
Design Activities:	In-progress/End 1st Q 2013
Real Estate Activities:	In-progress/End 1st Q 2013
Bid Phase Activities:	TBD
Construction Activities:	Start 4th Q 2014/End 4th Q 2014

Project Number:	512-09-001
Project Title:	Boyce Road Sidewalk (Sardis to Terrace)
Program Category:	NEIGHBORHOODS
Program Title:	Sidewalk - Non-Thoroughfare
Fund/Center:	2010/0331047
Project Mgr:	Jorge Salazar
Project Mgr Phone:	704-432-5213
Consultant:	KIMLEY-HORN AND ASSOCIATES, INC.

Project Summary:

This .45 mile long project will involve installing sidewalk on Boyce Road from Sardis Road to Terrace Drive. Project is a Tier 3 Sidewalk project



Vicinity Map

Project Update: Look Ahead:	Landscape.
Current Status:	(May 2012) Warranty Phase.
Last Month:	(April 2012) Construction Phase. Project is citizen/client ready. A final walk was conducted on 4/5/12. Contractor is currently addressing the punch list items.

Cost & Schedule Commitments:

Estimated Cost @ Completion:	\$650,000.00
Planning Activities:	Complete
Design Activities:	Complete
Real Estate Activities:	Complete
Bid Phase Activities:	Complete
Construction Activities:	Completed

Project Number:512-08-047Project Title:Cottonwood / Joe SidewalkProgram Category:NEIGHBORHOODSProgram Title:Sidewalk - Non-ThoroughfareFund/Center:2010/0331038Project Mgr:Mark GrimshawProject Mgr Phone:704-336-4549Consultant:STV / RALPH WHITEHEAD ASSOCIATES, INC.

Project Summary:

This project will provide sidewalk, curb and gutter, and storm drainage infrastructure for the south side of Cottonwood Street from Joe Street to Ella Street and on the west side of Joe Street from Cottonwood Street to Harvey Street. The project will provide sidewalk on I-85 Service Road (Reagan Drive) from N Graham to second driveway at gas station.



Vicinity Map

Project Update: Look Ahead:	Over the next 90 days, a Pre-Construction Meeting will take place and construction will begin and end. A final walk through after construction will be scheduled and the construction warranty will begin.
Current Status:	May 24, 2012 - Construction contract was approved by City Council on April 23rd. Pre-Construction Meeting scheduled for May 29, 2012. Project scheduled to begin construction by June 1, 2012 and is a 60-day contract.
Last Month:	April 27, 2012 - Construction contract was approved by City Council on April 23rd. A "construction" update mailer was sent April 20, 2012. Project scheduled to begin construction by June 1, 2012 and is on schedule. March 30, 2012 - Construction bids were opened on Tuesday, March 27, 2012. Low bidder was Carolina Cajun Concrete with a low bid of \$346,548.40 (Construction Estimate = \$403,000). Project scheduled to begin June 1, 2012 and is on schedule.

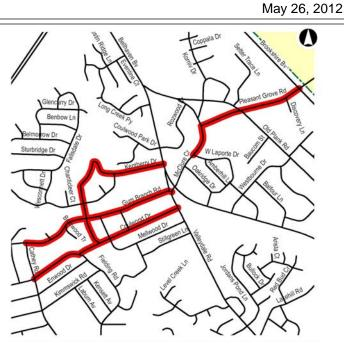
Cost & Schedule Commitments:

Estimated Cost @ Completion:	\$700,000.00
Planning Activities:	Complete
Design Activities:	Complete
Real Estate Activities:	Complete
Bid Phase Activities:	Complete
Construction Activities:	Start 3rd Q 2012/End 3rd Q 2012

Project Number:	512-07-050
Project Title:	Coulwood/Gum Branch/Kentberry Sidewalk
Program Category:	NEIGHBORHOODS
Program Title:	Sidewalk - Non-Thoroughfare
Fund/Center:	2010/0331009
Project Mgr:	Geen Khoo
Project Mgr Phone:	704-336-4492
Consultant:	KIMLEY-HORN AND ASSOCIATES, INC.

Project Summary:

The project includes sidewalk improvements at the following locations near Paw Creek Elementary School and Coulwood Middle School: Pleasant Grove Rd. from McClure Cr to Plank Road (0.20 miles); McClure Circle from Pleasant Grove to Bellhaven Blvd (0.35 miles); Coulwood Dr. from Valleydale Rd to Cathey Rd (0.78 miles); Gum Branch Rd from Valleydale Rd to Cathey Rd (0.78 miles); Kentberry Dr. from Bellhaven Blvd to Coulwood Dr. (0.88 miles).



Vicinity Map

Project Update: Look Ahead:	Complete construction.
Current Status:	May 2012: On-going construction (35%) and field stakings (for utility relocation and construction).
Last Month:	April 2012: On-going construction and field stakings (for utility relocation and construction).

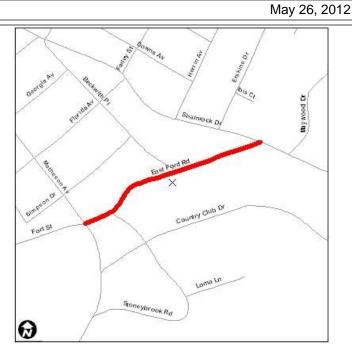
Cost & Schedule Commitments:

Estimated Cost @ Completion: \$3,500,000.00 Planning Activities: Complete Design Activities: Complete Real Estate Activities: Complete Bid Phase Activities: Complete Construction Activities: In-progress/End 1st Q 2013

Project Number:	512-08-084
Project Title:	East Ford Rd. Sidewalk
Program Category:	NEIGHBORHOODS
Program Title:	Sidewalk - Non-Thoroughfare
Fund/Center:	2010/0331044
Project Mgr:	Geen Khoo
Project Mgr Phone:	704-336-4492
Consultant:	DYER, RIDDLE, MILLS AND PRECOURT, INC. (DRMP)

Project Summary:

This project will provide a five-foot wide sidewalk with an eight-foot wide planting strip on one side of Ford Road East between Matheson Avenue and Shamrock Drive.



Vicinity Map

Project Update: Look Ahead:	Finish construction.
Current Status:	May 2012: On-going construction (95% complete).
Last Month:	April 2012: On-going construction. Utility relocation to coincide with construction schedule due to some tree/shrubs clearing needed for a pole relocation.

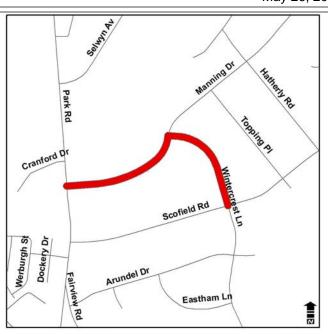
Cost & Schedule Commitments:

Estimated Cost @ Completion: \$650,000.00 Planning Activities: Complete Design Activities: Complete Bid Phase Activities: Complete Construction Activities: In-progress/End 3rd Q 2012

Project Number:	512-12-041
Froject Number.	512-12-041
Project Title:	Manning-Wintercrest Sidewalk
Program Category:	NEIGHBORHOODS
Program Title:	Sidewalk - Non-Thoroughfare
Fund/Center:	2010/0331088
Project Mgr:	Jorge Salazar
Project Mgr Phone:	704-432-5213
Consultant:	Consultant Not Required

Project Summary:

This project will install sidewalk along the north side of Manning Drive from Park Road to Wintercrest Lane and along the west side of Wintercrest Lane from Manning Drive to Scofield Drive to improve pedestrian mobility, access, and connectivity. The project will include a 5' concrete sidewalk and 4' planting strip, wheelchair ramps and driveway replacement.



Vicinity Map

Project Update: Look Ahead:	Begin Design.
Current Status:	(May 2012) Planning Phase. A kick off meeting was conducted May 2. The survey for the project is now complete and was submitted to the design team May 22.
Last Month:	(April 2012) Initiation Phase. The initiation document was reviewed and approved by the lead team on April 17. Survey was requested on April 20.

Cost & Schedule Commitments:

Estimated Cost @ Completion:	\$0.00
Planning Activities:	In-progress/End 2nd Q 2012
Design Activities:	Start 3rd Q 2012/End 1st Q 2014
Real Estate Activities:	TBD
Bid Phase Activities:	TBD
Construction Activities:	TBD

Project Number:	512-08-073
Project Title:	Markland/ Wedgefield Sidewalk
Program Category:	NEIGHBORHOODS
Program Title:	Sidewalk - Non-Thoroughfare
Fund/Center:	2010/0331040
Project Mgr:	Sam Barber
Project Mgr Phone:	704-336-4721
Consultant:	US INFRASTRUCTURE OF CAROLINA, INC.

Project Summary:

This project will provide a six-foot wide sidewalk and an eight-foot wide planting strip on one side Markland between its two intersections with Kenhill Drive, and on Wedgefield Drive from Markland Drive to Kenhuill Drive.



Vicinity Map

Project Update:	
Look Ahead:	Complete acquisition.
Current Status:	May' 2012: Last parcel for condemnation is scheduled for council approval on 5/29/2012.
Last Month:	April' 2012: Acquisition is winding down. Only parcels identified for condemnations are left to resolve. Most of these
Last month.	parcels were on the 4/23/2012 council agenda for approval. 4 remain.continues . Approximately 50 out of 63 parcels have been acquired. March' 2012: Acquisition . It appears we will have approximately 10 condemnations on this project. February' 2012: Acquisition continues: Approximately 40 of 63 parcels have been acquired. It appears that we
	will have approximately 12 condemnations on this project. January' 2012: Acquisition continues and is approximately
Cost & Schedule C	ommitments:
Estimated Cost @ Completion: \$1,500,000.00	

Estimated Cost @ Completion:	\$1,500,000.00
Planning Activities:	Complete
Design Activities:	In-progress/End 4th Q 2012
Real Estate Activities:	In-progress/End 2nd Q 2013
Bid Phase Activities:	TBD
Construction Activities:	Start 3rd Q 2013/End 2nd Q 2014

Project Number:	512-09-036
Project Title:	McDonald Avenue Sidewalk
Program Category:	NEIGHBORHOODS
Program Title:	Sidewalk - Non-Thoroughfare
Fund/Center:	2010/0331061
Project Mgr:	Jorge Salazar
Project Mgr Phone:	704-432-5213
Consultant:	In-House Design Project

Project Summary:

This 0.5 mile project will provide sidewalk on McDonald Avenue from Ideal Way to Euclid Avenue. This is in the tier 3 category.



Vicinity Map

Project Update: Look Ahead:	Construction completion on September 10.
Current Status:	(May 2012) Construction Phase. Construction has begun. Utility relocation and slow take (3 parcels) continues. Utility relocation is expected to end in May.
Last Month:	(April 2012) Construction Phase. A PCC meeting was conducted April 27. Construction will begin May 14. Utility relocation and slow take (3 parcels) continues. Utility relocation is expected to end in May.

Cost & Schedule Commitments:

Estimated Cost @ Completion: \$1,750,000.00 Planning Activities: Complete Design Activities: Complete Real Estate Activities: In-progress/End 4th Q 2012 Bid Phase Activities: Complete Construction Activities: In-progress/End 1st Q 2013

Project Number:512-07-046Project Title:Milhaven Lane SidewalkProgram Category:NEIGHBORHOODSProgram Title:Sidewalk - Non-ThoroughfareFund/Center:2010/0331012Project Mgr:Sam BarberProject Mgr Phone:704-336-4721Consultant:BARBARA H. MULKEY ENGINEERING, INC.

Project Summary:

This project will provide 5 foot sidewalk and a 8 foot planting strip on Milhaven Lane from Old Statesville Road to Statesville Road.



Vicinity Map

Project Update: Look Ahead:	Schedule PCC.	
Current Status:	May' 2012: Project was awarded on 5/14/2012.	
Last Month:	April' 2012: PhBids were opened on 4/19/2012. Bullseye Construction Inc. was the apparent low bidder. Construction award by council is scheduled for 5/14/2012 March' 2012: Bid phase continues. Bids are to be opened on April 24, 2012 February 2012: CCD has been reviewed/approved by Program/Division Manager. Project is in bid phase. January' 2012: Acquisition is complete. Change control is currently being prepared to reflect change in schedule. June '2011: Acquisition continues. 29 of 45 parcels have been acquired. August 2011: Acquisition is winding down. To date,	
Cost & Schedule Commitments:		
Estimate	d Cost @ Completion: \$800,000.00	
	Planning Activities: Complete	
	Design Activities: Complete	
	Real Estate Activities: Complete	
	Rid Dhana Antivitian, the second of Card and O 0010	

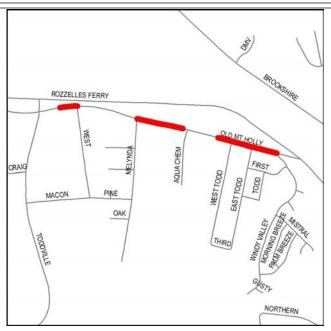
Bid Phase Activities: In-progress/End 3rd Q 2012 Construction Activities: Start 3rd Q 2012/End 1st Q 2013

Page 56

Project Number:	512-12-003
Project Title:	Old Mt. Holly Sidewalk (Windy Valley to Toddville)
Program Category:	NEIGHBORHOODS
Program Title:	Sidewalk - Non-Thoroughfare
Fund/Center:	2010/0331087
Project Mgr:	Geen Khoo
Project Mgr Phone:	704-336-4492
Consultant:	ARMSTRONG GLEN, P.C.

Project Summary:

This project will involve installating sidewalk gaps along Old Mt Holly Road from Windy Valley Drive to Toddville intersection, a total length of about 0.38 miles. The scope includes installating five- to six-foot wide sidewalk with and four- to eight-foot wide planting strips, where practicable. This project was derived from the earlier Rozzelles Ferry Road Sidewalk (Hovis - Old Mt Holly). The improvements were broken out from that project when various issues (storm water, bus stop, grading) were identified during real estate acquisition as well as recent CDOT's additions to address minor sidewalk gaps along Old Mt Holly.



Vicinity Map

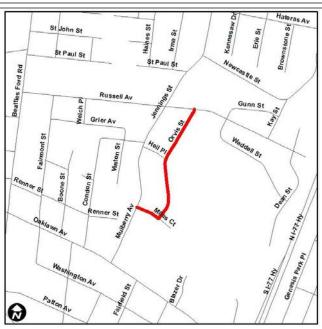
Project Update: Look Ahead:	Complete design.
Current Status:	May 2012: On-going surveying for preliminary design - survey schedule was extended from original 3 weeks to 6 weeks and then 9 weeks.
Last Month:	April 2012: On-going surveying for preliminary design. CDOT's 6-steps-process will be scheduled sometime this month to determine if the pavement width needs to be changed. March 2012: Kick-off meeting scheduled for 3/20/12. Started surveying for preliminary design. CDOT's 6-steps-process will be scheduled sometime next month to determine if the pavement width needs to be changed. Jan 2012: Completed initiation project plan documents. Sent out mailers to affected property owners to inform them of this up-coming project. Dec '11: Submitted initiation documents to Process
Cost & Schedule Commitments: Estimated Cost @ Completion: \$0.00	

Planning Activities: In-progress/End 1st Q 2013 Design Activities: TBD Real Estate Activities: TBD Bid Phase Activities: TBD Construction Activities: TBD

512-09-014
Orvis Street Sidewalk
NEIGHBORHOODS
Sidewalk - Non-Thoroughfare
2010/0331055
Valerie Hanes
704-336-3628
In-House Design Project

Project Summary:

This project will provide an six-foot to eight-foot wide planting strip and five-foot wide sidewalk along Orvis Street from Miles Court to Russell Avenue and along Miles Court from Mulberry Ave to Orvis Street.



Vicinity Map

Project Update: Look Ahead:	Bid Phase: Utility Relocation and Council Award Date is July 23, 2012
Current Status:	MAY 2012: Bid Due Date: June 5, 2012 and Utility Coordination The estimated construction cost of this project is \$168,000
Last Month:	APRIL 2012: BID PHASE: Submitted project plans for bid phase on April 2, 2012 and waiting for bid phase schedule

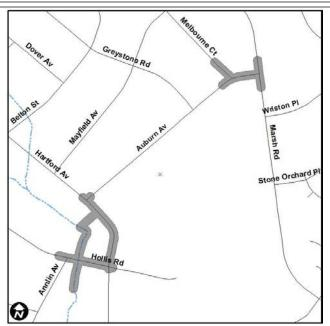
Cost & Schedule Commitments:

Estimated Cost @ Completion:	\$450,000.00
Planning Activities:	Complete
Design Activities:	Complete
Real Estate Activities:	Complete
Bid Phase Activities:	In-progress/End 3rd Q 2012
Construction Activities:	Start 1st Q 2013/End 2nd Q 2013

Project Number:	512-10-036
Project Title:	Sedgefield Area Safe Routes to Schools
Program Category:	NEIGHBORHOODS
Program Title:	Sidewalk - Non-Thoroughfare
Fund/Center:	2010/033162
Project Mgr:	Sonji Mosley
Project Mgr Phone:	704-336-3214
Consultant:	Primary Consultant Not Determined

Project Summary:

This is a "Safe Routes to Schools" project. The project will improve pdestrian acess to schools in the area by eliminating gaps in the neighborhood's sidewalk system. Work will be performed at the following locations: -Auburn Ave & Melbourne Ave Intersection Improvement -Hartford Ave Sidewalk reconstruction (between Auburn Ave and Hollis Rd) -Hollis Rd Sidewalk (between Hartford & Conway) -Anson St Sidewalk (between Hollis & Hartford)



Vicinity Map

Project Update: Look Ahead:	Warranty
Current Status:	(May 2012) The pre-construction conference was held on Thursday, May 10th. Construction anticipated to begin Tueday, May 29th. Post card mailers went out to residents prior providing updates and contact information regarding pending construction activities.
Last Month:	(April 2012) The project was awarded for construction by City Council April 9th. Awaiting the executed contract. The pre-construction conference to follow. Post card mailers will go out to residents prior. (March 2012) The project bid-opening was held March 13th. The apparent low bidder was Red Clay Industries. The project is expected to be awarded for construction April 9th. (February 2012) Change control notice 3 for this project was approved and submitted to IPDS. The project is currently in the bid phase. The project is expected to be awarded for construction
Cost & Schedule Co	ommitments:
Estimate	d Cost @ Completion: \$400,000.00
	Planning Activities: Complete
	Design Activities: Complete

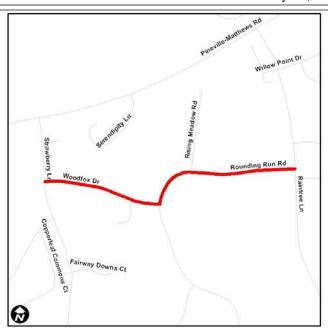
Real Estate Activities: Complete Bid Phase Activities: Complete Construction Activities: In-progress/End 3rd Q 2012

Page 59

Project Number:	512-09-013
Project Title:	Woodfox / Rounding Run Sidewalk
Program Category:	NEIGHBORHOODS
Program Title:	Sidewalk - Non-Thoroughfare (on hold)
Fund/Center:	2010/0331054
Project Mgr:	Jorge Salazar
Project Mgr Phone:	704-432-5213
Consultant:	POST, BUCKLEY, SCHUH & JERNIGAN, INC.

Project Summary:

Project limits are from Strawberry Lane to Raintree Lane approximately 0.63 miles. The project is a Tier 3 sidewalk that will provide walkable access from the Raintree community to the school on Strawberry Lane.



Vicinity Map

Project Update: Look Ahead:	Work will resume when funding becomes available.
Current Status:	This project has been placed on hold until funding becomes available.
Last Month:	

Cost & Schedule Commitments:

Estimated Cost @ Completion: \$1,200,000.00 Planning Activities: Complete Design Activities: In-progress/End 1st Q 2015 Real Estate Activities: TBD Bid Phase Activities: TBD Construction Activities: TBD

Project Number:	512-09-070
Project Title:	Ashley/ Tuckaseegee Sidewalk
Program Category:	NEIGHBORHOODS
Program Title:	Sidewalk - Thoroughfare
Fund/Center:	2010/0331069
Project Mgr:	Sam Barber
Project Mgr Phone:	704-336-4721
Consultant:	Primary Consultant Not Determined

Project Summary:

This project will provide sidewalks on both sides of Ashley Road from Tuckaseegee Road to Lindbergh Street, and on both sides of Tuckaseegee Road from Ashley Road to Bradford Drive.



Vicinity Map

Project Update: Look Ahead:	Schedule PCC.
Current Status:	May' 2012: Project was awarded on 5/14/2012.
Last Month:	April' 2012: Bids were opened on 4/19/12. W.M. Warr was the apparent low bidder. The project is scheduled for council award on 5/14/2012. March' 2012: Bids are to be opened on 4/12/2012. February' 2012: Project is in Bid PhaseJanuary' 2012: Project is ready to be submitted for bid phase October' 2011: Acquisition is complete! Cover sheet is currently being routed for signatures. September 2011: Acquisition is winding down. We have two parcels left to acquire. Property owners are not happy with the appraised valuee. Agent wants to try one last time before we start
Cost & Schedule Co	mmitments:
Estimated	Cost @ Completion: \$400,000.00
	Planning Activities: Complete
	Design Activities: Complete
F	Real Estate Activities: Complete

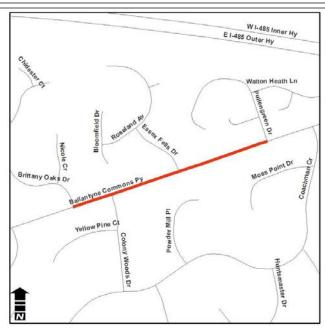
Real Estate Activities: Complete Bid Phase Activities: In-progress/End 3rd Q 2012

Construction Activities: Start 3rd Q 2012/End 3rd Q 2012

B . (N	
Project Number: 512-11-026	
Project Title: Ballantyne C. Sidewal	k at Brittany Oaks Drive
Program Category: NEIGHBORHOODS	
Program Title: Sidewalk - Thoroughfa	are
Fund/Center: 2010/0331083	
Project Mgr: Jack Fulghum	
Project Mgr Phone: 704-336-3646	
Consultant: In-House Design Proje	ect

Project Summary:

This project will provide sidewalk on Ballantyne Commons Parkway between Brittany Oaks Dr and Pullengreen Dr. and constructed inside City of Charlotte right of way. The City is asking for a donation of r/w to connect to Pulleengreen's private sidewalk. The HOA declined connection to thier sidewalk.



Vicinity Map

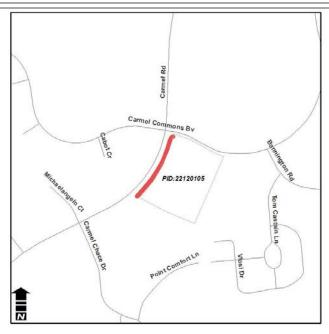
Project Update: Look Ahead:	Bid award.
Current Status:	Advertising for bids.
Last Month:	Waiting for encroachment agreement from NCDOT. It has been approved, waiting for paperwork.
Last Month.	
Cost & Schedule Co	mmitments:

Estimated Cost @ Completion: \$150,000.00 Planning Activities: Complete Design Activities: Complete Real Estate Activities: Complete Bid Phase Activities: In-progress/End 4th Q 2012 Construction Activities: Start 4th Q 2012/End 1st Q 2013

Project Number:	512-11-038
Project Title:	Carmel Rd 1 (Carmel Commons-Johnston) Sidewalk
Program Category:	NEIGHBORHOODS
Program Title:	Sidewalk - Thoroughfare
Fund/Center:	2010/0331085
Project Mgr:	Jack Fulghum
Project Mgr Phone:	704-336-3646
Consultant:	In-House Design Project

Project Summary:

This project will provide sidewalk along Carmel Road From Carmel Commons Boulevard along parcel number 22120105 and tie in to existing sidewalk.



Vicinity Map

May 26, 2012

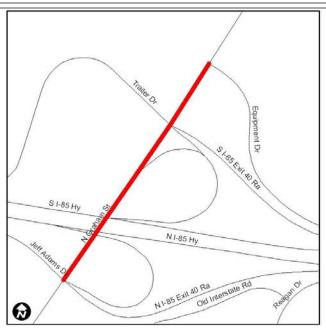
Project Update: Look Ahead:	Utility work to start as soon as easement agreement approved.
Current Status:	Waiting for City Attorney to approve change to easement wording by Bellsouth.
Last Month:	Revised plat because of address change. Should have signed easements back in two weeks. $\ .$

Estimated Cost @ Completion:	\$150,000.00
Planning Activities:	Complete
Design Activities:	In-progress/End 1st Q 2013
Real Estate Activities:	In-progress/End 2nd Q 2013
Bid Phase Activities:	TBD
Construction Activities:	Start 3rd Q 2013/End 4th Q 2013

Project Number:	512-08-040
Project Title:	Graham Street Sidewalk at I-85
Program Category:	NEIGHBORHOODS
Program Title:	Sidewalk - Thoroughfare
Fund/Center:	2010/0331032
Project Mgr:	Geen Khoo
Project Mgr Phone:	704-336-4492
Consultant:	KIMLEY-HORN AND ASSOCIATES, INC.

Project Summary:

This project will provide sidewalk on Graham Street from I-85 Service Road (on the north side of I-85) to I-85.



Vicinity Map

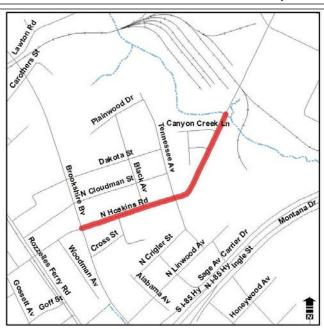
Project Update:	
Look Ahead:	Completing bid phase and start construction phase.
Current Status:	May 2012: Council award approval on 5/14/12. Proceed to contract execution phase. Submitted CCD #1-5 to core team due to shortening the contingency phase - waiting on CDOT's response. Met with contractor (Morlando Construction) to discuss some of the bid items submitted.
Last Month:	April 2012: On-going Bid Phase. Bid opening scheduled for 4/5/12 and Council Award date scheduled for 5/14/12. Sending out postcards to update the public of the project status. Submitted CCD #1-5 to core team due to shortening the contingency phase.
Cost & Schedule Cor	mmitments:

Estimated Cost @ Completion:	\$750,000.00
Planning Activities:	Complete
Design Activities:	Complete
Real Estate Activities:	
Bid Phase Activities:	In-progress/End 3rd Q 2012
Construction Activities:	TBD

Project Number:	512-08-023
Project Title:	Hoskins Rd. S'walk (Rozzelles Ferry to Tennessee Ave)
Program Category:	NEIGHBORHOODS
Program Title:	Sidewalk - Thoroughfare
Fund/Center:	2010/0331024
Project Mgr:	Doug Pierotti
Project Mgr Phone:	704-432-5212
Consultant:	KIMLEY-HORN AND ASSOCIATES, INC.

Project Summary:

This Tier 1 Sidewalk Project is on N. Hoskins Road extends from Brookshire Boulevard to the east beyond Tennessee Avenue. The project involves sidewalks on both sides, planting strip installation, filling in gaps where sidewalk does not exist, and two stormwater drainage enhancements.



Vicinity Map

Project Update: Look Ahead:	Continue project construction.
Current Status:	April 2012: Preconstruction completed and in construction phase.
Last Month:	March 2012: Preconstruction meeting conducted on March 12th. Continue utility pole relocations.

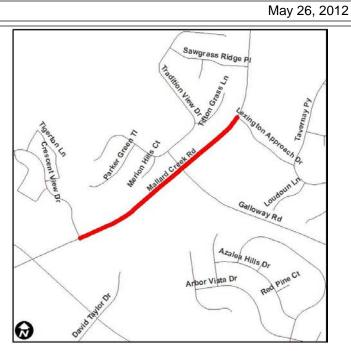
Cost & Schedule Commitments:

Estimated Cost @ Completion: \$1,200,000.00 Planning Activities: Design Activities: Complete Real Estate Activities: Complete Bid Phase Activities: Complete Construction Activities: In-progress/End 2nd Q 2013

Project Number:	512-05-046
Project Title:	Mallard Creek (Crescent View to Lexington Approach) Sd\
Program Category:	NEIGHBORHOODS
Program Title:	Sidewalk - Thoroughfare
Fund/Center:	0000/0331077
Project Mgr:	Sam Barber
Project Mgr Phone:	704-336-4721
Consultant:	STV / RALPH WHITEHEAD ASSOCIATES, INC.

Project Summary:

This project will provide sidewalk on alternating sides of the street of Mallard Creek Road from Crescent View to Lexington Approach Drive.



Vicinity Map

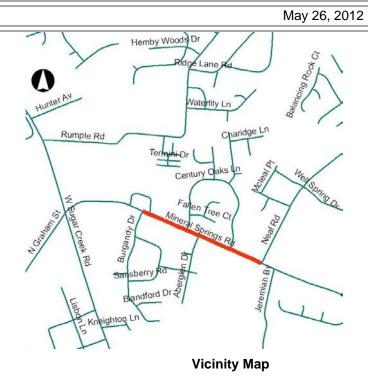
Project Update: Look Ahead:	Complete Acquisition and start Bid Phase.
Current Status:	May' 2012: Acquisition continues. Condemnation scheduled for council approval on 6/25/2012.
Last Month:	April' 2012: Acquisition continues. January: 2012: Acquisition continues. Current working to acquire 6 parcels out of 14. Acquisition sould be complete by 2nd Qtr./12. November' 2011: All survey issues have been resolved.

Estimated Cost @ Completion:	\$600,000.00
Planning Activities:	
Design Activities:	In-progress/End 3rd Q 2012
Real Estate Activities:	In-progress/End 3rd Q 2012
Bid Phase Activities:	Start 3rd Q 2012/End 1st Q 2013
Construction Activities:	TBD

Project Number:	512-10-014
Project Title:	Mineral Springs Rd (Burgundy to Neal) Sidewalk
Program Category:	NEIGHBORHOODS
Program Title:	Sidewalk - Thoroughfare
Fund/Center:	2010/0331074
Project Mgr:	Sonji Mosley
Project Mgr Phone:	704-336-3214
Consultant:	ARMSTRONG GLEN, P.C.

Project Summary:

This is a new sidewalk project along Mineral Springs Road from Burgandy Drive to Neal Road. This project is a Tier 2 Sidewalk project and is 0.28 miles in length. The project will evalaute both sides of the road for the feasibility of sidewalk intallation, and will involve filling in gaps in the exsiting sidewalk system.



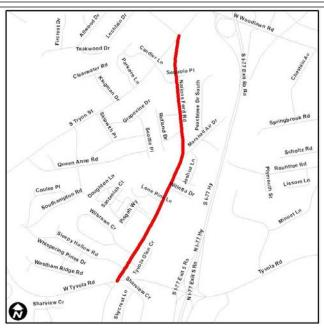
Project Update: Look Ahead:	Bid phase
Current Status:	(May 2012):(Neal Rd to Burgundy Dr)-Funding has been allocated for the project. Change control documents have been signed and approved by the Client and the Divsion, updating the new balance score card schedule. The project was submitted to real estate on May 4th. Currently awaiting the kick-off meeting schedule from real estate. Post card mailers were sent out to the residents providing updates.
Last Month:	(April 2012):(Neal Rd to Burgundy Dr)- CDOT has given the approval for funding to be released to complete the project. The real estate phase will begin in the short term. A change control will be developed to set the schedule balance score target. (March 2012): (Neal Rd to Burgundy Dr)- Design is final and currently on hold until future funding is available to move towards real estate. Plans have been approved and signed by division. Encroachment agreement has been approved and forwarded to the City by NCDOT. (February 2012): (Neal Rd to Burgundy Dr)- Design is final and

Estimated Cost @ Completion:	\$550,000.00
Planning Activities:	Complete
Design Activities:	In-progress/End 1st Q 2013
Real Estate Activities:	In-progress/End 1st Q 2013
Bid Phase Activities:	TBD
Construction Activities:	Start 1st Q 2014/End 2nd Q 2014

Project Number:512-09-002Project Title:Nations Ford Sidewalk (Tryon-Tyvola)Program Category:NEIGHBORHOODSProgram Title:Sidewalk - ThoroughfareFund/Center:2010/0331048Project Mgr:Jorge SalazarProject Mgr Phone:704-432-5213Consultant:POST, BUCKLEY, SCHUH & JERNIGAN, INC.

Project Summary:

This 1.21 mile long project will involve installing sidewalks and planting strips on Nations Ford Road from Tryon Street to Tyvola Road. Project is a Tier 1 sidewalk.



Vicinity Map

Project Update:	
Look Ahead:	Begin utility relocation.
Current Status:	(May 2012) Real Estate (slow take) and Bid Phase. Parcels 15, 16 and 20 are in condemnation. Legal has filed a
	complaint for all 3 parcels. Access has not yet been granted. A bid request form has been submitted to Contracts (5/23/12). Utility coordinator is currently working on a relocation schedule with utilities.
Last Month:	(April 2012) Real Estate (slow take). Parcels 15, 16 and 20 are in condemnation. Consultant is finalizing the final design plans and bid documents. Once these documents are submitted by the consultant, a bid request form will be
	submitted to contracts. Utility coordinator is currently working on a relocation schedule with utilities.

Estimated Cost @ Completion:	\$1,750,000.00
Planning Activities:	Complete
Design Activities:	Complete
Real Estate Activities:	In-progress/End 3rd Q 2012
Bid Phase Activities:	In-progress/End 3rd Q 2012
Construction Activities:	Start 2nd Q 2013/End 4th Q 2013

Project Number:	512-12-047
Project Title:	Nevin Rd (Lake Rd- Alpine Ln) Sidewalk
Program Category:	NEIGHBORHOODS
Program Title:	Sidewalk - Thoroughfare
Fund/Center:	2010/0331090
Project Mgr:	Sonji Mosley
Project Mgr Phone:	704-336-3214
Consultant:	GANNETT FLEMING , INC.

Project Summary:

This project limits will involve making sidewalk improvements along Nevin Road from Lake Road to Alpine Lane.

(Vicinity Map Not Yet Available)

Vicinity Map

Project Update: Look Ahead:	Planning/ Design
Current Status:	(May 2012): The project is in the initiation phase. The initial scoping meeting was held tuesday, April 17th. The initiation document has been approved and signed and awaiting sign-off from Department Lead Team. Survey is underway.
Last Month:	April 2012: The project is in the initiation phase. The initial scoping meeting was held tuesday, April 17th. The initiation document is being developed and survey request is in.

Cost & Schedule Commitments:

Estimated Cost @ Completion: \$0.00 Planning Activities: In-progress/End 1st Q 2013 Design Activities: TBD Real Estate Activities: TBD Bid Phase Activities: TBD Construction Activities: TBD

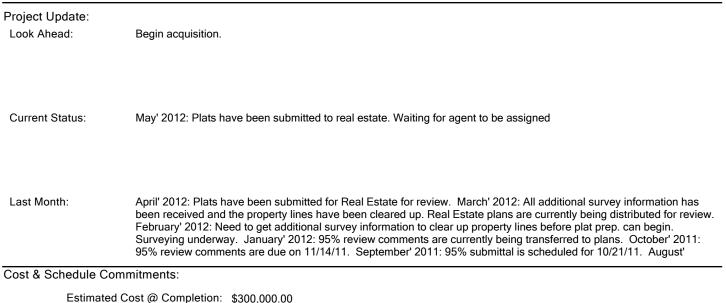
512-09-055
Park Rd Pedestrian Crossing
NEIGHBORHOODS
Sidewalk - Thoroughfare
2010/0331063
Sam Barber
704-336-4721
STV / RALPH WHITEHEAD ASSOCIATES, INC.

Project Summary:

This project will create a pedestrian crossing on Park Road near Holmes Drive.



Vicinity Map

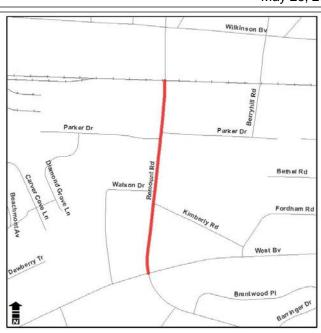


Estimated Cost @ Completion:	\$300,000.00
Planning Activities:	Complete
Design Activities:	In-progress/End 1st Q 2013
Real Estate Activities:	TBD
Bid Phase Activities:	TBD
Construction Activities:	Start 3rd Q 2013/End 4th Q 2013

Project Number:	512-11-040
Project Title:	Remount (West Blvd - RR Tracks) Sidewalk
Program Category:	NEIGHBORHOODS
Program Title:	Sidewalk - Thoroughfare
Fund/Center:	2010/0331084
Project Mgr:	Valerie Hanes
Project Mgr Phone:	704-336-3628
Consultant:	In-House Design Project

Project Summary:

This project will provide 0.31 miles of sidewalk on Remount Road fromWest Boulevard northward to the RR track overpass that lies between the Remount / Parker Drive and Remount / Wilkinson Boulevard intersections.



Vicinity Map

Project Update: Look Ahead:	Continue coordination with Duke. 90% Plans
Current Status:	MAY 2012: Design Phase is underway to complete 70% plans
Last Month:	APRIL 2012: Design Phase is underway to complete 50% plans

Cost & Schedule Commitments:

Estimated Cost @ Completion: \$850,000.00 Planning Activities: Complete Design Activities: In-progress/End 4th Q 2013 Real Estate Activities: TBD Bid Phase Activities: TBD Construction Activities: TBD


Project Number:	512-08-039
Project Title:	Rozzelles Ferry Sidewalk (Hovis to Old Mt. Holly)
Program Category:	NEIGHBORHOODS
Program Title:	Sidewalk - Thoroughfare
Fund/Center:	2010/0331031
Project Mgr:	Geen Khoo
Project Mgr Phone:	704-336-4492
Consultant:	ARMSTRONG GLEN, P.C.

Project Summary:

This project will provide sidewalk on Rozzelles Ferry Road from Hovis Road to Old Mount Holly Road.



Vicinity Map



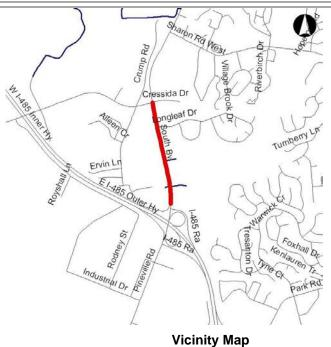
Estimated Cost @ Completion: \$1,000,000.00 Planning Activities: Complete Design Activities: Complete Bid Phase Activities: Complete Construction Activities: In-progress/End 3rd Q 2012

May 26, 2012

Project Number:	512-10-013
Project Title:	South Blvd (Carolina Pavillion to Westinghouse) Sidewalk
Program Category:	NEIGHBORHOODS
Program Title:	Sidewalk - Thoroughfare
Fund/Center:	2010/0331073
Project Mgr:	Sonji Mosley
Project Mgr Phone:	704-336-3214
Consultant:	ARMSTRONG GLEN, P.C.

Project Summary:

This project will involve sidewalk installation along the west side of South Boulevard from Carolina Pavilion to Westinghouse Boulevard. This project is Tier 1 sidewalk project and is approximately 0.33 miles long.



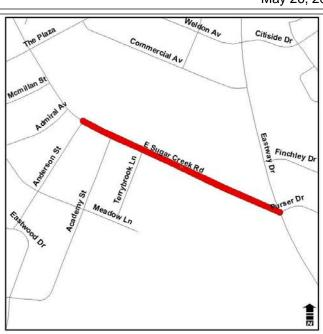
Project Update:	
Look Ahead:	Bid phase
Current Status:	(May 2012):(Neal Rd to Burgundy Dr)- Funding has been allocated for the project. Change control documents have been signed and approved by the Client and the Divsion, updating the new balance scorecard schedule. The project was submitted to real estate on May 4th. Currently awaiting the kick-off meeting schedule from real estate. Post card mailers were sent out to the residents providing updates.
Last Month:	(April 2012): (Carolina Pavilion to Westinghouse Blvd)-CDOT has given the approval for funding to be released to complete the project. The real estate phase will begin in the short term. A change control will be developed to set the schedule balance score target. (March 2012): (Carolina Pavilion to Westinghouse Blvd)- Design is final and currently on hold until future funding is available to move towards real estate. Plans have been approved and signed by division. Encroachment agreement has been approved and forwarded to the City by NCDOT. (February 2012): (Carolina

Estimated Cost @ Completion:	\$550,000.00
Planning Activities:	Complete
Design Activities:	In-progress/End 1st Q 2013
Real Estate Activities:	In-progress/End 1st Q 2013
Bid Phase Activities:	TBD
Construction Activities:	Start 1st Q 2014/End 2nd Q 2014

Project Number:	512-12-046
Project Title:	Sugar Creek Rd (Eastway-Anderson) Sidewalk
Program Category:	NEIGHBORHOODS
Program Title:	Sidewalk - Thoroughfare
Fund/Center:	2010/0331089
Project Mgr:	Sonji Mosley
Project Mgr Phone:	704-336-3214
Consultant:	GANNETT FLEMING , INC.

Project Summary:

The project will involve making sidewalk improvments along East Sugar Creek Road from Eastway Drive to Anderson Street.



Vicinity Map

Project Update: Look Ahead:	Planning/ Design
Current Status:	(May 2012): The project is in the initiation phase. The initial scoping meeting was held tuesday, April 17th. The initiation document has been approved and signed and awaiting sign-off from Department Lead Team. Survey is underway.
Last Month:	(April 2012): The project is in the initiation phase. The initial scoping meeting was held tuesday, April 17th. The initiation document is being developed and survey request is in.

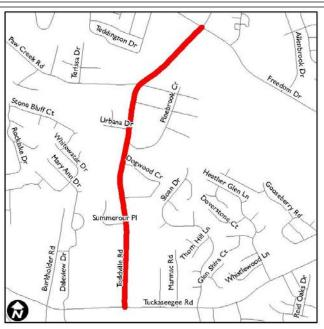
Cost & Schedule Commitments:

Estimated Cost @ Completion: \$0.00 Planning Activities: In-progress/End 4th Q 2013 Design Activities: TBD Real Estate Activities: TBD Bid Phase Activities: TBD Construction Activities: TBD

Project Number: 512-08-024 Project Title: Toddville Rd S'walk (Freedom to Tuckaseegee) Program Category: NEIGHBORHOODS Program Title: Sidewalk - Thoroughfare Fund/Center: 2010/0331026 Project Mgr: Doug Pierotti Project Mgr Phone: 704-432-5212 Consultant: STV / RALPH WHITEHEAD ASSOCIATES, INC.

Project Summary:

This Tier 1 sidewalk project involves improvements on Toddville Road between Freedom Drive and Tuckaseegee Road. Improvements will include building new sidewalk and filling in gaps between existing sections of sidewalk in order to create a continuous sidewalk on one (west) side of the road, and creating planting strips where possible. This project also involves a stormwater drainage improvement project.



Vicinity Map

Project Update: Look Ahead:	Council approval 5/29/12. Complete bid phase and utility relocations.
Current Status:	April 2012: Plans sent out for bid. Bids due 4/24/12. Start utility relocations.
Last Month:	March 2012: Submit plans to Contracts for bid phase. Begin tree removal and utility relocations.

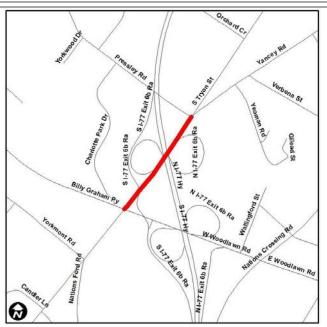
Cost & Schedule Commitments:

Estimated Cost @ Completion:	\$2,500,000.00
Planning Activities:	
Design Activities:	In-progress/End 2nd Q 2012
Real Estate Activities:	In-progress/End 4th Q 2012
Bid Phase Activities:	In-progress/End 2nd Q 2012
Construction Activities:	Start 4th Q 2012/End 3rd Q 2013

Project Number:	512-09-060
Project Title:	Tryon (Billy Graham to I-77) Sidewalk
Program Category:	NEIGHBORHOODS
Program Title:	Sidewalk - Thoroughfare
Fund/Center:	2010/0331067
Project Mgr:	Sonji Mosley
Project Mgr Phone:	704-336-3214
Consultant:	ARMSTRONG GLEN, P.C.

Project Summary:

This project will provide a six-foot wide sidewalk and eight-foot wide planting strip where practical along South Tryon Street between Billy Grahm Parkway and northbound I-77.



Vicinity Map

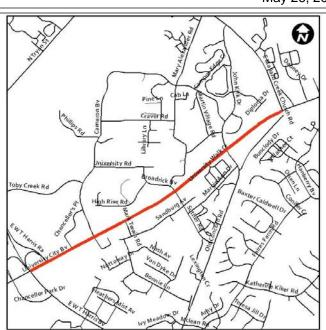
Project Update: Look Ahead:	Construction	
Current Status:	(May 2012): The project is currently in bid phase. The anticipated bid opening is scheduled for June 21st. Council award July 23rd.	
Last Month:	(April 2012): Final design plans, specifications, and estimate have been recieved. Bid phase to follow by the end of April/early May. (March 2012): Final review/sign-off meeting was held March 23rd. Changes will be revised and final signed plans will be submitted to survey. State Encroachment agreement has been recieved. Bid phase to follow by mid April/early May. (February2012): The real estate phase began October 20, 2011. Only 2 parcels are needed for acquisition. Final plans have been distributed for final review and sign-off. Bid phase to follow by mid April. (January	
Cost & Schedule Commitments:		
Estimated	Cost @ Completion: \$950,000.00	
	Planning Activities: Complete	
	Design Activities: Complete	

Design Activities:	Complete
Real Estate Activities:	In-progress/End 2nd Q 2012
Bid Phase Activities:	In-progress/End 3rd Q 2012
Construction Activities:	Start 4th Q 2012/End 4th Q 2012

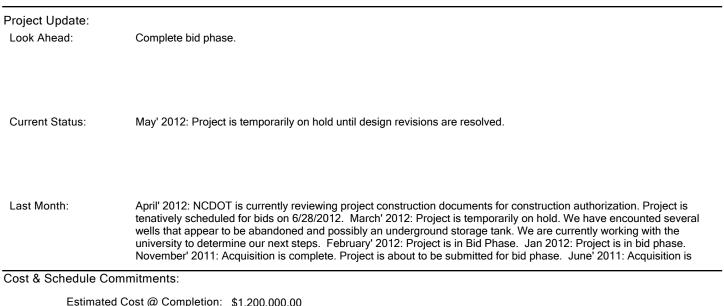
Project Number:	512-08-042
Project Title:	University City Blvd. Sidewalk
Program Category:	NEIGHBORHOODS
Program Title:	Sidewalk - Thoroughfare
Fund/Center:	2010/0331034
Project Mgr:	Sam Barber
Project Mgr Phone:	704-336-4721
Consultant:	GANNETT FLEMING , INC.

Project Summary:

This project will provide a 10foot wide asphalt pedestrian path on University City Boulevard from WT Harris to Mallard Creek Church Rd.



Vicinity Map

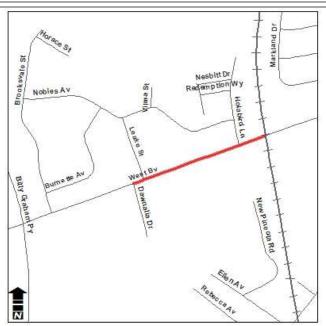


stimated Cost @ Completion:	\$1,200,000.00
Planning Activities:	Complete
Design Activities:	In-progress/End 2nd Q 2012
Real Estate Activities:	Complete
Bid Phase Activities:	In-progress/End 3rd Q 2012
Construction Activities:	Start 4th Q 2012/End 1st Q 2013

Project Number:512-11-023Project Title:West Blvd (Dawnalia Dr to RR Bridge) SidewalkProgram Category:NEIGHBORHOODSProgram Title:Sidewalk - ThoroughfareFund/Center:2010/0331079Project Mgr:Jorge SalazarProject Mgr Phone:704-432-5213Consultant:GANNETT FLEMING , INC.		
Program Category:NEIGHBORHOODSProgram Title:Sidewalk - ThoroughfareFund/Center:2010/0331079Project Mgr:Jorge SalazarProject Mgr Phone:704-432-5213	Project Number:	512-11-023
Program Title:Sidewalk - ThoroughfareFund/Center:2010/0331079Project Mgr:Jorge SalazarProject Mgr Phone:704-432-5213	Project Title:	West Blvd (Dawnalia Dr to RR Bridge) Sidewalk
Fund/Center:2010/0331079Project Mgr:Jorge SalazarProject Mgr Phone:704-432-5213	Program Category:	NEIGHBORHOODS
Project Mgr:Jorge SalazarProject Mgr Phone:704-432-5213	Program Title:	Sidewalk - Thoroughfare
Project Mgr Phone: 704-432-5213	Fund/Center:	2010/0331079
, ,	Project Mgr:	Jorge Salazar
Consultant: GANNETT FLEMING , INC.	Project Mgr Phone:	704-432-5213
	Consultant:	GANNETT FLEMING , INC.

Project Summary:

Tier 1 Sidewalk on West Boulevard from Dawnalia Dr to railroad bridge. Possible improvements may include installation of new sidewalk with a planting strip, storm drainage, and concrete curb & gutter.



Vicinity Map

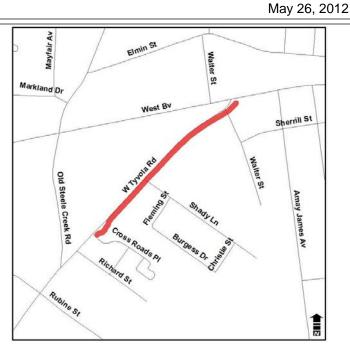
Project Update:	
Look Ahead:	Completion of real estate by November 2012.
Current Status:	(May 2012) Real Estate Phase. One put of 22 percels have been acquired
Current Status.	(May 2012) Real Estate Phase. One out of 23 parcels have been acquired.
Last Month:	(April 2012) Real Estate Phase. Real estate has begun, a kick-off meeting was conducted on April 23.

Estimated Cost @ Completion:	\$550,000.00
Planning Activities:	Complete
Design Activities:	In-progress/End 1st Q 2013
Real Estate Activities:	In-progress/End 3rd Q 2013
Bid Phase Activities:	TBD
Construction Activities:	Start 4th Q 2013/End 1st Q 2014

Project Number:	512-12-048
Project Title:	West Tyvola (Old Steele Creek Rd - West Blvd) Sidewalk
Program Category:	NEIGHBORHOODS
Program Title:	Sidewalk - Thoroughfare
Fund/Center:	2010/0331091
Project Mgr:	Troy Eisenberger
Project Mgr Phone:	704-336-4835
Consultant:	Consultant Not Required

Project Summary:

Project will add sidewalk along West Tyvola Road from West Blvd to Old Steele Creek Rd. This project was selected using CDOT's ranking process.



Vicinity Map

Project Update: Look Ahead:	Complete project plan. Continue to work on first public meeting.
Current Status:	April '12 - Have started IPDS process. It has been determined to hold 2 public meetings for this project. Working to complete project plan, define agenda for first public meeting.
Last Month:	no previous statusnew project.

Cost & Schedule Commitments:

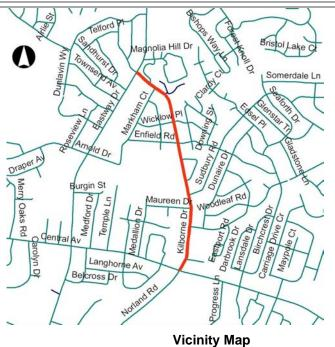
Estimated Cost @ Completion: \$0.00 Planning Activities: In-progress/End 4th Q 2013 Design Activities: TBD Real Estate Activities: TBD Bid Phase Activities: TBD Construction Activities: TBD

May 26, 2012

Project Number:	512-09-006
Project Title:	Kilborne (Eastway-Central) Sidewalk
Program Category:	NEIGHBORHOODS
Program Title:	Sidewalk - Thoroughfare (on hold)
Fund/Center:	2010/0331051
Project Mgr:	Len Chapman
Project Mgr Phone:	704-336-6750
Consultant:	DYER, RIDDLE, MILLS AND PRECOURT, INC. (DRMP)

Project Summary:

This project will provide sidewalks and planting strips on Kilborne Drive from Eastway Drive to Central Avenue. This is a Tier 1 sidewalk project.



 Project Update:
 Look Ahead:
 Work will resume when funding becomes available.

 Current Status:
 Project on hold.

 Last Month:
 June 2011: Project on hold. May 2011: Consultant submitted 90% plans and project to be put on hold April 2011: Consultant to submit 90% design plans end of April 2011, at which point the project will be put on hold until further funding is available. January 2011: Key team members met with consultant to look over 90% Design plans. Plans to be completed in February. After design phase the project is to be temporarily put on hold because of lack of funding. November 2010: Continue in the Design Phase. Consultant working towards 90% plans. Status meeting scheduled for

Cost & Schedule Commitments:

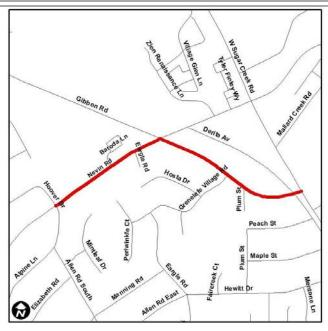
Estimated Cost @ Completion: \$0.00 Planning Activities: Complete Design Activities: In-progress/End 4th Q 2012 Real Estate Activities: TBD Bid Phase Activities: TBD Construction Activities: TBD

May	26,	2012	
-----	-----	------	--

Project Number:	512-09-056
Project Title:	Nevin Rd - Gibbon Rd Sidewalk
Program Category:	NEIGHBORHOODS
Program Title:	Sidewalk - Thoroughfare (on hold)
Fund/Center:	2010/0331064
Project Mgr:	Allison Brickey
Project Mgr Phone:	704-432-5529
Consultant:	In-House Design Project

Project Summary:

Where practical, this project will provide a six-foot wide sidewalk behind an eight-foot planting strip along Nevin Road from Alpine Lane to Gibbon Road and along Gibbon Road from Nevin Road to West Sugar Creek Road. This project will also fill gaps in C&G and sidewalk along West Sugar Creek Road between Hunter Avenue and Mallard Creek Road.



Vicinity Map

Project Update: Look Ahead:	Work will resume when funding becomes available.
Current Status:	Project has been placed in hold until CMAQ funding is available in 2013.
Last Month:	Ν/Α

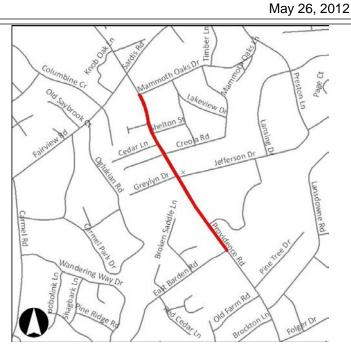
Cost & Schedule Commitments:

Estimated Cost @ Completion: \$1,300,000.00 Planning Activities: Complete Design Activities: TBD Real Estate Activities: TBD Bid Phase Activities: TBD Construction Activities: TBD

Project Number:512-08-033Project Title:Providence (Mammoth Oaks to Barden) SidewalkProgram Category:NEIGHBORHOODSProgram Title:Sidewalk - Thoroughfare (on hold)Fund/Center:2010/0331028Project Mgr:Jorge SalazarProject Mgr Phone:704-432-5213Consultant:POST, BUCKLEY, SCHUH & JERNIGAN, INC.		
Program Category:NEIGHBORHOODSProgram Title:Sidewalk - Thoroughfare (on hold)Fund/Center:2010/0331028Project Mgr:Jorge SalazarProject Mgr Phone:704-432-5213	Project Number:	512-08-033
Program Title:Sidewalk - Thoroughfare (on hold)Fund/Center:2010/0331028Project Mgr:Jorge SalazarProject Mgr Phone:704-432-5213	Project Title:	Providence (Mammoth Oaks to Barden) Sidewalk
Fund/Center:2010/0331028Project Mgr:Jorge SalazarProject Mgr Phone:704-432-5213	Program Category:	NEIGHBORHOODS
Project Mgr:Jorge SalazarProject Mgr Phone:704-432-5213	Program Title:	Sidewalk - Thoroughfare (on hold)
Project Mgr Phone: 704-432-5213	Fund/Center:	2010/0331028
, .	Project Mgr:	Jorge Salazar
Consultant: POST, BUCKLEY, SCHUH & JERNIGAN, INC.	Project Mgr Phone:	704-432-5213
	Consultant:	POST, BUCKLEY, SCHUH & JERNIGAN, INC.

Project Summary:

This project will involve installing sidewalk along West side of Providence Road from 200 feet north of Mammoth Oaks Drive southward to East Barden Road.



Vicinity Map

Project Update: Look Ahead:	Work will resume when funding becomes available.
Current Status:	This project has been placed on hold until 2013, at which time CMAQ funding will be come available.
Last Month:	N/A

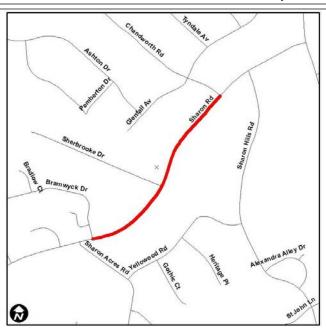
Cost & Schedule Commitments:

Estimated Cost @ Completion: \$1,100,000.00 Planning Activities: Complete Design Activities: In-progress/End 2nd Q 2015 Real Estate Activities: TBD Bid Phase Activities: TBD Construction Activities: TBD

Project Number:	512-09-065
Project Title:	Sharon (Bramwyck-Chandworth) Sidewalk
Program Category:	NEIGHBORHOODS
Program Title:	Sidewalk - Thoroughfare (on hold)
Fund/Center:	2010/0331066
Project Mgr:	Geen Khoo
Project Mgr Phone:	704-336-4492
Consultant:	GANNETT FLEMING , INC.

Project Summary:

Where practical, this project will provide a six-foot wide sidewalk along Sharon Road between Bramwyck Lane and Chadworth Road.



Vicinity Map

Project Update: Look Ahead:	Complete design phase and project plan.
Current Status:	May 2012: CDOT is trying to find funding sources from other department to build the ultimate C&G option.
Last Month:	April 2012: CDOT is trying to find funding sources from other department to build the ultimate C&G option.

Cost & Schedule Commitments:

Estimated Cost @ Completion: \$400,000.00 Planning Activities: Complete Design Activities: In-progress/End 3rd Q 2014 Real Estate Activities: TBD Bid Phase Activities: TBD Construction Activities: TBD

Project Number:	512-07-055
Project Title:	Sunset Road Sidewalk
Program Category:	NEIGHBORHOODS
Program Title:	Sidewalk - Thoroughfare (on hold)
Fund/Center:	2010/0331004
Project Mgr:	Alan Morrison
Project Mgr Phone:	704-336-7266
Consultant:	In-House Design Project

Project Summary:

This project will result in the installation of new sidewalk along Sunset Road between Beatties Ford Road and Statesville Road.



Vicinity Map

Project Update: Look Ahead:	Work will resume when funding becomes available.
Current Status:	No change in status. This project is on hold until CMAQ funding becomes available in 2013/2014.
Last Month:	CMAQ funding has been approved for this project, but will not be available until FY 14. The project will be on hold until then.

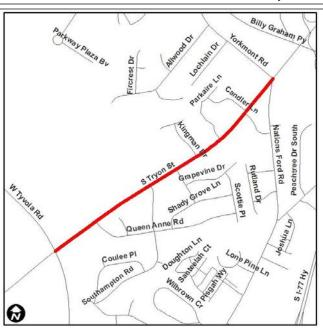
Cost & Schedule Commitments:

Estimated Cost @ Completion: \$0.00 Planning Activities: Complete Design Activities: In-progress/End 4th Q 2016 Real Estate Activities: TBD Bid Phase Activities: TBD Construction Activities: TBD

Project Number:	512-09-012	
Project Title:	Tryon (Tyvola-Nations Ford) Sidewalk	
Program Category:	NEIGHBORHOODS	
Program Title:	Sidewalk - Thoroughfare (on hold)	
Fund/Center:	2010/0331053	
Project Mgr:	Jorge Salazar	
Project Mgr Phone:	704-432-5213	
Consultant:	ARMSTRONG GLEN, P.C.	

Project Summary:

The project is a sidewalk program project which will install sidewalk along S. Tryon St from Tyvola Road to Woodlawn Road (approximately 1.04 miles).



Vicinity Map

Project Update: Look Ahead:	Work will resume when funding becomes available.
Current Status:	This project has been placed on hold until 2014, at which time CMAQ funding will become available.
Last Month:	

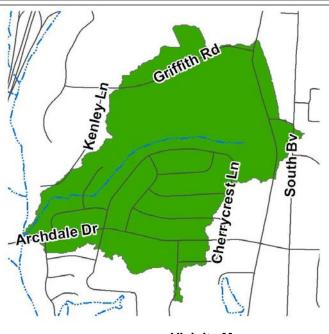
Cost & Schedule Commitments:

Estimated Cost @ Completion: \$2,150,000.00 Planning Activities: Complete Design Activities: In-progress/End 2nd Q 2017 Real Estate Activities: TBD Bid Phase Activities: TBD Construction Activities: TBD

Project Number:	671-11-006	
Project Title:	Alanhurst / Cherrycrest SWCIP	
Program Category:	STORM WATER	
Program Title:	Storm Water - Flood Control (0120)	
Fund/Center:	0000/0035800	
Project Mgr:	Susan Tolan	
Project Mgr Phone:	704-432-0407	
Consultant:	W. K. DICKSON & CO., INC.	

Project Summary:

The Alanhurst / Cherrycrest Storm Drainage Improvement Project covers approximately 215 acres and is in the Sugar Creek Watershed. The project drainage area is bordered to the south by Archdale Road, to the east by Old Pineville Road, to the west by Kenly Lane, and to the north by Griffith Road. This project will reduce flooding and erosion in the project area.



Vicinity Map

Project Update:	lung 2012: Mastings with WKD to discuss EC and CDS comments are scheduled
Look Ahead:	June 2012: Meetings with WKD to discuss EC and CDS comments are scheduled.
Current Status:	May 2012: Final EC report delivered and reviewed. Findings prompted a meeting to be held with WKD. Several draft report comments remained unanswered and need to be addressed before accepting report. Final CDS report was expected to be completed this month; however, given status of EC, the CDS will need to accomodate responses to EC as well. Alternative Analysis options will be determined.
Last Month:	April 2012: Public Meeting mailer sent out March 28, providing a summary of meeting minutes. Final EC report, including sealed Survey mylars delivered April 20. Work continues on CDS report, Landscape Management has plans to plant trees along Cherrycrest. Coordination with LM will take place in the Fall of 2012 to determine which locations for the platings will be out of the proposed work area. By this time, we will have a much better indication of where we will be targeting our work. March 2012: Finalize Public Meeting minutes and preparing mailer. CDS draft report

Estimated Cost @ Completion: \$0.00 Planning Activities: In-progress/End 3rd Q 2013 Design Activities: TBD Real Estate Activities: TBD Bid Phase Activities: TBD Construction Activities: TBD

Project Number:	671-12-014
Project Title:	Beckwith-Meadow SDIP
Program Category:	STORM WATER
Program Title:	Storm Water - Flood Control (0120)
Fund/Center:	2701/0035800
Project Mgr:	Susan Tolan
Project Mgr Phone:	704-432-0407
Consultant:	STV / RALPH WHITEHEAD ASSOCIATES, INC.

Project Summary:

The Beckwith Meadow Storm Drainage Improvement Project covers approximately 566 acres and is located in the Briar Creek Drainage Basin. This project is approximately bordered by The Plaza to the north and east, Eastway Drive toward the northeast, Matheson Ave to the southwest, Shamrock Drive to the east and Briar Creek floodplain to the south. This project will address flooding and erosion in the project area. May 2012: Until further notice, this project will not be intiated as intended.



Vicinity Map

Project Update:	May 2012: Until further notice, this project will not be intiated as intended.
Current Status:	April 2012: Initiation Document was presented to LT for signature on April 17. This area has been identified within one of the five "Completet Communities" that were presented in the current CIP. Due to the several overlapping projects: Shamrock FTM, Business Corridor funding for a part of the Shamrock FTM, Plaza-Shamrock NIP, Safe Routes to School Program, and the STW project, it was decided that the STW project not be initiated at this time. Discussions concerning the collaborative opportunities will be added to the Community Cabinet agenda and/or to the group discussion the notential "quick wins" for the Complete Community areas. Questionairres are starting to be mailed back
Last Month:	March 2012: New project just starting. Questionairres were mailed to residents seeking input and comment on any STW problems they are experiencing.
Cost & Schedule C	ommitments:

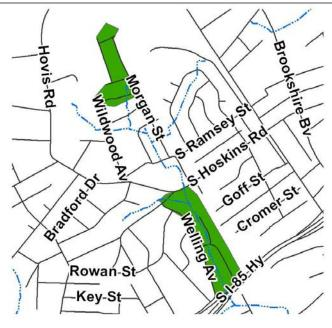
Estimated Cost @ Completion: \$0.00 Planning Activities: Start 3rd Q 2012/End 3rd Q 2014 Design Activities: TBD Real Estate Activities: TBD Bid Phase Activities: TBD Construction Activities: TBD

May 26, 2012

Project Number:	671-11-004
Project Title:	Blenhein Storm Water CIP
Program Category:	STORM WATER
Program Title:	Storm Water - Flood Control (0120)
Fund/Center:	2701/0035800
Project Mgr:	Greg Cole
Project Mgr Phone:	704-336-4647
Consultant:	HDR ENGINEERING, INC. OF THE CAROLINAS

Project Summary:

The Blenhein SDIP (Blenhein Storm Drainage Improvement Project) consists of improvements targeted to relieve and/or eliminate flooding in the area of the Thomasboro/Hoskins Neighborhood, specifically considering improvements to the drainage system bounded by Hoskins Road, Welling Avenue, I-85, and CSX Railroad.



Vicinity Map

Project Update: Look Ahead:	June - Work toward 70% design, env. permitting, continue RE Phase I.
Current Status:	5/24/2012 - Resume design, start environmental permitting, meet with Landscape Managment to look at saving trees, start Env. Site Assessment.
Last Month:	May 2012 - Prepare for public meetings on May 7th and 10th, start RE Phase I. Process results of public meetings. April 2012 - Consolidate comments on the 30% submittal. Meet with P&R to discuss transferring property and maintenance from STW to P&R after construction. Schedule first two public meetings. (March) Review draft plats before submitting hard copies. Finalizing planning report edits. Review 30% plans and exhibits for the public meetings in May. (February) Finalize project plan, review draft plats, finalize planning report, continue working toward 30%

Estimated Cost @ Completion:	\$11,400,000.00
Planning Activities:	Complete
Design Activities:	In-progress/End 4th Q 2014
Real Estate Activities:	In-progress/End 3rd Q 2014
Bid Phase Activities:	TBD
Construction Activities:	Start 1st Q 2017/End 1st Q 2019

Project Number:	671-05-707
Project Title:	Brentwood Place
Program Category:	STORM WATER
Program Title:	Storm Water - Flood Control (0120)
Fund/Center:	2701/0035800
Project Mgr:	Tom Purvis
Project Mgr Phone:	704-336-3660
Consultant:	THE ISAACS GROUP

Project Summary:

The project involves analysis of existing conditions to determine portions of the storm drainage system needing improvement, planning analysis of improvement alternatives, and design and construction of needed improvements. The project area covers about 176 acres, and is bound to the south and west by Remount Road, to the east by Barringer Drive, and to the north by Wilkinson Boulevard.



Vicinity Map

	and Real Estate throughout negotiations. Continuing to work with the utilities.
	May 2012: Work with consultant toward next Design submittal and permitting. Continue to work with the Consultant and Real Estate throughout negotiations. Continuing to work with the utilities.
th	April 2012: Work with consultant toward next Design submittal. Continue to work with the Consultant and Real Estate hroughout negotiations. Continuing to work with utilities. Obtained executed rail road agreement and processed with Contracts.

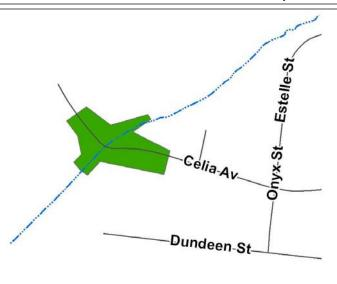
Cost & Schedule Commitments:

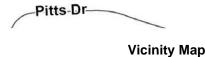
Estimated Cost @ Completion:	\$13,300,000.00
Planning Activities:	Complete
Design Activities:	In-progress/End 4th Q 2012
Real Estate Activities:	In-progress/End 3rd Q 2012
Bid Phase Activities:	TBD
Construction Activities:	Start 1st Q 2015/End 1st Q 2017

Project Number:	671-08-005
Project Title:	Celia Ave Culvert
Program Category:	STORM WATER
Program Title:	Storm Water - Flood Control (0120)
Fund/Center:	2701/0035800
Project Mgr:	Jennifer Barker
Project Mgr Phone:	704-432-0963
Consultant:	ARMSTRONG GLEN, P.C.

Project Summary:

This project will consist of improving a culvert at Celia Ave. This work was originally part of the Washington Heights NIP, but was removed. The initial path forward for this project was for CSWS to obtain all necessary easements, but due to project changes additional design options are being evaluated.





Project Update: Look Ahead:	Begin design scope/fee/schedule negotiations.
Current Status:	May 2012: A final design option has been selected. The feasibility study is complete. The design scope is being finalized.
Last Month:	April 2012: The City and the design engineer are reviewing the culvert improvement alternatives. A final design option will be selected with input from Charlotte-Mecklenburg Utilities.

Cost & Schedule Commitments:

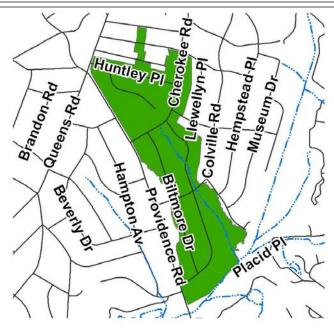
Estimated Cost @ Completion:\$0.00Planning Activities:In-progress/End 3rd Q 2012Design Activities:Start 3rd Q 2012/End 1st Q 2014Real Estate Activities:TBDBid Phase Activities:TBDConstruction Activities:TBD

May 26, 2012

Project Number:	671-03-703
Project Title:	Cherokee/ Scotland Flood Control
Program Category:	STORM WATER
Program Title:	Storm Water - Flood Control (0120)
Fund/Center:	2701/0035800
Project Mgr:	Jackie Bray
Project Mgr Phone:	704-336-6770
Consultant:	DEWBERRY AND DAVIS, INC.

Project Summary:

The project will improve the storm drainage infrastructure in order to reduce flooding of streets, properties and structures. In addition, streams will be stabilized and/or restored in order to provide a more natural, stable stream system throughout the area. The project area is roughly bounded by Middleton Avenue to the north, Providence Road to the west, Cherokee Road to the east and Biltmore Avenue to the south.



Vicinity Map

Project Update: Look Ahead:	July: Continue working with Real Estate Department.
Current Status:	June: Real Estate negotiations should be coming to an end and final offers made before condemnations occur.
Last Month:	May: Continue to negotiate with property owners.

Estimated Cost @ Completion:	\$9,700,000.00
Planning Activities:	Complete
Design Activities:	In-progress/End 1st Q 2013
Real Estate Activities:	In-progress/End 4th Q 2012
Bid Phase Activities:	TBD
Construction Activities:	Start 4th Q 2014/End 4th Q 2016

May 26, 2012

671-04-710
Conway / Briabend Storm Drainage CIP
STORM WATER
Storm Water - Flood Control (0120)
2701/0035800
Jennifer Barker
704-432-0963
US INFRASTRUCTURE OF CAROLINA, INC.

Project Summary:

Repair existing culverts, storm drainage and channel systems to reduce house and street flooding within the area bounded by Scaleybark Road, South Boulevard, and Woodlawn Road.



Vicinity Map

Project Update: Look Ahead:	Complete construction.
Current Status:	May 2012: The contractor is addressing punch list items.
Last Month:	April 2012: Construction is 95% complete.
Cost & Schedule Co	ommitments:

Estimated Cost @ Completion: \$7,000,000.00 Planning Activities: Complete Design Activities: Complete Bid Phase Activities: Complete Construction Activities: In-progress/End 4th Q 2012

Project Number:671-01-004Project Title:Eastburn Storm Water CIPProgram Category:STORM WATERProgram Title:Storm Water - Flood Control (0120)Fund/Center:2701/0035800Project Mgr:Matthew AndersonProject Mgr Phone:704-336-7923Consultant:CAMP DRESSER & MCKEE

Project Summary:

The project area covers about 450 acres, and includes neighborhoods along Park Rd, Park South Rd, Fairview Rd and Sharon Rd. The project will improve the drainage infrastructure in order to reduce flooding of streets, properties and structures.



Vicinity Map

Project Update:	
Look Ahead:	Manufacture of arch culvert, delivery and then installation at Glenkirk to be completed. Followed by work in Park South and at J A Jones area of the project.
Current Status:	May /12: Other side of Glenkirk arch culvert has been delivered and placed. J A Jones drainage systems installation is undeway. As of May 1 invoice approved 5/9/12 project is approximately 33.39% complete with time frame for the construction phase is 47.88% expended.
Last Month:	April /12: Other side at Glenkirk is being prepared for arch culvert delivery and installation beginning of May. J A Jones area has drainage systems installations ahve begun. As of April 1 invoice approved 4/13/12 project is approximately 29.36% complete with time frame for the construction phase is 43.33% expended. March /12: Woodwardia drainage installation is complete, Parkstone drainage installation complete. CMU work along Woodwardia and Parkstone that was being coordiated with Blythe to perform has been deleted from the project due to cost and construction contract

Estimated Cost @ Completion: \$8,800,000.00 Planning Activities: Complete Design Activities: Complete Bid Phase Activities: Complete Construction Activities: In-progress/End 3rd Q 2013

Project Number:	671-04-700
Project Title:	Edgewater/Rosecrest SDI
Program Category:	STORM WATER
Program Title:	Storm Water - Flood Control (0120)
Fund/Center:	2701/0035800
Project Mgr:	Greg Cole
Project Mgr Phone:	704-336-4647
Consultant:	US INFRASTRUCTURE OF CAROLINA, INC.

Project Summary:

Improve storm drainage system to reduce flooding of streets and property. Area is bounded by Emerywood & Archdale to the north, Norfolk Southern RR to the west, Starbrook Dr. to the south, and Little Sugar Creek to the east.



Vicinity Map

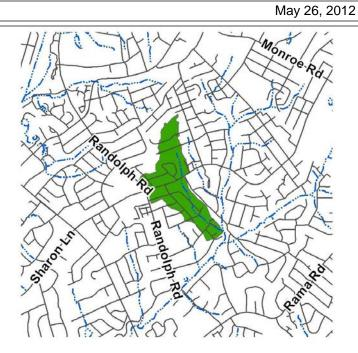
Project Update:	
Look Ahead:	June - Existing conditions study
Current Status:	5/24/2012 - Find utility video contractor to video pipes, continue working on existing conditions calcs.
Current Status.	5/24/2012 - Find duinty video contractor to video pipes, continue working on existing conditions cales.
Last Month:	May 2012 - Provide USI with comments on survey submital. Start Existing Condition analysis April 2012 - Review Survey submittal, meet in the field to go over. (March) USI submitted the Survey Submittal and team began review. USI revised the Downstream Analysis. (February) Resume planning - field survey, check downstream analysis (November/December) Proceed with planning. (October/November) Finish scoping and negotiating the remainder of
	the planning and design fees. Review the downstrean analysis. The project plan will be submitted to management once

Estimated Cost @ Completion: \$0.00 Planning Activities: In-progress/End 1st Q 2014 Design Activities: TBD Real Estate Activities: TBD Bid Phase Activities: TBD Construction Activities: TBD

Project Number:	671-04-713
Project Title:	Gaynor SWCIP
Program Category:	STORM WATER
Program Title:	Storm Water - Flood Control (0120)
Fund/Center:	2701/0035800
Project Mgr:	Corky Botkin
Project Mgr Phone:	704-432-5536
Consultant:	ARMSTRONG GLEN, P.C.

Project Summary:

The project involves planning, design & construction of improvements needed to address drainage issues in the Cotswold neighborhood (includes portions of Randolph Park neighborhood among others). The project limits include Gaynor. Wonderwood Dr., Hardwick Rd, Colwick Rd., Bertonley Av., Whitby Ln., and Addison Dr bound the Gaynor area.



Vicinity Map

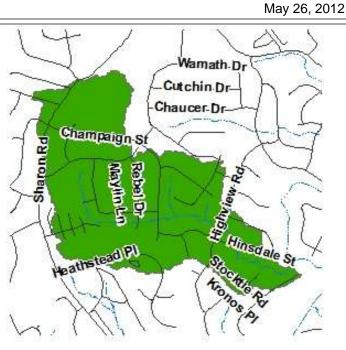
Project Update: Look Ahead:	Continue Real Estate phase
Current Status:	Project started Real Estate in May
Last Month:	Real Estate public meeting planned for May 1st. April 2012 - Real Estate currently processing request for services. Real Estate kick-off meeting is scheduled.

Estimated Cost @ Completion:	\$8,500,000.00
Planning Activities:	Complete
Design Activities:	In-progress/End 2nd Q 2013
Real Estate Activities:	In-progress/End 1st Q 2013
Bid Phase Activities:	TBD
Construction Activities:	Start 2nd Q 2015/End 2nd Q 2017

Project Number:	671-12-015
Project Title:	Hinsdale-Tinkerbell SDIP
Program Category:	STORM WATER
Program Title:	Storm Water - Flood Control (0120)
Fund/Center:	2701/0035800
Project Mgr:	Greg Cole
Project Mgr Phone:	704-336-4647
Consultant:	ARMSTRONG GLEN, P.C.

Project Summary:

Storm Water improvements to reduce flooding. The drainage area is approximately 238 acres and is bordered by Sharon Road to the west; Heathstead Place and Stocktie Road to the south; McMullen Creek to the east; and Tinkerbell Lane, Markworth Avenue, and Champaign Street to the north.



Vicinity Map

Project Update:	
Look Ahead:	Form project team and obtain approval to initiate work.
Current Status:	March 2012: New project just starting.

Last Month:

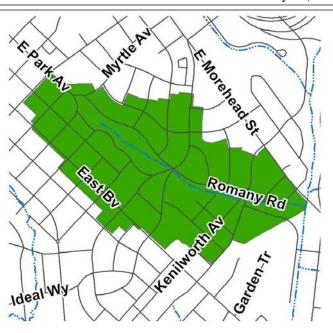
Cost & Schedule Commitments:

Estimated Cost @ Completion: \$0.00 Planning Activities: TBD Design Activities: TBD Real Estate Activities: TBD Bid Phase Activities: TBD Construction Activities: TBD

Project Number:	671-11-016
Project Title:	Kenilworth / Romany SDIP
Program Category:	STORM WATER
Program Title:	Storm Water - Flood Control (0120)
Fund/Center:	2701/0035800
Project Mgr:	David Baker
Project Mgr Phone:	704-432-5569
Consultant:	ARMSTRONG GLEN, P.C.

Project Summary:

The Kenilworth/Romany SDIP has been ranked as a high priority flood control project. This project is roughly bounded by East Boulevard to the southwest, Euclid Avenue to the northwest, Berkeley Avenue and East Morehead Street to the northeast, and upper Little Sugar Creek to the southeast. This project is within a drainage area of approximately 233 acres and the improvements may include culvert replacements, pipe system upgrades and channel improvements.



Vicinity Map

Project Update:	
Look Ahead:	Once the alternative analysis is submitted, the team will review the report and we will hold an alternative selection meeting to select the recommended alternative.
Current Status:	May 2012: The consultant is currently analyzing several improvement alternatives. Submission of the alternative analysis report was expected on 6/1/12, but will be delayed because the consultant has been directed to work on the Pressley Rd. Culvert project since the need for that project has become urgent because of the current failure of the culvert and road. The submittal is likely to be delayed 4-6 weeks. We should still be able to meet the final planning phase end schedule set in Primavera.
Last Month:	April 2012: The consultant is analyzing several improvement alternatives and will submit an alternative analysis report for the project team to review on 6/1/12.

Cost & Schedule Commitments:

Estimated Cost @ Completion:\$0.00Planning Activities:In-progress/End 2nd Q 2013Design Activities:TBDReal Estate Activities:TBDBid Phase Activities:TBDConstruction Activities:TBD

Project Number:	671-06-008
Project Title:	Louise Ave CIP
Program Category:	STORM WATER
Program Title:	Storm Water - Flood Control (0120)
Fund/Center:	2701/0035800
Project Mgr:	Danee McGee
Project Mgr Phone:	704-336-4102
Consultant:	US INFRASTRUCTURE OF CAROLINA, INC.

Project Summary:

The project area covers about 447 acres. The project area is roughly bounded by Seigle Avenue to the north, Central Avenue to the west, Parkwood to the east, and The Plaza to the south. The project will analyze both channel and pipe systems. Channel conditions will be assessed to determine areas suitable for stream restoration, wetland enhancement, and/or mitigation credit.



Vicinity Map

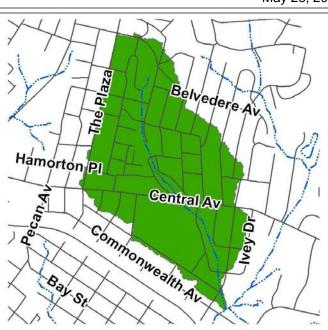
Project Update: Look Ahead:	Discussions regarding utility relocation and coordination with CSX railroad for the construction agreements is taking place.
Current Status:	May 2012: The easement on CMS property was approved. Final edits have been sent to CSX Railroad for the construction contract. Waiting on approvals so that Bid Phase can be restarted.
Last Month:	April 2012: The easement on CMS property was approved. Final edits have been sent to CSX Railroad for the construction contract. Waiting on approvals so that Bid Phase can be restarted.

Estimated Cost @ Completion:	\$14,200,000.00
Planning Activities:	Complete
Design Activities:	In-progress/End 2nd Q 2012
Real Estate Activities:	Complete
Bid Phase Activities:	In-progress/End 2nd Q 2012
Construction Activities:	TBD

Project Number:	671-10-011
Project Title:	Lyon Court SDIP
Program Category:	STORM WATER
Program Title:	Storm Water - Flood Control (0120)
Fund/Center:	2701/0035800
Project Mgr:	William Harris
Project Mgr Phone:	704-353-1147
Consultant:	US INFRASTRUCTURE OF CAROLINA, INC.

Project Summary:

Lyon Court is located between The Plaza, Belvedere Avenue, Morningside Drive, and McClintock Road. The purpose of the project is to reduce structural and roadway flooding along with reducing stream erosion.



Vicinity Map

Project Update:	
Look Ahead:	May 2012: Answer and IPDS questions from management. Continue to work with the consultant/residents during the design phase.
Current Status:	April 2012: The design phase NTP was issued on 04-10-2012 (continue to work with the consultant during the design phase). Draft CC#1 was submitted on 4-24-2012.
Last Month:	March 2012: The third round of fees have been reviewed. The NTP design should be sent on April 2nd. Project team is confident that the design phase will start a few weeks late and a change control will not be needed (starting w/in 60 days of current target). February 2012: Work with the consultant on the design fees and issue NTP for the design phase. Project team is confident that the design phase will start a few weeks late a few weeks late and a change control will not be needed (starting w/in 60 days of current target). January 2012: Hold the second public meeting (early Jan.) and work

Estimated Cost @ Completion: \$0.00 Planning Activities: Complete Design Activities: In-progress/End 4th Q 2014 Real Estate Activities: TBD Bid Phase Activities: TBD Construction Activities: TBD

Project Number:	671-05-708	
Project Title:	McAlway/ Churchill Storm Water Improvements	
Program Category:	STORM WATER	
Program Title:	Storm Water - Flood Control (0120)	
Fund/Center:	2701/0035800	
Project Mgr:	David Baker	
Project Mgr Phone:	704-432-5569	
Consultant:	PB AMERICAS, INC.	

Project Summary:

The project will improve the storm drainage infrastructure in order to reduce flooding of streets, properties, and structures. Streams will be stabilized and/or restored to provide a more natural, stable stream system. The project boundaries are roughly Meadowbrook Road and North Wendover Road to the north, McAlway Road to the east and south, and Randolph Road and Sedgewood Circle to the west.



Vicinity Map

Project Update: Look Ahead:	The deadline for the 70% design submission is 6/8/2012. After review of the 70% design submittal, the consultant will make changes relevant to easement acquisition and permitting. Then they will generate plats for all properties we are requesting easments from.
Current Status:	May 2012: Status unchanged. The consultant is working on the 70% design submission due 6/8/2012. I am coordinating with Real Estate as needed during the early real estate phase. The three total takes essential to the project have been acquired as part of the early real estate phase.
Last Month:	April 2012: Status unchanged. The consultant is working on the 70% design submission due 6/8/2012. I am coordinating with Real Estate as needed during the early real estate phase.

Estimated Cost @ Completion:	\$9,000,000.00
Planning Activities:	Complete
Design Activities:	In-progress/End 2nd Q 2014
Real Estate Activities:	In-progress/End 1st Q 2014
Bid Phase Activities:	TBD
Construction Activities:	Start 1st Q 2016/End 1st Q 2018

Project Number:	671-11-005
Project Title:	Meadowridge SWCIP
Program Category:	STORM WATER
Program Title:	Storm Water - Flood Control (0120)
Fund/Center:	2701/0035943
Project Mgr:	Danee McGee
Project Mgr Phone:	704-336-4102
Consultant:	W. K. DICKSON & CO., INC.

Project Summary:

This project will involve making flood control improvements in the project area which is just north of the Carmel Road / Pineville-Matthews Road Intersection, primarily to the west of Carmel Road along Meadowridge Drive.



Vicinity Map

Project Update: Look Ahead:	Alternative Analysis started 1st quarter 2012. Will be complete by Second Quarter 2012
Current Status:	May 2012: Public meeting was held in May and we are working on Scoping Design and finalizing the planning report
Last Month:	April 2012: Preparing for the public meeting expected to be held on May 10th. This will be the preferred design alt meeting.

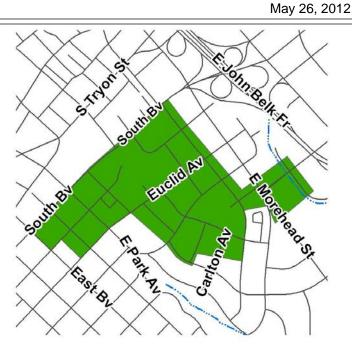
Cost & Schedule Commitments:

Estimated Cost @ Completion: \$0.00 Planning Activities: In-progress/End 1st Q 2013 Design Activities: TBD Real Estate Activities: TBD Bid Phase Activities: TBD Construction Activities: TBD

Project Number:	671-00-014	
Project Title:	Myrtle / Morehead Storm Drainage Improvements	
Program Category:	STORM WATER	
Program Title:	Storm Water - Flood Control (0120)	
Fund/Center:	2701/0035800	
Project Mgr:	Kate Labadorf	
Project Mgr Phone:	704-336-3653	
Consultant:	WOOLPERT LLP	

Project Summary:

The Myrtle/Morehead Project is roughly bounded by South Boulevard to the west, John Belk Freeway to the north, and East Park Avenue to the southeast. This project is within a drainage area of approximately 230 acres and the improvements will include realigning and upsizing the existing pipe system, adding additional pipes and inlets to capture street drainage, and abandoning sections of existing system located under buildings.



Vicinity Map

Project Update: Look Ahead:	4th Quarter 2012 - Begin Easement Acquisition
Current Status:	May 2012: Preliminary Design Comments provided to Consultant. Utility walk held. Consultant working on plan revisions.
Last Month:	April 2012: Wrapping up review of Preliminary Design plans and discussing comments with consultant.

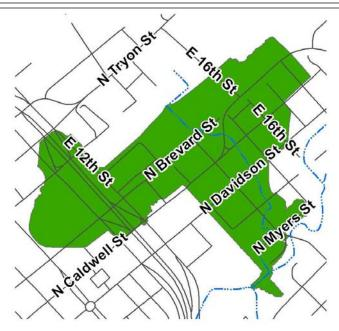
Cost & Schedule Commitments:

Estimated Cost @ Completion: \$22,500,000.00 Planning Activities: Complete Design Activities: In-progress/End 4th Q 2013 Real Estate Activities: TBD Bid Phase Activities: TBD Construction Activities: Start 4th Q 2014/End 3rd Q 2016

671-10-016
Parkwood Ph 1 Storm Drainage Improvements
STORM WATER
Storm Water - Flood Control (0120)
2701/0035800
David Perry
704-336-4202
RS&H ARCHITECTS-ENGINEERS-PLANNERS, INC.

Project Summary:

This Storm Water Services Capital Improvement Project will address flooding issues in the area defined as follows: An area roughly bounded by the railroad tracks that run parallel to North Tryon Street (between North Tryon and Brevard) on the northwest, I-277/Brookshire Freeway on the southwest, Little Sugar Creek (or N. Myers Street) on the southeast, and E. 18th Street on the northeast.



Vicinity Map

Project Update: Look Ahead:	May 2012: Real estate easement plats in August, 70% plan submittal in October.
Current Status:	May 2012: Real estate plats being developed. Design continues.
Last Month:	April 2012: 30% construction plans received and under review. Design continues. Executed contract amendment copy received.

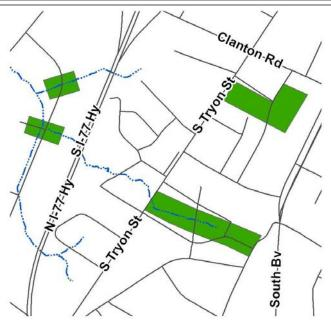
Cost & Schedule Commitments:

Estimated Cost @ Completion: \$13,100,000.00 Planning Activities: Complete Design Activities: In-progress/End 4th Q 2013 Real Estate Activities: TBD Bid Phase Activities: TBD Construction Activities: Start 1st Q 2016/End 1st Q 2018

Project Number:	671-04-701
Project Title:	Peterson Drive SDI
Program Category:	STORM WATER
Program Title:	Storm Water - Flood Control (0120)
Fund/Center:	2701/0035800
Project Mgr:	Chad Nussman
Project Mgr Phone:	704-336-5676
Consultant:	US INFRASTRUCTURE OF CAROLINA, INC.

Project Summary:

Improve storm drainage system to reduce flooding of streets and property. Area is bounded by Freeland Ln and W. Cama to the north, Stuart Andrew Blvd. to the west, Yancey to the south, and South Blvd to the east.



Vicinity Map

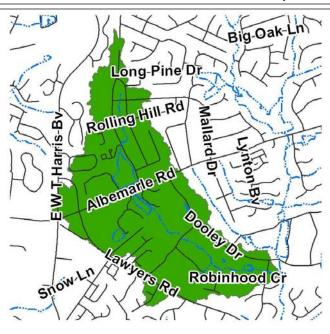
multiple Property Owner
hit by the 2nd week in May
d multiple Property Owner e project in order to provide
eering Team leader on s discussed so that RE
a NIP is done with
he in a

Estimated Cost @ Completion: \$6,900,000.00 Planning Activities: Complete Design Activities: In-progress/End 4th Q 2012 Real Estate Activities: In-progress/End 1st Q 2013 Bid Phase Activities: TBD Construction Activities: Start 1st Q 2015/End 1st Q 2016

Project Number: 671-04-712 Project Title: Robinhood / Dooley SWCIP Program Category: STORM WATER Program Title: Storm Water - Flood Control (0120) Fund/Center: 2701/0035800 Project Mgr: Monica Kruckow Project Mgr Phone: 704-336-4722 Consultant: KIMLEY-HORN AND ASSOCIATES, INC.

Project Summary:

The project involves planning, design and construction of drainage improvements as needed to address flooding and erosion issue in the project area. The project area covers about 440 acres the east of W.T. Harris Boulevard, both north & south of Albermarle, roughly bounded by W.T. Harris to the northwest, Woodbridge Road to the northeast, Dooley Drive to the southeast, and Lawyers Road to the southwest.



Vicinity Map

Project Update: Look Ahead:	Go into the Bid Phase
Current Status:	May 2012: Working on getting sign-off on plans. Once all signatures are obtained I will work with the consultant to get the final sealed plans and go into the Bid Phase.
Last Month:	April 2012: 99% plan comments were given to consultant and they are working to address the comments. City is still working with consultant, Real Estate, and Property Owners thru acquisition negotiations.

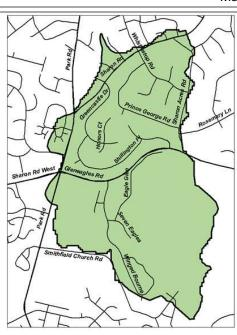
Cost & Schedule Commitments:

Estimated Cost @ Completion:	\$8,500,000.00
Planning Activities:	Complete
Design Activities:	In-progress/End 2nd Q 2012
Real Estate Activities:	Complete
Bid Phase Activities:	Start 2nd Q 2012/End 4th Q 2012
Construction Activities:	Start 4th Q 2014/End 4th Q 2016

Project Number:	671-01-007
Project Title:	Shillington Storm Water CIP
Program Category:	STORM WATER
Program Title:	Storm Water - Flood Control (0120)
Fund/Center:	2701/0035800
Project Mgr:	Doug Lozner
Project Mgr Phone:	704-432-0964
Consultant:	POST, BUCKLEY, SCHUH & JERNIGAN, INC.

Project Summary:

The project area is roughly bound by Park Rd. to the east, Sharon Rd. to the north, Sharon Acres Rd. to the east and includes parts of the Quail Hollow Country Club. The project will improve storm drainage infrastructure to reduce flooding of streets, properties and structures.



Vicinity Map

Project Update: Look Ahead:	NTP for construction estimated for 5/7/12
Current Status:	April 2012- NTP for construction to be issued for 5/7/12
Last Month:	February 2012- Conducted pre-construction meeting on January 18th; NTP estimated to be 3/5/12 January 2012- Conducted pre-construction meeting on January 18th; NTP estimated to be 3/5/12 December 2011- Contract was awarded by Council on November 28; currently waiting for signed contract and plan sets for inspection staff and contractor. October 2011 - Project is in bid phase; bid opening set for October 27th. September 2011 - Project is in bid phase & advertised. Change control #6 Notice 2 re-setting BSC date is finalized & signed. July 2011 - Project was
Cost & Schedule Co Estimate	ommitments: d Cost @ Completion: \$5,700,000.00

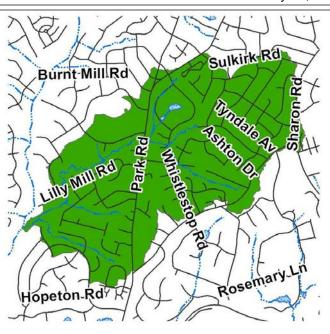
Planning Activities:CompleteDesign Activities:CompleteReal Estate Activities:CompleteBid Phase Activities:CompleteConstruction Activities:In-progress/End 3rd Q 2014

Page 106

Project Number:671-11-001Project Title:Sunnyvale-Chandworth SWCIPProgram Category:STORM WATERProgram Title:Storm Water - Flood Control (0120)Fund/Center:2701/0035800Project Mgr:Jackie BrayProject Mgr Phone:704-336-6770Consultant:DEWBERRY AND DAVIS, INC.

Project Summary:

This project is located in the Little Sugar Creek Watershed and is bordered by Sharon Rd to the south and East, Sulkirk Rd to the north, and Ramblewood Lane to the west. Project goals include reducing house and street flooding by improving the storm drainage system and stabilizing eroded creek banks.



Vicinity Map

Project Update: Look Ahead:	July: Scope additional work with the consultant for second Alternative if needed.
Current Status:	June: Consultant to finish work on first Alternative.
Last Month:	May: Consultant to proceed with Alternative Analysis.

Cost & Schedule Commitments:

Estimated Cost @ Completion: \$0.00 Planning Activities: In-progress/End 1st Q 2013 Design Activities: TBD Real Estate Activities: TBD Bid Phase Activities: TBD Construction Activities: TBD

Project Number:	671-12-007
Project Title:	Water Oak SDIP
Program Category:	STORM WATER
Program Title:	Storm Water - Flood Control (0120)
Fund/Center:	2701/0035800
Project Mgr:	David Perry
Project Mgr Phone:	704-336-4202
Consultant:	BARBARA H. MULKEY ENGINEERING, INC.

Project Summary:

The Water Oak SDIP is located to the east of the intersection of Randolph Road and Sharon Amity Road, and is roughly bounded by Addison Drive, Whitby Lane, and Sir Winston's Place to the west, Stafford Circle to the south, Emory Lane and Walker Road to the east and Hartness Avenue to the north. This project area is within a drainage area of approximately 115 acres and the improvements may include culvert replacements, pipe system upgrades and channel improvements.



Vicinity Map

Project Update: Look Ahead:	May 2012: Survey submittal.
Current Status:	May 2012: Notice to Proceed on full Planning services given 4/27/2012, ground survey underway.
Last Month:	April 2012: Negotiations on full Planning services continue.

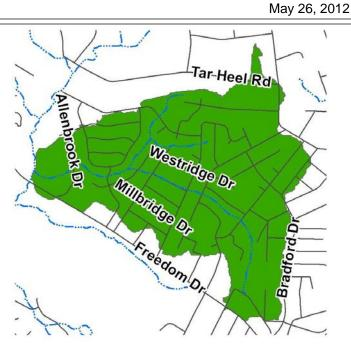
Cost & Schedule Commitments:

Estimated Cost @ Completion: \$0.00 Planning Activities: In-progress/End 1st Q 2014 Design Activities: TBD Real Estate Activities: TBD Bid Phase Activities: TBD Construction Activities: TBD

Project Number:	671-09-005
Project Title:	Westridge/ Allenbrook Drainage / Stream Restoration
Program Category:	STORM WATER
Program Title:	Storm Water - Flood Control (0120)
Fund/Center:	2701/0035800
Project Mgr:	Jackie Bray
Project Mgr Phone:	704-336-6770
Consultant:	HDR ENGINEERING, INC. OF THE CAROLINAS

Project Summary:

This project encompasses an approximately 390-acre area bordered on the north by the railroad tracks south of Tarheel Road, on the east by Bradford Drive, on the south by Freedom Drive, and on the west by Allenbrook Drive. The Allenbrook portion of the project will involve restoration improvements to the stream that runs from Allenbrook Drive to the Paw Creek floodway. The need for this project was identified from customer service complaints of house (finished floor) and road flooding, and of stream erosion.



Vicinity Map

Project Update: Look Ahead:	July: Contract gets executed.
Current Status:	June: Award contract to lowest responsible bidder.
Last Month:	May: Attend Bid opening meeting.

Cost & Schedule Commitments:

Estimated Cost @ Completion: \$8,000,000.00 Planning Activities: Complete Design Activities: Complete Real Estate Activities: Complete Bid Phase Activities: In-progress/End 3rd Q 2012 Construction Activities: Start 2nd Q 2013/End 4th Q 2014

Project Number:	671-05-709
Project Title:	Wiseman SDI
Program Category:	STORM WATER
Program Title:	Storm Water - Flood Control (0120)
Fund/Center:	2701/0035800
Project Mgr:	Monica Kruckow
Project Mgr Phone:	704-336-4722
Consultant:	W. K. DICKSON & CO., INC.

Project Summary:

The project area covers about 165 acres, which will be analyzed for storm drainage improvements. The project area is roughly bounded by W.T. Harris Blvd. to the north, Idlewild Road to the west, Barncliff Road to the east, and Braewick Place to the south.



Vicinity Map

Project Update: Look Ahead:	Continue the Design and Real Estate Phases. Work with the consultant and Real Estate thru Easement Acquisition/Negotiations.
Current Status:	May 2012: 90% plans are being reviewed by the City. Once all comments have been recieved and they have been compiled, they will be given to consultant. Working with consultant and Real Estate thru easement acquisition/negotiations.
Last Month:	April 2012: 90% plans to be submitted at the end of April. Once recieved they will be reviewed and comments will be given to consultant once compiled. Working with consultant and Real Estate thru easement acquisition/negotiations.

Estimated Cost @ Completion:	\$7,200,000.00
Planning Activities:	Complete
Design Activities:	In-progress/End 4th Q 2012
Real Estate Activities:	In-progress/End 4th Q 2012
Bid Phase Activities:	TBD
Construction Activities:	Start 4th Q 2014/End 4th Q 2016

Project Number:	671-10-014
Project Title:	Cedars East Storm Drainage Improvements
Program Category:	STORM WATER
Program Title:	Storm Water - Minor Capital Improvements (35943)
Fund/Center:	2701/0035800
Project Mgr:	Matthew Anderson
Project Mgr Phone:	704-336-7923
Consultant:	STV / RALPH WHITEHEAD ASSOCIATES, INC.

Project Summary:

The purpose of the project is to reduce structural flooding of the Idlewild Apartments and downstream at Eaglecrest Road.



Vicinity Map

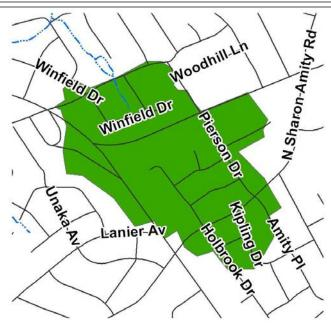
Project Update:	
Look Ahead:	Upcoming events include selection of a preferred alternate, submittal of alternate report and a public meeting to present the alternate.
Current Status:	May 2012 - Benefit Costs metrics for CIP have been run and submitted to management for decision on alternatives. M-Team patchwork has been decided to pursue waiting on direction for overall project before starting plats.
Last Month:	April 2012 - Benefit Costs metrics for CIP have been run and submitted to management for decision on alternatives.
Last wonth:	M-Team patchwork has been decided to pursue waiting on direction for overall project before starting plats. March 2012 - Regarding additional parcel and its feasbility to be used as a detention for the project. Parks and Recreation has not indicated they are interested in taking ownership of any lands in this area. Attenuation alternates are not promising as a result. Costs for the pipe ugrades for the minor CIP are still very high and other options to reduce costs are being

Estimated Cost @ Completion: \$0.00 Planning Activities: In-progress/End 2nd Q 2012 Design Activities: TBD Real Estate Activities: TBD Bid Phase Activities: TBD Construction Activities: TBD

Project Number:	671-12-003
Project Title:	Greenhaven / Pierson Drive Storm Drainage Improvement
Program Category:	STORM WATER
Program Title:	Storm Water - Minor Capital Improvements (35943)
Fund/Center:	2701/0035943
Project Mgr:	Harold Smith
Project Mgr Phone:	704-432-5532
Consultant:	Consultant Not Required

Project Summary:

The Greenhaven Lane-Pierson Drive project is a flood control project located between Pierson Drive and Winfield drive. There have been several reports of flooding of property owner due to the existing channels and pipes being undersized. The watershed to be studied covers 119 acres.



Vicinity Map

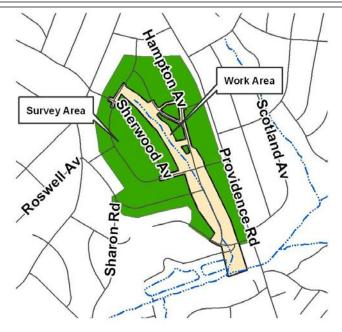
Project Update: Look Ahead:	Complete scoping & issue NTP for project; complete project plan after NTP
Current Status:	May: Currently scoping plannng phase; after scope & fees approved will issue NTP for project.
Last Month:	April: Currently scoping plannng phase; after scope & fees approved will issue NTP for project. February 2012: Complete scoping & issue NTP for project.

Estimated Cost @ Completion:	\$0.00
Planning Activities:	TBD
Design Activities:	TBD
Real Estate Activities:	TBD
Bid Phase Activities:	TBD
Construction Activities:	TBD

Project Number:	671-10-015
Project Title:	Hampton Storm Drainage CIP
Program Category:	STORM WATER
Program Title:	Storm Water - Minor Capital Improvements (35943)
Fund/Center:	2701/0035800
Project Mgr:	Danee McGee
Project Mgr Phone:	704-336-4102
Consultant:	Primary Consultant Not Determined

Project Summary:

The project area covers approximately 123 acres and includes neighborhoods to the east of Queens Road, north of Hanson Drive, south of Oxford Place and west of Providence Road. The project will analyze both channels and pipe systems. Channel conditions will be assessed to determine areas suitable for stream enhancement. Stream restoration improvements may be made on suitable channel sections to reduce erosion. Improvements may include culvert replacements, pipe system upgrades and channel improvements. The boundaries of the project area are Sharon Road to the southwest, Hampton Avenue to the northeast and Malvern Road to the southeast.



Vicinity Map

Project Update: Look Ahead:	Present the preferred alternative at public meeting to the neighborhood.
Current Status:	May 2012: We have spent time looking for a more cost effective alternative. Once the eteam leader is comfortable with our choice we will have the public meeting.
Last Month:	April 2012: Preparing for a Public Meeting which will be in May. We are looking at a more cost effective preferred alternative.

Estimated Cost @ Completion:	\$0.00
Planning Activities:	In-progress/End 3rd Q 2012
Design Activities:	TBD
Real Estate Activities:	TBD
Bid Phase Activities:	TBD
Construction Activities:	TBD

May 26, 2012

Project Number:	671-11-003
Froject Number.	071-11-005
Project Title:	Hill Street Minor SDI
Program Category:	STORM WATER
Program Title:	Storm Water - Minor Capital Improvements (35943)
Fund/Center:	2701/0035943
Project Mgr:	Danee McGee
Project Mgr Phone:	704-336-4102
Consultant:	WETHERILL ENGINEERING, INC.

Project Summary:

This project is located near Hill and Cedar Streets, and is due west of Uptown Charlotte. The goal is to repair a known failing storm drainage system.



Vicinity Map

Project Update: Look Ahead:	2nd quarter 2012 will have a planning NTP.
Current Status:	May 2012- We should have a survey NTP and Existing Conditions NTP in June.
Last Month:	April 2012- We have started working with the new consultant regarding fee/scope submittal and reviews. We have re-started planing (first quarter of 2012). Currently approving fees and working on finalizing survey.

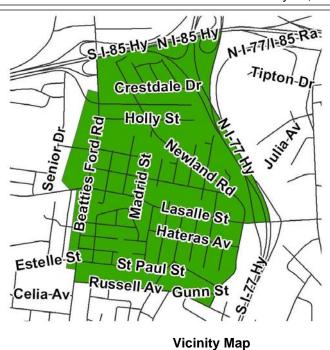
Cost & Schedule Commitments:

Estimated Cost @ Completion: \$0.00 Planning Activities: In-progress/End 1st Q 2014 Design Activities: TBD Real Estate Activities: TBD Bid Phase Activities: TBD Construction Activities: TBD

Project Number:	671-12-004
Project Title:	Lincoln Heights SDIP
Program Category:	STORM WATER
Program Title:	Storm Water - Minor Capital Improvements (35943)
Fund/Center:	2701/0035943
Project Mgr:	Steven McCraney
Project Mgr Phone:	704-432-0967
Consultant:	Consultant Not Required

Project Summary:

Project is located within the Lincoln Heights Neighborhood. Project limits are bounded by Interstate 85 to the North, Interstate 77 to the East, Russell Avenue to the South, and Beatties Ford Road to the West. Improvements to the existing infrastructure are needed to prevent flooding and spread issues.



 Project Update:
 Look Ahead:
 Complete scoping & issue NTP for project; complete project plan after NTP

 Current Status:
 May: Currently scoping plannng phase; after scope & fees approved will issue NTP for project.

 Last Month:
 April: Currently scoping plannng phase; after scope & fees approved will issue NTP for project. February: Complete scoping & issue NTP for project.

Cost & Schedule Commitments:

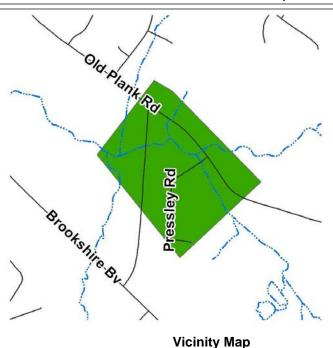
Estimated Cost @ Completion: \$0.00 Planning Activities: TBD Design Activities: TBD Real Estate Activities: TBD Bid Phase Activities: TBD Construction Activities: TBD

May 26, 2012

Culvert Replacements
TER
r - Minor Capital Improvements (35943)
43
nan
76
Not Required

Project Summary:

This project involves replacement of two failing culverts beneath Pressley Road (off Old Plank Road). The street is a cul-de-sac, so the few residents on the street would not have access to or from their property if the road were to be closed as a result of either culvert collapsing.



 Project Update:
 Look Ahead:
 Expedite Planning and Design Phases of the project to repair the culvert as soon as possible since the road already has holes in it.

 Current Status:
 April 2012 - Consultant analyzing alternatives.

 Last Month:
 March 2012 - Existing Conditions Report was submitted on March 13, 2012. Review was expedited by project team, and alternatives meeting held with consultant on March 22. Alternatives selected and consultant working to submit fees for additional survey as required to complete alternatives analysis. February 2012 - Planning Phase was recently initiated and will continue into 2nd quarter January 2012 - NTP for Planning was provided to the consultant on January 18, 2012 December 2011 - Negotiating Planning Scope and Fees.

Cost & Schedule Commitments:

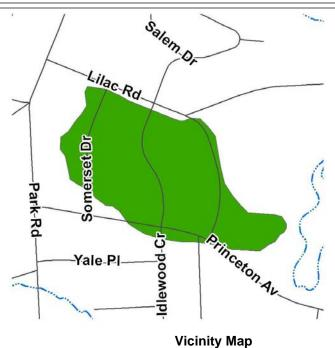
Estimated Cost @ Completion: \$0.00 Planning Activities: In-progress/End 1st Q 2013 Design Activities: TBD Real Estate Activities: TBD Bid Phase Activities: TBD Construction Activities: TBD

May 26, 2012

Project Number:	671-11-019
Project Title:	Princeton-Somerset Storm Drainage Improvements
Program Category:	STORM WATER
Program Title:	Storm Water - Minor Capital Improvements (35943)
Fund/Center:	2701/0035943
Project Mgr:	Susan Tolan
Project Mgr Phone:	704-432-0407
Consultant:	HDR ENGINEERING, INC. OF THE CAROLINAS

Project Summary:

The Princeton-Somerset Minor Storm Drainage Improvement Project covers approximately 30 acres and is located in the Upper Little Sugar Creek Drainage Basin. This project is bordered to the north by Lilac Road, to the west by Somerset Drive, to the south by Princeton Avenue, and to the east by Freedom Park. This project will address flooding and erosion in the project area.



Project Update: Look Ahead:	June 2012: Finalize Selected Alt memo with public meeting minutes and add to final Alternative Analysis report, concluding Planning Phase. Begin fee and scope negotiations with HDR for Design services.
Current Status:	May 2012: Selected Alt draft report submitted for review May 3. Public Meeting held May 24 to present to neighbors and seek comment and input on preferred design concept. Begin Design Phase fee negotiations with HDR.
Last Month:	April 2012: Preferred alternative selected in Workshop #2 March 23. Final Alt Analysis report finalized and submitted April 9; leaving a section for Selected Alt memo, due late April. Begin Public Meeting preparations; anticipate meeting to be held late May. March 2012: Consultant submitted Alt #2 Feb 29; Workshop #2 scheduled for March 23 February 2012: Final CDS report submitted Jan 31. January 2012: Held workshop on Jan 9 to discuss draft CDS review comments, choose Alt #2 for analysis. December 2011: Review on CDS draft report review is on-going,

Cost & Schedule Commitments:

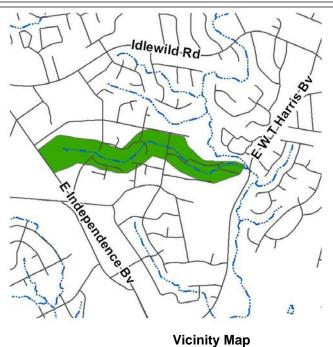
Estimated Cost @ Completion: \$0.00 Planning Activities: In-progress/End 4th Q 2012 Design Activities: TBD Real Estate Activities: TBD Bid Phase Activities: TBD Construction Activities: TBD

May 26, 2012

Project Number:	671-00-005
Project Title:	City View Stream Restoration
Program Category:	STORM WATER
Program Title:	Storm Water - Stream Restoration (0155)
Fund/Center:	2701/0035921
Project Mgr:	Chad Nussman
Project Mgr Phone:	704-336-5676
Consultant:	W. K. DICKSON & CO., INC.

Project Summary:

The entire open length of this stream will be evaluated and badly eroded sections will be repaired or restored for mitigation bank credits. Flood studies will be expanded to identify house and street flooding along the entire stream length and to determine if five large street culverts must be replaced or enlarged.



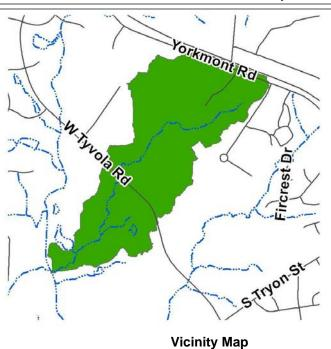
Project Update:	
Look Ahead:	Permitting being completed with IRT. Work being added within the project limits, so start of Bid delayed 3-4 months. Construction plans will be finalized and project should be submitted to Bid later in 2012.
Current Status:	April 2012: WQ team requested additional work be added within the existing project limits. Anticipate an additional 3-4 months for the design phase, and an additional easement will need to be acquired for the work. TBD Change Control to be drafted.
Last Month:	March 2012: IRT currently reviewing the Mitigation Report. Once they provide approval, the 401/404 Permit can be submitted for formal approval. February 2012: IRT currently reviewing the Mitigation Report. Once they provide approval, the 401/404 Permit can be submitted for formal approval. January 2012: IRT had questions on Stream Restoration Report so had to be revised and was finalized again by Water Quality Staff and submitted to IRT for review on 1/24/12, and 99% plans were submitted to Eteam Leader and Division Manager for review by end of January 2012.

Estimated Cost @ Completion:	\$5,000,000.00
Planning Activities:	Complete
Design Activities:	In-progress/End 3rd Q 2012
Real Estate Activities:	In-progress/End 2nd Q 2012
Bid Phase Activities:	Start 2nd Q 2012/End 4th Q 2012
Construction Activities:	Start 3rd Q 2013/End 3rd Q 2014

Project Number:	672-10-005
Project Title:	Coliseum Creek Stream Restoration
Program Category:	STORM WATER
Program Title:	Storm Water - Stream Restoration (0155)
Fund/Center:	2701/0035921
Project Mgr:	William Harris
Project Mgr Phone:	704-353-1147
Consultant:	HDR ENGINEERING, INC. OF THE CAROLINAS

Project Summary:

The project is a stream restoration project on Coliseum Creek. It is located within the Sugar Watershed in the City of Charlotte, near the intersections of West Tyvola Rd. and Yorkmont Rd. This project was identified in the SRRP ranking process as a high ranking project.



Project Update:	
Look Ahead:	May 2012: Work with the Real Estate department and the consultant to answer any questions during the real estate phase.
Current Status:	April 2012: Work with the Real Estate department and the consultant to answer any questions during the real estate phase.
Last Month:	March 2012: Work with Real Estate and the consultant to answer any questions that may arise as the real estate phase starts. February 2012: Work with Real Estate and the consultant to answer any questions that may arise as the real estate phase starts. January 2012: Work with Real Estate and the consultant to answer any questions that may arise as the real estate phase starts. December 2011: Easements have arrived and will be entered into REM. November 2011: Work with Real Estate any questions that may arise. October 2011: Work with the

Estimated Cost @ Completion: \$0.00 Planning Activities: In-progress/End 3rd Q 2012 Design Activities: In-progress/End 3rd Q 2014 Real Estate Activities: In-progress/End 3rd Q 2013 Bid Phase Activities: TBD Construction Activities: TBD

Project Number: 671-11-015 Project Title: Collins Park Branch Stream Restoration Program Category: STORM WATER Program Title: Storm Water - Stream Restoration (0155) Fund/Center: 2701/0035921 Project Mgr: Corky Botkin Project Mgr Phone: 704-432-5536 Consultant: WILDLANDS ENGINEERING INC.

Project Summary:

Collins Park Branch has been identified as a high priority stream restoration candidate through the Stream Restoration Ranking Process (SRRP). This stream extends from it's confluence with an unnamed tributary between Woodlawn Road and Montford Road in a northwest direction past South Boulevard to Old Pineville Road.



Vicinity Map

Project Update: Look Ahead:	Real Estate has been provided Plats for obtaining appraisals on three large parcels. Once the appraisals are received, Water Quality is to make a decision on whether to continue with the project or walk away.
Current Status:	Real Estate has been provided Plats for obtaining appraisals on three large parcels.
Last Month:	March 2012 - Consultant has established R/W for parcels of immediate interest along Woodlawn and is working on plats. Plats will be provided to Real Estate to order appraisals. February 2012 - Worked with Water Quality and other stakeholders to finalize easement lines. Waiting on information about Woodlawn right of way to finalize easements.

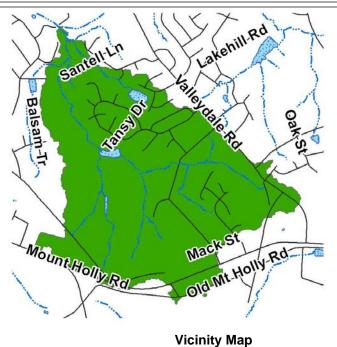
Cost & Schedule Commitments:

Estimated Cost @ Completion: \$0.00 Planning Activities: TBD Design Activities: TBD Real Estate Activities: In-progress/End 2nd Q 2013 Bid Phase Activities: TBD Construction Activities: TBD

Project Number:	671-09-015
Project Title:	Coulwood Stream Restoration
Program Category:	STORM WATER
Program Title:	Storm Water - Stream Restoration (0155)
Fund/Center:	2701/0035921
Project Mgr:	David Baker
Project Mgr Phone:	704-432-5569
Consultant:	Primary Consultant Not Determined

Project Summary:

The Coulwood Branch watershed is approximately 510 acres nestled into the northwest corner of the Mt. Holly Rd. and Valleydale Rd. intersection. The stream restoration project involves analysis of existing conditions to determine areas suitable for stream restoration and mitigation credit, analysis of restoration alternatives, as well as design and construction of recommended improvements. This project will restore, enhance, and protect approximately 4,400 If of severely eroded and degraded stream bed and generate credit for the City's mitigation bank. The project also includes pond improvements to the Colonial Pipeline pond immediately upstream of the stream restoration. The pond improvements are intended to maximize the water quality benefit of the existing pond.



Project Update:	
Look Ahead:	The Coulwood stream restoration 70% design plans are expected to be submitted in October 2012 We will finalize the preliminary design report for Colonial Pond by the end of June. We will continue to progress on our easement negotiations with Colonial Pipeline.
Current Status:	May 2012: The consultant is working on the 70% design plans. The submittal of the 70% design plans on the stream restoration is expected in October 2012. We have negotiated additional fees with the consultant regarding the Colonia Pond Preliminary Design report. This delayed the work needed to submit the final Preliminary Design report, but work on the project has restarted and we are moving towards finalizing the Preliminary Design report. We are working with Colonial Pipeline to acquire the needed easements on their property for the stream restoration and pond improvements. We are currently discussing the easement language prior to the local staff submitting the request to
Last Month:	April 2012: The consultant is working on the 70% design plans. The submittal of the 70% design plans on the stream restoration is expected in October 2012. The change control to set balanced scoredcard has been approved and sent to Mike Hoy on 4/19/12. We are still negotiating additional fees with the consultant regarding the Colonial Pond Preliminary Design report. This has delayed the work needed to submit the final Preliminary Design report. We continue to support real estate in their negotiations for easements with property owners. Quite a few of the easements

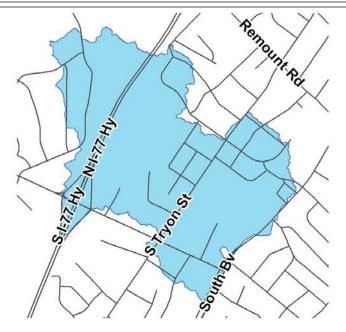
Estimated Cost @ Completion:	\$3,700,000.00
Planning Activities:	Complete
Design Activities:	In-progress/End 1st Q 2014
Real Estate Activities:	In-progress/End 2nd Q 2013
Bid Phase Activities:	TBD
Construction Activities:	Start 3rd Q 2016/End 3rd Q 2017

May 26, 2012

Project Number:	672-09-005
Project Title:	Glassy Creek Stream Restoration
Program Category:	STORM WATER
Program Title:	Storm Water - Stream Restoration (0155)
Fund/Center:	2701/0035921
Project Mgr:	Danee McGee
Project Mgr Phone:	704-336-4102
Consultant:	Primary Consultant Not Determined

Project Summary:

The Glassy Creek Stream Restoration Project is bordered by Clanton Road and Barringer Road with I-77 bisecting the channel through the middle of the project. The project will generate mitigation credits that can be used to meet Federal and State regulations that require mitigation for impacts to streams and wetlands caused by public projects. This project will improve water quality through re-vegetation and acquisition of protective easements, converting a degraded, eroding stream corridor to a stable condition and these projects support the City's objective of sustaining the quality of the environment.



Vicinity Map

Project Update: Look Ahead:	Final Design is complete. Bid Phase will start when we have the paperwork for the CMS easement.
Current Status:	May 2012- Bid phase will not start until CMS released the easement paperwork- expected to start 1st quarter of 2012 but may start during second quarter due to CMS.
Last Month:	April 2012- The Consultant has addressed review comments for the 100% Design Plans. Bid phase will not start until CMS released the easement paperwork- expected to start 1st quarter of 2012 but may start during second quarter due to CMS.

Estimated Cost @ Completion:	\$1,900,000.00
Planning Activities:	Complete
Design Activities:	In-progress/End 3rd Q 2012
Real Estate Activities:	In-progress/End 3rd Q 2012
Bid Phase Activities:	TBD
Construction Activities:	Start 4th Q 2013/End 1st Q 2014

Project Number:672-10-003Project Title:Newell Stream Restoration ProjectProgram Category:STORM WATERProgram Title:Storm Water - Stream Restoration (0155)Fund/Center:2701/0035921Project Mgr:Tom PurvisProject Mgr Phone:704-336-3660Consultant:STANTEC CONSULTING SERVICES INC.

Project Summary:

This project was identified by the Water Quality Team's SRRP as a high-ranking candidate for a stream restoration project. The watershed drainage area for the project covers approximately 235 acres and is roughly bounded by East W. T. Harris Boulevard to the north, Old Concord Road to the east, Knollwood Circle to the south, and Toby Creek to the west. The project generally consists of a network of streams that drain into Toby Creek.



Project Update: Look Ahead:	June 2012: Work with Stantec to prepare for public meeting and hold public meeting.
Current Status:	May 2012: Working with Stantec to revise Plats and Properties Exhibits. Provided final plats and easement exhibits to RE and started RE Phase.
Last Month:	April 2012: Currently working with Stantec to revise Plats and Properties Exhibits for upcoming public meeting (date TBD).

Cost & Schedule Commitments:

Estimated Cost @ Completion: \$0.00 Planning Activities: TBD Design Activities: TBD Real Estate Activities: In-progress/End 1st Q 2014 Bid Phase Activities: TBD Construction Activities: TBD

Project Number:671-11-011Project Title:Reedy Creek Stream RestorationProgram Category:STORM WATERProgram Title:Storm Water - Stream Restoration (0155)Fund/Center:2701/0035921Project Mgr:William HarrisProject Mgr Phone:704-353-1147Consultant:Primary Consultant Not Determined

Project Summary:

Reedy Creek preserve has been identified as a high priority stream restoration candidate through the Stream Restoration ranking process. It is located within the Reedy Creek Nature Preserve on the northeast side of Charlotte.



Project Update: Look Ahead:	May 2012: Work with the consultant thru the expanded feasibility phase as well as work with them to start up the real estate phase.
Current Status:	April 2012: Work with the consultant thru the expanded feasibility phase. Also work with them real estate phase starts.
Last Month:	March 2012: Project has had several changes: Converted to design-build with a new selection process. Additional length of stream will be added. Current consultant will analyze the additional length of stream. TBD change control in process. February 2012: Prepare to start the survey and real estate phase. January 2012: Meet with the County/Parks and Rec. to start the Real Estate negotiations. December 2011: Met with the regulatory agencies in the middle of Nov. and conducted the field walk. Feedback was overall positive. Recommended proceeding forward with the project. Oct.

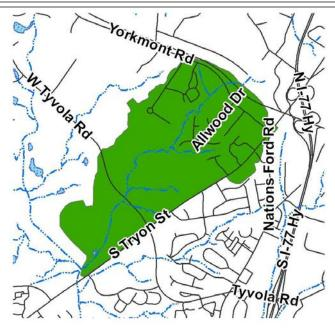
Estimated Cost @ Completion: \$0.00 Planning Activities: TBD Design Activities: TBD Real Estate Activities: TBD Bid Phase Activities: TBD

Construction Activities: TBD

Project Number:	671-11-010
Project Title:	Renaissance Park Stream Restoration
Program Category:	STORM WATER
Program Title:	Storm Water - Stream Restoration (0155)
Fund/Center:	2701/0035921
Project Mgr:	Susan Tolan
Project Mgr Phone:	704-432-0407
Consultant:	URS Corporation - North Carolina

Project Summary:

Project is being studied for its feasibility to become a stream restoration project.



Vicinity Map

Project Update:	
Look Ahead:	June 2012: URS to address draft Feasibility report comments and provide Real Estate Report on title search for select parcels.
Current Status:	May 2012: Review and return draft Feasibility report comments to consultant by May 25. Real Estate Report fees approved and NTP was issued May 25.
Last Month:	April 2012: Draft Feasibility report delivered April 20. Will negotiate fees for added Real Estate reporting scope. March 2012: Consultant on site collecting data; working on draft Feasibility report. Notified by Stream ETA that changes in scope are forthcoming. Need to include Real Estate Report (excluding maps) in Feasibility Phase. Notified consultant of changes. February 2012: Project Plan submitted February 1 for signatures. Consultant to begin Data Collection in field Feb 28-Mar 1 January 2012: Finalized fee negotiations; issue Feasibility Phase NTP January 27, 2012; craft

Estimated Cost @ Completion: \$0.00 Planning Activities: TBD Design Activities: TBD Real Estate Activities: TBD Bid Phase Activities: TBD Construction Activities: TBD

671-11-026
First Ward Storm Drainage Improvements
STORM WATER
Storm Water - Transit Projects Support
2701/0035946
David Baker
704-432-5569
US INFRASTRUCTURE OF CAROLINA, INC.

Project Summary:

This project involves analyzing existing conditions to determine portions of the storm drainage system needing improvement, planning analysis of improvement alternatives, and design and construction of needed improvements. The First Ward SDIP consists of the main storm water trunk line that starts at the intersection of East 8th Street and North Caldwell Street and discharges into a channel near the intersection of North McDowell Street and East 6th Street. This project is within a drainage area of approximately 163 acres and the improvements may include culvert replacements and pipe system upgrades.



Vicinity Map

Project Update:	
Look Ahead:	The consultant will analyze the additional improvement alternative and then the team will meet to select the proposed improvements for design. We will hold a meeting with the owners of the First Ward Place Apartments to discuss the proposed improvements and the results of our study and analysis.
Current Status:	May 2012: The transit ETA had the consultant analyze some additional information to help make a decision on the Firs Ward project. That information revealed that the light rail storm drainage improvements upstream is not going to release significant storm water storage and will have minimal impact on increasing flows downstream. Since the modeled existing flooding at 8th and Davidson has never been witnessed and because the Light Rail storm drainage improvements should not make the situation at 8th and Davidson worse, the team has decided to analyze an additiona alternative where we only replace some existing CMP storm drainage that is failing structurally. The consultant is
Last Month:	April 2012: The transit ETA had the consultant analyze some additional information to help make a decision on the Firs Ward project. That information revealed that the light rail storm drainage improvements upstream is not going to release significant storm water storage and will have minimal impact on increasing flows downstream. Since the modeled existing flooding at 8th and Davidson has never been witnessed and because the Light Rail storm drainage improvements should not make the situation at 8th and Davidson worse, the team has decided to analyze an additiona

Estimated Cost @ Completion: \$0.00

Planning Activities:In-progress/End 3rd Q 2012Design Activities:TBDReal Estate Activities:TBDBid Phase Activities:TBDConstruction Activities:TBD

671-11-018
Trade Street SWCIP
STORM WATER
Storm Water - Transit Projects Support
2701/0035949
Kate Labadorf
704-336-3653
URS Corporation - North Carolina

Project Summary:

In coordination with the Streetcar Starter Project (SSP), Storm Water Services will evaluate the drainage system in the vicinity and downstream of the SSP area. Needed improvements will be designed and built as part of the SSP bid and construction.



Vicinity Map

Project Update: Look Ahead:	3rd Quarter 2012 - Begin Bid Phase.
Current Status:	May 2012: Resolving 90% Comments. Consultant revising plans and preparing 100% plans.
Last Month:	April 2012: Completed review of the 90% Design Plans. Working to resolve utility conflicts.

Estimated Cost @ Completion:	\$3,100,000.00
Planning Activities:	Complete
Design Activities:	In-progress/End 3rd Q 2012
Real Estate Activities:	In-progress/End 3rd Q 2012
Bid Phase Activities:	Start 3rd Q 2012/End 4th Q 2012
Construction Activities:	Start 2nd Q 2013/End 1st Q 2015

May	26,	2012
-----	-----	------

Project Number:	671-11-002
Project Title:	Ashley Farm Pond Rehabilitation
Program Category:	STORM WATER
Program Title:	Storm Water - Water Quality/Polltn Control (0157)
Fund/Center:	2701/0035870
Project Mgr:	Tom Purvis
Project Mgr Phone:	704-336-3660
Consultant:	GAVEL & DORN PLLC

Project Summary:

This pond located in east Charlotte off Ashley Farm Drive, near the intersection of Independence Boulevard and Margaret Wallace Road. The existing spillway and outlet pipe for the pond are in poor condition and need to be stabilized to preserve the water quality benefit provided by the pond.



Vicinity Map

Project Update: Look Ahead:	June2012: Continue to work on planning and preliminary design. Continue to work with Consultant to prepare plats and work to obtain easements.
Current Status:	May 2012: Continue to work on planning and preliminary design. Conceptual Design workshop held May 8, 2012. Follow-up workshop tentatively scheduled for late May to finalze preliminary design decisions. Continue to work with Consultant to prepare plats and work to obtain easements.
Last Month:	April 2012: Working with Consultant through planning and preliminary Design. Working with Consultant to prepare plats and obtain necessary easements.

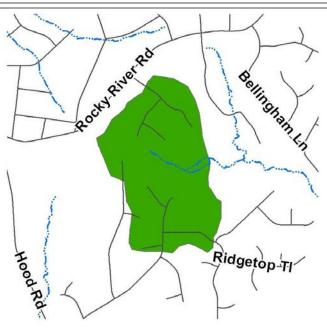
Cost & Schedule Commitments:

Estimated Cost @ Completion: \$0.00 Planning Activities: In-progress/End 3rd Q 2013 Design Activities: TBD Real Estate Activities: TBD Bid Phase Activities: TBD Construction Activities: TBD

Project Number:	672-10-004
Project Title:	Betty Coleman Pond Improvements
Program Category:	STORM WATER
Program Title:	Storm Water - Water Quality/Polltn Control (0157)
Fund/Center:	2701/0035870
Project Mgr:	Matthew Anderson
Project Mgr Phone:	704-336-7923
Consultant:	W. K. DICKSON & CO., INC.

Project Summary:

Betty Coleman Pond lies in the Yadkin River Watershed on the Eastern side of the City at the end of Coleman Drive off of Rocky River Road. The approximately 1 acre pond has a watershed area containing approximately 100 acres of lightly built out residential land use. This is a project that was identified through pond ranking efforts as a priority water pollution project.



Vicinity Map

Project Update: Look Ahead:	installation of remainder of dam embankment and dam spillway
Current Status:	May 2012 - Headwall, Junction box and Dam outlet structure along with filter diaphram and outlet pipe for dam has been installed. Final lifts of embankment are being placed. As of April invoice approved 5/2/12 project is approximately 50% complete with time frame for the construction phase is 51.22% expended.
Last Month:	April 2012 - Headwall, Junction box and Dam outlet structure along with filter diaphram and outlet pipe for dam has been installed. Concrete cradle is being poured. As of March 31 invoice approved 4/5/12 project is approximately 34% complete with time frame for the construction phase is 30% expended. March 2012 - Dewatering for the dam embankment is complete and dam embankment material is being placed. Undercut for Headwall installation is underway. Current approved construction invoices indicate that the project is approximately 14% complete with time

Estimated Cost @ Completion:	\$950.000.00
Planning Activities:	Complete
Design Activities:	Complete
Real Estate Activities:	
Bid Phase Activities:	Complete
Construction Activities:	In-progress/End 4th Q 2012

Project Number:	672-09-001
Project Title:	Birnen Pond Improvements
Program Category:	STORM WATER
Program Title:	Storm Water - Water Quality/Polltn Control (0157)
Fund/Center:	2701/0035870
Project Mgr:	Corky Botkin
Project Mgr Phone:	704-432-5536
Consultant:	W. K. DICKSON & CO., INC.

Project Summary:

This project is being done to support the City's Pond and Dam Policy. This project will design water quality improvements for a pond located adjacent to Birnen Drive just north of the corner of Deer Brook Lane and Birnen Drive.



Vicinity Map

Project Update:	
Look Ahead:	Construction Continues - Contractor is to install facade on riser and endwall, in addition to the wheel and stem needed to activate the bottom drain. We typically do not call a project Citizen/Client Ready until we are able to impound water in the pond. Until the facade has had appropriate time to cure after installation, we will not consider the project Citizen/Client Ready.
Current Status:	Project is nearing completion. Pay application suggests the project is 71% complete, but many of the items are installed and waiting final touches before being paid.
Last Month:	April 2012 - Project is nearing completion. Pay application suggests the project is 71% complete, but many of the items are installed and waiting final touches before being paid.

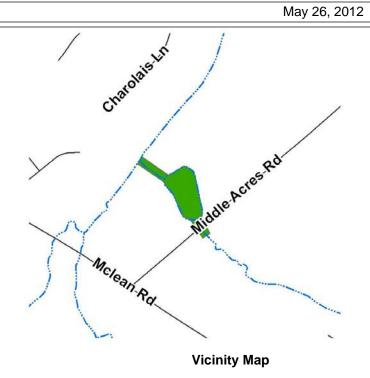
Cost & Schedule Commitments:

Estimated Cost @ Completion: \$600,000.00 Planning Activities: Complete Design Activities: Complete Real Estate Activities: Complete Bid Phase Activities: Complete Construction Activities: TBD

Project Number:	671-11-014
Project Title:	Bongaard Pond Improvement Project
Program Category:	STORM WATER
Program Title:	Storm Water - Water Quality/Polltn Control (0157)
Fund/Center:	2701/0035870
Project Mgr:	Monica Kruckow
Project Mgr Phone:	704-336-4722
Consultant:	DEWBERRY AND DAVIS, INC.

Project Summary:

This project may result in improvements to Bongaard Pond to enhance its capability to treat storm water runoff. The pond is located in northeast Charlotte off of Middle Acres Road.



Project Update: Look Ahead:	Continue Design Phase - work to get sign-off and then get final sealed plans from the consultant. Also work with the consultant to obtain final permits as needed.
Current Status:	May 2012 - Revised Plans and Specs are being reviewed by the City. Once review is complete we will begin getting sign-off.
Last Month:	April 2012 - Revised Preliminary Design Plans and Specs are being reviewed by the City. Once review is complete comments will be given to the consultant.

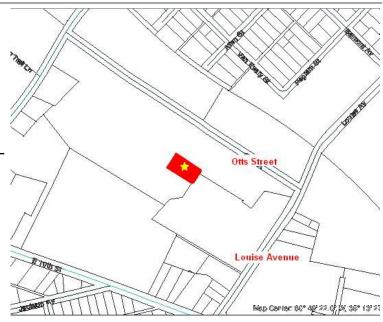
Estimated Cost @ Completion:	\$1,500,000.00
Planning Activities:	
Design Activities:	In-progress/End 3rd Q 2012
Real Estate Activities:	
Bid Phase Activities:	Start 3rd Q 2012/End 1st Q 2013
Construction Activities:	Start 4th Q 2014/End 1st Q 2015

May 26, 2012

Project Number:	671-07-005
Project Title:	Central Yard Washout Facility
Program Category:	STORM WATER
Program Title:	Storm Water - Water Quality/Polltn Control (0157)
Fund/Center:	2701/0035870
Project Mgr:	Danee McGee
Project Mgr Phone:	704-336-4102
Consultant:	McKIM & CREED ENGINEERS, PA

Project Summary:

The City of Charlotte has contracted with McKim and Creed , P.A. for services to provide recommendations regarding the management of storm water runoff at the Central Yard Operations Center. This is an effort to explore options of implementable improvements to existing stormwater management practices and an onsite BMP.



Vicinity Map

Project Update: Look Ahead:	We should meet the BSC completion date of June 2012.
Current Status:	May 2012: Final construction field walk was held in May. Contractor is addressing the punch list items.
Last Month:	April 2012: Project is undergoing construction and is on schedule to be completed by 2nd quarter of 2012.

Cost & Schedule Commitments:

Estimated Cost @ Completion: \$1,500,000.00 Planning Activities: Complete Design Activities: Complete Bid Phase Activities: Complete Construction Activities: In-progress/End 2nd Q 2012

Project Number:	671-06-006
Project Title:	CMS-South Park Watershed Enhancement
Program Category:	STORM WATER
Program Title:	Storm Water - Water Quality/Polltn Control (0157)
Fund/Center:	2701/0035870
Project Mgr:	Matthew Anderson
Project Mgr Phone:	704-336-7923
Consultant:	BAKER, INC

Project Summary:

This project will involve the planning, design and construction of a storm water quality BMPs at the Charlotte-Mecklenburg Schools (CMS) - South Park Campus. The project site has a drainage area of approximately 186 acres and includes Selwyn Elementary School, Alexander Graham Middle School, and Myers Park High School within the South Park Campus site. The site is bordered by Runnymede and Colony Roads in southeast Charlotte, NC with drainage to Briar Creek and an unnamed tributary to Briar Creek.



Vicinity Map

Project Update: Look Ahead:	Bid submission. Floodland Development permit submittal at Mecklenburg County once approved plans are final and sealed.
Current Status:	(May 2012) All comments on the 100% plans and specifications and cost estimate have been given to the consultant. The final mylar cover sheet has been signed and returned to the consultant. As of a meeting on 5/23/12 the consultant is almost complete with the touch ups needed to print final sealed mylars and deliver SP's to allow for a bid submittal to our contracts group. CMS officials have blessed the plans.
Last Month:	(April 2012) Consultant did not have plans specifications and cost estimates ready by date committed to per the schedule communicated. Multiple in house meetings in house with consultant were held week of April 9th-20th to go over plan related comments. Consultant delivered an updated 100% plan and specification set on 4/24 for review. Cost spreadsheet still being developed. (March 2012) Schedule for incorporating design comments and revisions has been received however consultant did not have plans specifications and cost estimates ready by date committed to per the
Cost & Schedule Con	

Estimated Cost @ Completion: \$3,200,000.00 Planning Activities: Complete Design Activities: In-progress/End 2nd Q 2012 Real Estate Activities: Complete Bid Phase Activities: Start 2nd Q 2012/End 3rd Q 2012 Construction Activities: TBD

Project Number:	672-10-007
Project Title:	Enclave Pond Rehab
Program Category:	STORM WATER
Program Title:	Storm Water - Water Quality/Polltn Control (0157)
Fund/Center:	2701/0035870
Project Mgr:	Chad Nussman
Project Mgr Phone:	704-336-5676
Consultant:	ARMSTRONG GLEN, P.C.

Project Summary:

This project will rehabilitate a farm pond located about a mile from the intersection of Tryon Street and Steele Creek Road. The original dam was breached, and Storm Water Services is planning to design and build a structure to re-establish the pond. The ultimate goal of the pond is to reduce pollutant loadings to downstream channels from a 138 acre drainage area



Vicinity Map

Project Update: Look Ahead:	Construction to continue into 2nd quarter.
Current Status:	April 2012 - Construction at approximately 23% complete with 43% of the contract duration complete.
Last Month:	March 2012 - Construction at approximately 25%. February 2012 - Notice to Proceed given to the contractor on 2/13/12. January 2012 - Construction was approved by City Council on 11/14. Executed contracts were delivered to Construction Manager week of 12/11. Waiting on Contractor to finish construction on Birnen Pond so that they can start Enclave. December 2011 - Construction was approved by City Council on 11/14. Executed contracts were delivered to Construction Manager week of 12/11.

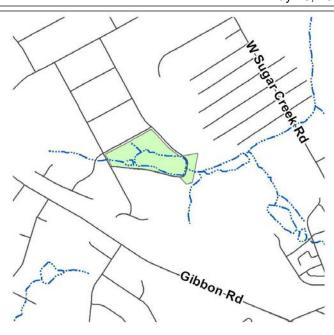
Planning Activities: Design Activities: Complete Real Estate Activities: Complete Bid Phase Activities: Complete

Construction Activities: In-progress/End 2nd Q 2013

Project Number:	672-10-001
Project Title:	Hunter Acres Pond
Program Category:	STORM WATER
Program Title:	Storm Water - Water Quality/Polltn Control (0157)
Fund/Center:	2701/0035870
Project Mgr:	Greg Cole
Project Mgr Phone:	704-336-4647
Consultant:	Primary Consultant Not Determined

Project Summary:

Hunter Acres Pond is a 3.5 acre pond located in north Charlotte near Derita between West Sugar Creek Road, Gibbon Road, and Christenbury Road. Crestland Avenue is a neighborhood street that runs across the top of the earthen dam forming the pond. The dam was determined to be unstable with a reasonable a risk that the dam could fail. The dam was breached in January 2010 to prevent damage that a failure could cause, and Crestland Avenue was closed. The long term improvements will include reconstructing the dam, installing a littoral shelf, planting a vegetative buffer around the pond, and stabilizing erosion in the feeder stream.



Vicinity Map

Project Update: Look Ahead:	(June) Finish embankement after completing outlet structure.
Current Status:	5/24/12 - Start on riser structure and outlet barrel.
Last Month:	(May) - On-Site to continue working on embankment and sand filter foundation, plunge pool. (April 2012)- Discussing updated fees with WK for the remaining construction support services. On-Site resumed dewatering operation in preparation for resuming construction. On-Site is resumed construction the first week of April. Due to how On-Site is being contracted to complete construction John Schrum is now the construction supervisor. Prepared a CC for for all this. (March) - Hired Onsite to abandon sumps and button up the site. They are on schedule to finish around the end of

Estimated Cost @ Completion: \$1,700,000.00 Planning Activities: Design Activities: Complete Real Estate Activities: Complete Bid Phase Activities: Complete Construction Activities: In-progress/End 1st Q 2013

Project Number:	671-06-004	
Project Title:	Ivey's Pond & Dam Enhancement	
Program Category:	STORM WATER	
Program Title:	Storm Water - Water Quality/Polltn Control (0157)	
Fund/Center:	2701/0035870	
Project Mgr:	Greg Cole	
Project Mgr Phone:	704-336-4647	
Consultant:	DEWBERRY AND DAVIS, INC.	

Project Summary:

Ivey's Pond is situated between Rainbow Forest Dr & Oak Pond Cir in South Charlotte. The project seeks to replace the outlet control works, and to maintain or enhance the pond's water quality and aesthetic benefits.



Project Update: Look Ahead:	(June) Complete outlet structure and start site clean-up
Current Status:	5/24/12 - Finish filter, outlet pipe
Last Month:	May 2012 - Continue construction of new outlet structure. Retrofit plunge pools. April 2012 - Beginning construction of outlet structure. (March) Finished sliplining, constructed new receiving channel. (February) Construction - install foundation protection, ESC, start constructing pond drain (January) Start contruction. (November/December) Hold field precon meeting and start contruction. Review shop drawings annd other required submittals from contractor.
Cost & Schedule Co	(October/November) Give Contractor NTP and hold precon meeting. (October) Bid Phase - Council Meeting/Award

Planning Activities: Complete Design Activities: Complete Real Estate Activities: Complete Bid Phase Activities: Complete Construction Activities: In-progress/End 1st Q 2013

Project Number:	672-10-006	
Project Title:	McDonald Pond Rehabilitation	
Program Category:	STORM WATER	
Program Title:	Storm Water - Water Quality/Polltn Control (0157)	
Fund/Center:	2701/0035870	
Project Mgr:	Susan Tolan	
Project Mgr Phone:	704-432-0407	
Consultant:	GAVEL & DORN PLLC	

Project Summary:

McDonald Pond is located at 3100 Lake Drive, near the intersection with Nevin Road. McDonald Pond currently provides water quality and detention benefits. It is the City's desire to retain and/or enhance these benefits as part of this project.



Project Update: June 2012: Construction is on target to be completed on schedule by end of June. Will monitor upstream pond Look Ahead: discharge; see Risk and Mitigation Strategies. Current Status: May 2012: Construction continues. Progress meeting #2 held 5-21. Several residents on site to express their displeasure with looks of trashrack and want it removed, concerned with safety of open ended new 48" culvert, reported sediment filled cross drain under Elizabeth, reported water leak on Elizabeth, concerned with vandalism, displeased with looks of new pond. Responded with: trashrack and anti-vortex is a necessity and will not be removed, but we can paint it if the aluminized metal is unbecoming to neighborhood, will not be placing any obstructions, bars, etc over outlet end of 48" harrel will contact MTeam liason with Street Maint to clean out culvert will call 311 for water leak Last Month: May 2012: Construction of Primary spillway, auxialliary riser and spillway. Project Status Meeting #2 scheduled for May 21. April 2012: Construction continues. Construction status meeting held April 17 on site. Approximately 83% schedule remaining; 17% work complete through March 31, 2012. March 2012: GSS issued Blythe Development March 12 NTP. Began work on site March 12. February 2012: Will proceed with pre-construction acitivities, such as pre-con meeting, expect to issue NTP March 5. Pre Construction meeting was held on Feb 24. January 2012: STW was notified by WQ

Cost & Schedule Commitments:

Estimated Cost @ Completion: \$850,000.00 Planning Activities: Complete Design Activities: Complete Real Estate Activities: Bid Phase Activities: Complete Construction Activities: In-progress/End 3rd Q 2012

May 26, 2012

Project Number:	671-12-006
Project Title:	NorthPark Pond
Program Category:	STORM WATER
Program Title:	Storm Water - Water Quality/Polltn Control (0157)
Fund/Center:	2701/0035870
Project Mgr:	Tom Purvis
Project Mgr Phone:	704-336-3660
Consultant:	W. K. DICKSON & CO., INC.

Project Summary:

NorthPark Pond is located northwest of the intersection of I-77 and Sunset Road and more specifically, at the north end of North Lake Court. The Pond is located in the Long Creek watershed and has a drainage area of approximately 105 acres. The pond currently provides a public benefit to the City of Charlotte in the form of pollutant reduction and, possibly flood control. It is the City's desire to retain and/or enhance these benefits as part of this project.



 Project Update:
 June 2012: Continue to work on planning and preliminary design. Continue to work with Consultant to prepare plats and work to obtain easements.

 Current Status:
 May 2012: Conceptual Design Workshop held April 30. Continue to work on planning and preliminary design. Continue to work with Consultant to prepare plats and work to obtain easements.

 Last Month:
 April 2012: Working with Consultant through planning and preliminary Design. Working with Consultant to prepare plats and obtain necessary easements.

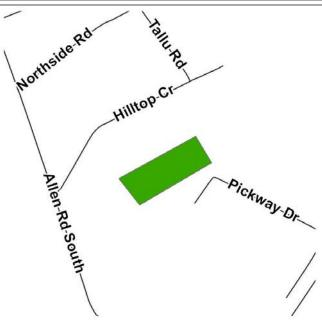
Cost & Schedule Commitments:

Estimated Cost @ Completion: \$0.00 Planning Activities: In-progress/End 2nd Q 2013 Design Activities: TBD Real Estate Activities: Start 3rd Q 2012/End 3rd Q 2013 Bid Phase Activities: TBD Construction Activities: TBD

Project Number:	671-12-002	
Project Title:	Pickway Pond	
Program Category:	STORM WATER	
Program Title:	Storm Water - Water Quality/Polltn Control (0157)	
Fund/Center:	2701/0035870	
Project Mgr:	William Harris	
Project Mgr Phone:	704-353-1147	
Consultant:	ARMSTRONG GLEN, P.C.	

Project Summary:

Pickway Pond is a water quality pollution control project located between Pickway Dr. and Hilltop Circle, north of North Graham Street, south of West Sugar Creek Rd. in the Derita/Statesville area. The pond drainage area is approximately 37.27 Acres. The pond has a normal pool size of 0.95 acres. The drainage area has significant impervious area (industrial) upstream which makes this pond a prime candidate pollution control device. Work includes rebuilding of the dam (which has failed) and evaluating the nearby sanitary sewer line to see if it will be rehabilitated and/or re-located. The water quality improvement will be to maximize storage of the 1" and 1 year rainfall runoff volume.





Project Update: Look Ahead:	June 2012: Work with the consultant and client to proceed forward into the real estate portion of the project.
Current Status:	May 2012: First deliverable has arrived and the workshop has been scheduled.
Last Month:	April 2012: The is pending. A preliminary alt. workshop was held. March 2012: Survey is complete. First deliverable
	should arrive in ~4 weeks. February 2012: Have finished work with consultant on the scope and fees. Issued NTP for the contract and WO#1 January 2012: Work with consultant on scope and fees. Issue NTP for the contract. December 2011: Contract was approved by City Council. Work with consultant on scope and fees. November 2011: Work with consultant on scope and fees. November 2011: Work with consultant on scope and fees. November 2011: Work with

Estimated Cost @ Completion: \$0.00 Planning Activities: In-progress/End 3rd Q 2013 Design Activities: TBD Real Estate Activities: TBD Bid Phase Activities: TBD Construction Activities: TBD

Project Number:	671-11-009	
Project Title:	Shadowlake Pond Rehabilitation	
Program Category:	STORM WATER	
Program Title:	Storm Water - Water Quality/Polltn Control (0157)	
Fund/Center:	2701/0035870	
Project Mgr:	Jennifer Barker	
Project Mgr Phone:	704-432-0963	
Consultant:	ARMSTRONG GLEN, P.C.	

Project Summary:

This project will make improvements to Shadowlake Pond to enhance its function as a water quality feature. The project area is in the vicinity of Carmel Road and Pineville-Matthews Road. The pond lies south of Quail Ridge Drive between Ryder Avenue and Carpenter Drive in the Shadowlake Neighborhood.



Project Update: Look Ahead:	Continue easement acquisition. Finalize design scope, fee, and schedule negotiations.
Current Status:	May 2012: The City continues to coordinate with property owners. Design scope,fee, and schedule negotiations have begun.
Last Month:	April 2012: The design engineer has submitted the final conceptual design report. The City continues to coordinate with the property owners to obtain easements.

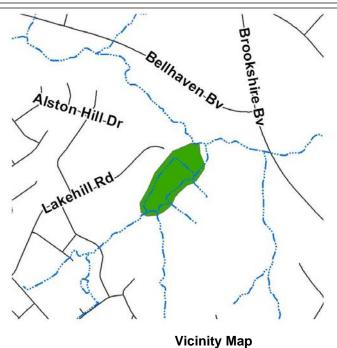
Estimated Cost @ Completion:	\$0.00
Planning Activities:	In-progress/End 2nd Q 2012
Design Activities:	Start 2nd Q 2012/End 2nd Q 2013
Real Estate Activities:	Start 2nd Q 2012/End 1st Q 2013
Bid Phase Activities:	TBD
Construction Activities:	TBD

May 26, 2012

Project Number:	671-11-023
Project Title:	Wilson Pond
Program Category:	STORM WATER
Program Title:	Storm Water - Water Quality/Polltn Control (0157)
Fund/Center:	2701/0035870
Project Mgr:	David Baker
Project Mgr Phone:	704-432-5569
Consultant:	US INFRASTRUCTURE OF CAROLINA, INC.

Project Summary:

Wilson Pond is a water quality pollution control project located in northwest Charlotte near the intersection of Brookshire Boulevard and Bellhaven Boulevard. The main access to the pond is at the end of Lakehill Road. The pond drainage area is approximately 181 acres and it has an existing normal pool of approximately 2.8 acres. The pond discharges into a short section of stream that converges with Gum Branch (FEMA Stream) approximately 400 feet downstream. The objective of the project is to preserve the pond and enhance its function as a water quality feature.



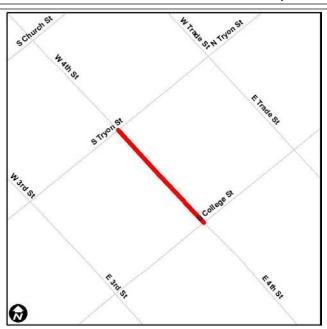
Project Update: Look Ahead:	We will finalize the preliminary design report for Wilson Pond by the end of June and start property owner coordination to acquire easements.
Current Status:	May 2012: We have negotiated additional fees with the consultant regarding the Wilson Pond Preliminary Design report. This delayed the work needed to submit the final Preliminary Design report, but work on the project has restarted and we are moving towards finalizing the Preliminary Design report.
Last Month:	April 2012: We are still negotiating additional fees with the consultant regarding the Wilson Pond Preliminary Design report. This has delayed the work needed to submit the final Preliminary Design report.

Estimated Cost @ Completion:	\$0.00
Planning Activities:	In-progress/End 1st Q 2013
Design Activities:	TBD
Real Estate Activities:	TBD
Bid Phase Activities:	TBD
Construction Activities:	TBD

Project Number:	512-09-082
Project Title:	Fourth St (Tryon-Brevard) Sidewalk Widening
Program Category:	TRANSPORTATION
Program Title:	Center City Transportation Program
Fund/Center:	2010/0049506
Project Mgr:	Dan Leaver
Project Mgr Phone:	704-336-6388
Consultant:	In-House Design Project

Project Summary:

This project will reallocate travel lanes on 4th Street to provide a wider sidewalk for pedestrians and CATS patrons and incorporate a bus parking area. The new typical section will be consistent with the Uptown Street Enhancement Standards Map adopted by City Council on April 26, 2006.



Vicinity Map

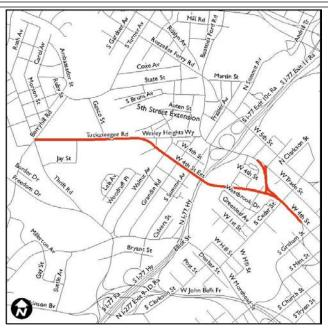
Project Update:	
Look Ahead:	Restart design.
Current Status:	May 2012 - The project has been put project on hold until the new scope is accurately determined. The original drivers for project are no longer issues and the original need for the project is no longer valid, but the project could still serve pedestrians using the 4th Street corridor. The project team presented three alternatives to the Department Directors and suggested going with a no build alternative. The Directors asked the Team to come up with a list of projects in Center City that the funds could be moved to if this project was put on hold and present them at a future meeting.
Last Month:	April 2012 - The project has been put project on hold until the new scope is accurately determined. The original drivers for project are no longer issues and the original need for the project is no longer valid, but the project could still serve pedestrians using the 4th Street corridor. The project team presented three alternatives to the Department Directors and suggested going with a no build alternative. The Directors asked the Team to come up with a list of projects in Center City that the funds could be moved to if this project was put on hold and present them at a future meeting.
Cost & Schedule C	ommitments:

Estimated Cost @ Completion: \$0.00 Planning Activities: Design Activities: In-progress/End 3rd Q 2013 Real Estate Activities: TBD Bid Phase Activities: TBD Construction Activities: TBD

Project Number:512-08-018Project Title:Johnson & Wales Way/4th St/Trade StProgram Category:TRANSPORTATIONProgram Title:Center City Transportation ProgramFund/Center:2010/0049501Project Mgr:Joe FreyProject Mgr Phone:704-336-5276Consultant:GANNETT FLEMING , INC.

Project Summary:

This project will make improvements to the intersections of Johnson & Wales Way with 4th Street and Trade St. and also include a travel lane reduction, traffic calming, and pedestrian and bike improvements to 4th St. (Extension) from approximately Cedar Street to Tuckaseegee Road. Tuckaseegee Rd from 4th St. Extension to the intersection of Mint Street was restriped to reduce the travel lanes and add bike lanes while resurfacing was being done in summer 2009. This was considered Phase 1 of the project. Phase 2 of the project which is funded will inlcude the modifications to the intersections of Johnson & Wales Way at both 4th Street and Trade Street to elminate free-flowing right turn lanes and make other pedestrian improvement. It will also include the lane reduction and addition of planted medians and some on-street parking to 4th Street from Johnson & Wales Way to Summit Avenue (just west of I-77).



Vicinity Map



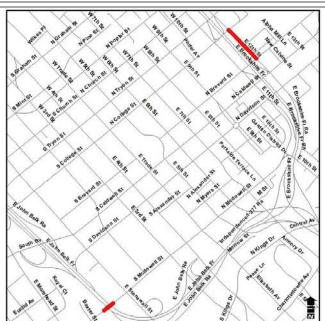
Cost & Schedule Commitments:

Estimated Cost @ Completion:	\$3,200,000.00
Planning Activities:	Complete
Design Activities:	In-progress/End 1st Q 2013
Real Estate Activities:	Start 3rd Q 2012/End 1st Q 2013
Bid Phase Activities:	TBD
Construction Activities:	Start 1st Q 2014/End 4th Q 2014

Project Number:	512-12-002
Project Title:	Overpass / Underpass Projects
Program Category:	TRANSPORTATION
Program Title:	Center City Transportation Program
Fund/Center:	2010/0049508
Project Mgr:	Chandler Crofts
Project Mgr Phone:	704-432-5528
Consultant:	Consultant Not Required

Project Summary:

This project will add bike lanes and sidewalk improvements at three locations: (1) 7th Street & I-277; (2) 12th Street and the Blue Line Extension alignment; and (3) South McDowell Street & I-277.



Vicinity Map

Project Update: Look Ahead:	Continue Design Phase (June 2012)
Current Status:	The design phase will began for the identified project locations (May 2012)
Last Month:	The group will finalize the projected scope for this locaiton and proceed toward design plans. (April 2012)

Cost & Schedule Commitments:

Estimated Cost @ Completion:	\$0.00
Planning Activities:	In-progress/End 2nd Q 2012
Design Activities:	Start 2nd Q 2012/End 4th Q 2012
Real Estate Activities:	TBD
Bid Phase Activities:	TBD
Construction Activities:	TBD

512-12-036
Poplar 2-Way Conversion
TRANSPORTATION
Center City Transportation Program
2010/0049504
Jonathan Sossamon
704-432-0406
Consultant Not Required

Project Summary:

Poplar Street will be converted to a two-way, two-lane street from Third Street to Sixth Street. On-street parking will be provided where the right-of-way width and future development allows. (Vicinity Map Not Yet Available)

Vicinity Map

Project Update: Look Ahead:	June 2012: Planning Phase is underway.
Current Status:	May 2012: Project Plan approved.
Last Month:	April 2012: The Project Plan is being reviewed by the project team.

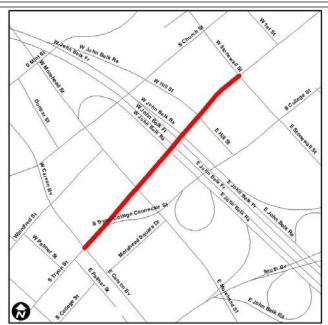
Cost & Schedule Commitments:

Estimated Cost @ Completion: \$0.00 Planning Activities: In-progress/End 3rd Q 2012 Design Activities: TBD Real Estate Activities: TBD Bid Phase Activities: TBD Construction Activities: TBD

Project Number:	512-09-039
Project Title:	Tryon (Carson-Stonewall) Road Conversion
Program Category:	TRANSPORTATION
Program Title:	Center City Transportation Program
Fund/Center:	2010/0047484
Project Mgr:	Joe Frey
Project Mgr Phone:	704-336-5276
Consultant:	Primary Consultant Not Determined

Project Summary:

Pedestrian and bicycle improvements on South Tryon Street from Stonewall Street to Carson Boulevard, including the bridge over I-277, to be achived largely through lane reductions. The traffic analysis and conceptual plan were completed during previous study, allowing design of this proejct to proceed immediately upon its initiation.



Vicinity Map

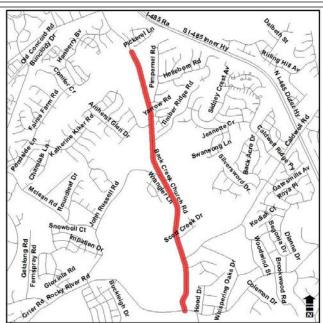
Project Update: Look Ahead:	May 2012 Complete construction in by end of May. Duke lighting installation scheduled for first week of June. Ribbon Cutting being scheduled for third week of June.
Current Status:	May 2012 Construction - Final Inspection held on 5/21 Punch List items under way
Last Month:	April 2012 Construction complete on Church Street and approximately 60% complete on S. Tryon.

Estimated Cost @ Completion:	\$2,100,000.00
Planning Activities:	
Design Activities:	Complete
Real Estate Activities:	
Bid Phase Activities:	In-progress/End 2nd Q 2012
Construction Activities:	In-progress/End 3rd Q 2012

Project Number:	512-09-022
Project Title:	Back Creek Church Rd- FTM Improvements
Program Category:	TRANSPORTATION
Program Title:	Farm to Market Roads
Fund/Center:	2010/0047485
Project Mgr:	Derrel Poole
Project Mgr Phone:	704-353-1794
Consultant:	PB AMERICAS, INC.

Project Summary:

This project will involve upgrading Back Creek Church Road to urban street standards and will improve safety and traffic flow in the northeastern part of the City. The intial study limits extend from Rocky River Road to University City Boulevard, with specific improvement locations to be determined as work progresses.



Vicinity Map

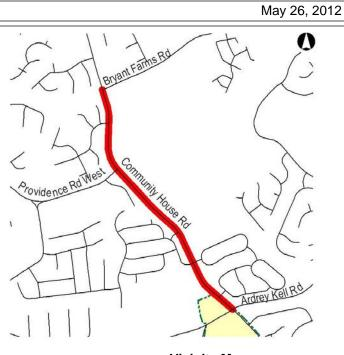
Project Update: Look Ahead:	Anticipate design submittals in 2012.
Current Status:	June 2012: City project staff conducted its third public meeting on March 22nd. The purpose of the meeting was to confirm the public's support of design alternatives. This meeting is a result of the direction from Department heads on January 26,2012. The public showed overwhelming support for typical 'farm-to-market' improvements such as: sidewalks, curb & gutter, planting strips, etc., over the multi-use path. The project team will develop plans based on the public's support for typical 'farm-to-market' improvements.
Last Month:	March 2012: City project staff conducted its third public meeting on March 22nd. The purpose of the meeting was to confirm the public's support of design alternatives. This meeting is a result of the direction from Department heads on January 26,2012. The public showed overwhelming support for typical 'farm-to-market' improvements such as: sidewalks, curb & gutter, planting strips, etc., over the multi-use path. The project team will develop plans based on the public's support for typical 'farm-to-market' improvements.
Cost & Schedule Cor	nmitments:

Estimated Cost @ Completion: \$0.00 Planning Activities: Complete Design Activities: In-progress/End 2nd Q 2014 Real Estate Activities: TBD Bid Phase Activities: TBD Construction Activities: TBD

Project Number:	512-07-011
Project Title:	Community House Rd FTM
Program Category:	TRANSPORTATION
Program Title:	Farm to Market Roads
Fund/Center:	2010/0047484
Project Mgr:	Joe Frey
Project Mgr Phone:	704-336-5276
Consultant:	In-House Design Project

Project Summary:

The project involves planning analysis of Community House Road to determine road cross-section(s) and influence future land use decisions.



Vicinity Map

Project Update: Look Ahead:	April 2012 Wallwork's proposed design to be refined. Public meeting to present new roundabout design concepts to be held in 45-90 days. Amendment of DRMP's design contract will be necessary.
Current Status:	May 2012 Michael Wallwork presented design recommendations, including redesign or roundabout at Community House Rd and Bryant Farms Rd and addition of roundabout at Community House Rd and Willow Rock Rd to project team and Department Heads on April 27th. EPM and Planning voiced concerns about proposed roundabout and how it might be received by the public. Team to take new design concepts to public, with Wallwork to return aid with presenation.
Last Month:	April 2012 Still evaluating design for intersection of Community House Rd and Bryant Farms Rd

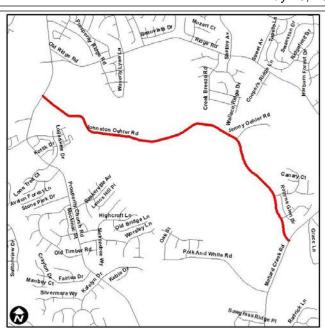
Cost & Schedule Commitments:

Estimated Cost @ Completion: \$6,500,000.00 Planning Activities: Complete Design Activities: In-progress/End 3rd Q 2012 Real Estate Activities: Complete Bid Phase Activities: Start 3rd Q 2012/End 4th Q 2012 Construction Activities: Start 1st Q 2013/End 2nd Q 2014

Project Number:	512-09-023
Project Title:	Johnston-Oehler FTM
Program Category:	TRANSPORTATION
Program Title:	Farm to Market Roads
Fund/Center:	2010/0047416
Project Mgr:	Leslie Bing
Project Mgr Phone:	704-336-7277
Consultant:	URS Corporation - North Carolina

Project Summary:

This project will involve upgrading Johnston-Oehler Road to urban street standards and will improve safety and traffic flow in the northern part of the City. The intial study limits extend from Prosperity Church Road to Mallard Creek Road with specific improvement locations to be determined as work progresses.



Vicinity Map

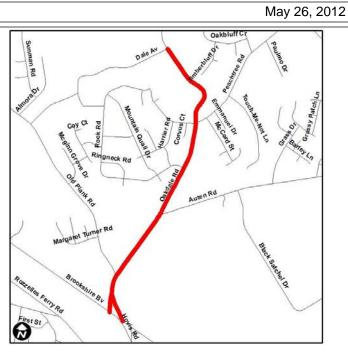
Project Update:	
Look Ahead:	Begin real estate phase by the end of second quarter 2012.
Current Status:	May 2012: Duke Energy to submit their relocation plans by the end of May. Subsequently, the consultant will
	incorporate the utility relocations into the design plans for the 90% plan submittal. The 90% plan review will be held next month.
Last Month:	April 2012: The project team is collaborating with NCDOT for the construction and phasing of the Y-line, Edinmeadow,
	of Johnston Oehler. The project team is working on reducing overhead utility, water/sewer and storm drainage conflicts for the project. The consultants are expecting to submit 90% plans the beginning of May
Cost & Schedule Co	· · · · · · · · · · · · · · · · · · ·

Estimated Cost @ Completion: \$14,800,000.00 Planning Activities: Complete Design Activities: In-progress/End 2nd Q 2013 Real Estate Activities: TBD Bid Phase Activities: TBD Construction Activities: Start 2nd Q 2014/End 1st Q 2016

Project Number:	512-07-010
Project Title:	Oakdale Road FTM Improvements
Program Category:	TRANSPORTATION
Program Title:	Farm to Market Roads
Fund/Center:	2010/0047411
Project Mgr:	Derrel Poole
Project Mgr Phone:	704-353-1794
Consultant:	RS&H ARCHITECTS-ENGINEERS-PLANNERS, INC.

Project Summary:

This project will provide various infrastructure improvements (sidewalk, curb & gutter, drainage, etc.) to Oakdale Road from Old Plank Road (near Brookshire Boulevard) to Dale Avenue. Full funding for the project was provided through the 2010 bond referendum.



Vicinity Map

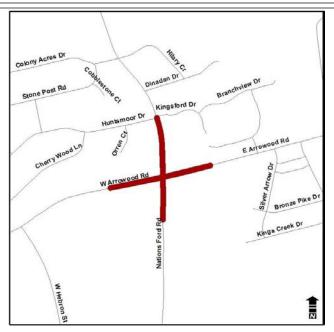
Project Update: Look Ahead:	Real Estate Acquisition should be completed in 2013.
Current Status:	June 2012 (Design) - 90% design plans have been submitted by the consultant and reviewed by the project team. Consultant is making changes and compiling utility coordination data in order to submit plats to initiate the R/W Acquisition phase.
Last Month:	March 2012 (Design) - Preliminary Design has been reviewed by the project team. Consultant is making changes and compiling utility coordination data in order to submit 90% design plans in April.

Estimated Cost @ Completion:	\$9,200,000.00
Planning Activities:	Complete
Design Activities:	In-progress/End 3rd Q 2013
Real Estate Activities:	TBD
Bid Phase Activities:	TBD
Construction Activities:	Start 4th Q 2014/End 3rd Q 2015

Project Number:	512-11-041
Project Title:	Arrowood Rd / Nations Ford Rd Intersection Improvements
Program Category:	TRANSPORTATION
Program Title:	Intersection Capacity & Multi-Modal Projects
Fund/Center:	2010/0028751
Project Mgr:	Valerie Hanes
Project Mgr Phone:	704-336-3628
Consultant:	In-House Design Project

Project Summary:

This project will make various improvements at the intersection of Arrowood Road and Nations Ford Road. Improvements to be provided inlcude four-foot wide bike lanes, eight-foot wide planting strips, and six-foot wide sidewalk with accessible ramps.



Vicinity Map

Project Update: Look Ahead:	Design Phase
Current Status:	May 2012: The Design Phase is underway. The planning report & 6 Step Process are being finalized and an IPDS Change Control Document #2 is routing for approval.
Last Month:	APRIL 2012: KBE Meeting held on April 26th for final concept approval. The planning report & 6 Step Process are being finalized.

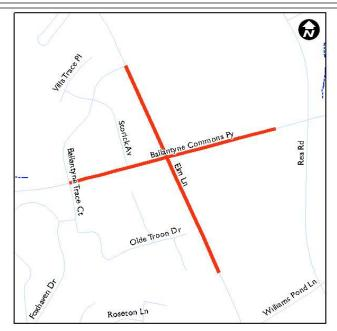
Cost & Schedule Commitments:

Estimated Cost @ Completion:\$0.00Planning Activities:In-progress/End 2nd Q 2012Design Activities:In-progress/End 3rd Q 2014Real Estate Activities:TBDBid Phase Activities:TBDConstruction Activities:TBD

Project Number:	512-08-011
Project Title:	Ballantyne Commons Prkwy/ Elm Ln Intersection
Program Category:	TRANSPORTATION
Program Title:	Intersection Capacity & Multi-Modal Projects
Fund/Center:	2010/0474002
Project Mgr:	Leslie Bing
Project Mgr Phone:	704-336-7277
Consultant:	STV / RALPH WHITEHEAD ASSOCIATES, INC.

Project Summary:

Yet-to-be determined improvements at this intersection to enhance conditions for vehicles, pedestrians, bicyclists and transit users at existing intersections. The Intersection and Multi-Modal Enhancement Program addresses the fact that many intersections are not pedestrian or bicycle-friendly due to a number of factors, such as a lack of pedestrian signals or crosswalks, signal timing issues, excessive crossing distances, absence of sidewalk or wheelchair ramps, absence of bicycle lanes and miscellaneous intersection design features.



Vicinity Map

Project Update:	
Look Ahead:	Complete the acquistion phase fourth quarter 2012. Begin the bid phase and continue working on acquiring the bid alternate parcel acquisitions, first quarter 2013.
Current Status:	May 2012: Appraisals are in progress for the 9 of the 18 parcels. Negotiations are complete for 3 parcels; waiting to ge Real Estate document signatures from the property owners. The consultant will submit updated 90% plans, estimates and special provisions for review by the end of May.
Last Month:	April 2012: The real estate agent is negotiating with property owners and awaiting appraisals for six of the eighteen parcels needed for acquisition. The consultant is working towards submitting plans, estimates and special provisions for review by the beginning of next month. A CCD was approved March 13 to update the schedule of the bid phase start.

Estimated Cost @ Completion: \$8,250,000.00 Planning Activities: Complete Design Activities: In-progress/End 1st Q 2013 Real Estate Activities: In-progress/End 1st Q 2013 Bid Phase Activities: TBD Construction Activities: Start 4th Q 2013/End 1st Q 2015

Project Number:	512-08-008
Project Title:	Brookshire-Hovis-Oakdale Intersection Improvements
Program Category:	TRANSPORTATION
Program Title:	Intersection Capacity & Multi-Modal Projects
Fund/Center:	2010/0028746
Project Mgr:	Derrel Poole
Project Mgr Phone:	704-353-1794
Consultant:	POST, BUCKLEY, SCHUH & JERNIGAN, INC.

Project Summary:

Yet-to-be determined improvements at this intersection to enhance conditions for vehicles, pedestrians, bicyclists and transit users at existing intersections. The Intersection and Multi-Modal Enhancement Program addresses the fact that many intersections are not pedestrian or bicycle-friendly due to a number of factors, such as a lack of pedestrian signals or crosswalks, signal timing issues, excessive crossing distances, absence of sidewalk or wheelchair ramps, absence of bicycle lanes and miscellaneous intersection design features.



Vicinity Map

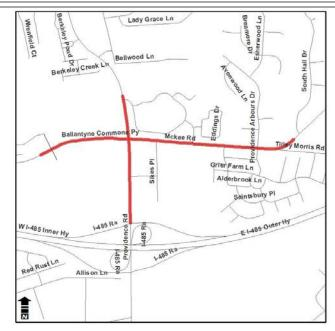
Project Update: Look Ahead:	Construction to begin in September 2012.
Current Status:	June 2012 (Bid) - Bid opening occurred on May 15th. Blythe Development was identified as the apparent low bidder. Award date is June 11th.
Last Month:	May 2012 (Bid) - Project has entered the Bid phase. The bid opening will be held on May 15th.

Estimated Cost @ Completion:	\$6,200,000.00
Planning Activities:	Complete
Design Activities:	Complete
Real Estate Activities:	Complete
Bid Phase Activities:	In-progress/End 3rd Q 2012
Construction Activities:	Start 2nd Q 2013/End 2nd Q 2014

Project Number:	512-11-013
Project Title:	McKee / Providence Intersection Improvements
Program Category:	TRANSPORTATION
Program Title:	Intersection Capacity & Multi-Modal Projects
Fund/Center:	2010/0024606
Project Mgr:	Leslie Bing
Project Mgr Phone:	704-336-7277
Consultant:	BAKER, INC

Project Summary:

This project will plan, design, and construct improvements to the intersection of McKee Road, Ballantyne Commons Parkway and Providence Road to improve capacity and relieve congestion at this heavily traveled intersection. The planned improvements entail constructing a second southbound left turn lane and completing the widening of McKee Road to Alderbrook Lane. In addition, the project will improve the level of service for pedestrians and bicyclists by adding pedestrian refuge islands, wider sidewalks, and bicycle lanes. These improvements will complement NCDOT's recent widening project of Providence Road south of I-485. Funding for this project is provided via the voter-approved 2010 Transportation Bonds.



Vicinity Map

Project Update: Look Ahead:	Real estate phase to start 2nd quarter 2013.
Current Status:	May 2012: Submittal of the planning report is expected May 31. The consultant continues work on the CE and air quality information for the CMAQ grant; and proceeding with the design phase.
Last Month:	April 2012: A drop-in public meeting is scheduled for April 19 to present the recommended design concept. The project team is continuing to work with the owners of Providence Business Park on access (Sikes Place) to their property off McKee Road. A meeting was held April 16 with the Business Park owners to discuss land needed for the proposed access. The Business Park owners will discuss the details of the land acquisition internally and follow up with the project team.
Cost & Schedule Co	ommitments:
Estimate	d Cost @ Completion: \$0.00
	Planning Activities: In progress/End 2nd 0 2012

	V 0100
Planning Activities:	In-progress/End 2nd Q 2012
Design Activities:	Start 2nd Q 2012/End 1st Q 2014
Real Estate Activities:	TBD
Bid Phase Activities:	TBD
Construction Activities:	TBD

Project Number:	512-08-010
Project Title:	WT Harris Blvd/The Plaza Intersection Imp
Program Category:	TRANSPORTATION
Program Title:	Intersection Capacity & Multi-Modal Projects
Fund/Center:	2010/0028747
Project Mgr:	Leslie Bing
Project Mgr Phone:	704-336-7277
Consultant:	KIMLEY-HORN AND ASSOCIATES, INC.

Project Summary:

Yet-to-be determined improvements at this intersection to enhance conditions for vehicles, pedestrians, bicyclists and transit users at existing intersections. The Intersection and Multi-Modal Enhancement Program addresses the fact that many intersections are not pedestrian or bicycle-friendly due to a number of factors, such as a lack of pedestrian signals or crosswalks, signal timing issues, excessive crossing distances, absence of sidewalk or wheelchair ramps, absence of bicycle lanes and miscellaneous intersection design features.



Vicinity Map

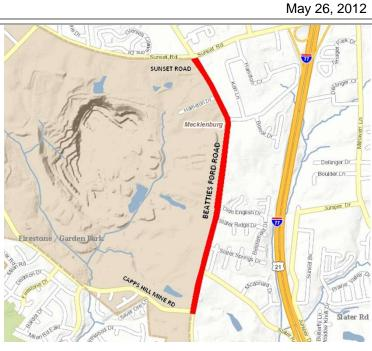
Project Update: Look Ahead:	Start construction 3rd Quarter 2012.
Current Status:	May 2012: Coucil approved the construction contract on May 14. The contract is being executed and construction is expected to begin in July.
Last Month:	April 2012: The bid opening was April 10. Ferebee was the low bidder. The project goes to Council for construction award on May 14.

Estimated Cost @ Completion:	\$4,000,000.00
Planning Activities:	Complete
Design Activities:	Complete
Real Estate Activities:	Complete
Bid Phase Activities:	In-progress/End 2nd Q 2012
Construction Activities:	Start 4th Q 2012/End 3rd Q 2013

Project Number:	512-03-013
Project Title:	Beatties Ford Rd. (Capps Hill Mine Rd. to Sunset Rd.) Wic
Program Category:	TRANSPORTATION
Program Title:	Local Roads
Fund/Center:	2010/0024911
Project Mgr:	Derrel Poole
Project Mgr Phone:	704-353-1794
Consultant:	POST, BUCKLEY, SCHUH & JERNIGAN, INC.

Project Summary:

This project will widen Beatties Ford Road from its existing two-lane cross-section to a four-lane, median divided cross-section between Capps Hill Mine Road and Sunset Road. Due to findings from the traffic study, the project team recommended that Beatties Ford Road be widened only to Sunset Road, and not to Lakeview Road as initially conceived.



Vicinity Map

Project Update: Look Ahead:	Bid phase to begin in 2013.
Current Status:	June 2012 (Real Estate Acquisition) - Agents are negotiating with property owners. 11 parcels out of 96 have been acquired, appraisals have been ordered.
Last Month:	May 2012 (Real Estate Acquisition) - Agents are negotiating with property owners. 13 parcels out of 96 have been acquired, appraisals have been ordered.

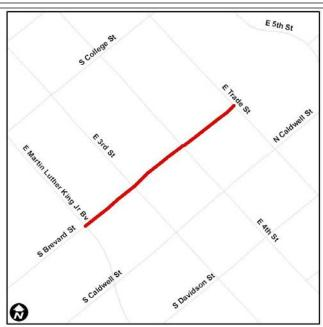
Cost & Schedule Commitments:

Estimated Cost @ Completion: \$14,100,000.00 Planning Activities: Complete Design Activities: Complete Real Estate Activities: In-progress/End 3rd Q 2012 Bid Phase Activities: TBD Construction Activities: Start 2nd Q 2013/End 2nd Q 2014

Project Number:	512-09-008
Project Title:	Brevard St (MLK Blvd to Trade) Improvements
Program Category:	TRANSPORTATION
Program Title:	Local Roads
Fund/Center:	2010/0047782
Project Mgr:	Troy Eisenberger
Project Mgr Phone:	704-336-4835
Consultant:	KIMLEY-HORN AND ASSOCIATES, INC.

Project Summary:

This project will convert Brevard Street (from Martin Luther King, Jr. Blvd to Trade Street) from one way to two way traffic. This project will include sidewalks, planting strips, tree wells, parallel parking, lighting, etc. This project is only funded for design.



Vicinity Map

Project Update: Look Ahead:	Contact utilities within the cooridor. Continue to progress design to the 70% point, then the project will be put on hold.
Current Status:	April '12: Consultant continuing to work towards 70% design.
Last Month:	March '12: Consultant continuing to work towards 70% design.

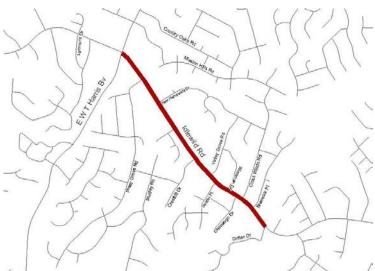
Cost & Schedule Commitments:

Estimated Cost @ Completion: \$0.00 Planning Activities: Complete Design Activities: In-progress/End 2nd Q 2014 Real Estate Activities: TBD Bid Phase Activities: TBD Construction Activities: TBD

Project Number:	512-03-011
Project Title:	Idlewild Road Widening
Program Category:	TRANSPORTATION
Program Title:	Local Roads
Fund/Center:	2010/0024912
Project Mgr:	Dan Leaver
Project Mgr Phone:	704-336-6388
Consultant:	In-House Design Project

Project Summary:

This project will make improvements to Idlewild Road from East Harris Boulevard to Margaret Wallace Road to accommodate the increased traffic on the thoroughfare due to development in the area. Idlewild Road will have various cross sections that range from a four lane divided to a two lane with a two-way turn lane. The project will also include bike lanes, curb and gutter, pedestrian refuges, planting strips and sidewalks



Vicinity Map

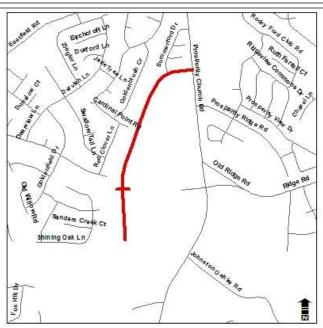
Project Update: Look Ahead: Finish RE. Begin preparations for tree removal contract and utility relocation	
Current Status:	May 2012: Real Estate is nearing the end. Condemnation was filed for on May 14th for 6 of the remaining 9 parcels, 2 are owed by County and cannot be condemned the other parcel is currently in bankruptcy which has put a hold on the acquisition (we cannot condemn a parcel in bankruptcy either). RE is looking into where the bankruptcy proceedings currently are and when it will be settled. A CCD is being reviewed by the client to shift some internal starting dates, but the BST end date will not change. The CCD has not been approved by the Division Manager.
Last Month:	April 2012: Real Estate is ongoing - 67 of the 76 parcels have been acquired (65 strip, 2 total takes). Filing condemnation for 6 of the remaining 7 parcels, 2 are owed by County and cannot be condemned the other parcel is currently in bankruptcy which has put a hold on the acquisition (we cannot condemn a parcel in bankruptcy either). RE is looking into where the bankruptcy proceedings currently are and when it will be settled.

Estimated Cost @ Completion:	\$9,100,000.00
Planning Activities:	Complete
Design Activities:	In-progress/End 3rd Q 2012
Real Estate Activities:	In-progress/End 3rd Q 2012
Bid Phase Activities:	TBD
Construction Activities:	Start 3rd Q 2013/End 2nd Q 2015

Project Number:	512-11-048
Project Title:	Prosperity Village NW Thoroughfare Extension
Program Category:	TRANSPORTATION
Program Title:	Local Roads
Fund/Center:	2010/0024917
Project Mgr:	Dan Leaver
Project Mgr Phone:	704-336-6388
Consultant:	HDR ENGINEERING, INC. OF THE CAROLINAS

Project Summary:

This project will construct the northwest part of thoroughfare that provides access to the I-485 westbound onramp and eastbound off-ramp in the Prosperity Village area. This street will become part of a realignment of Prosperity Church Road north of the DeArmon Road/Johnston-Oehler Road intersection. Subject to funding availability and public support, a portion of Ridge Road Extension westward from existing Prosperity Church Road (future Loganville Drive) to either the Northwest Arc or into the adjacent Eastfield subdivision may also be constructed as part of this project.



Vicinity Map

Project Update:	
Look Ahead:	Continue work on EA and work with HDR on coordinating community meeting as required by the NCDOT HEU (Huma Environmental Unit). Begin planning additonal Small Group meeting with Mobile Home Park for April or May.
Current Status:	May 2012 - HDR has been continuing to work with NCDOT on the Planning Phase and NEPA work for the Environmental Assessment. A prefered alternative has been chosen to move forward with and is being communicated to residents. The preferred alternative will affect the Mobile Home Park and will require additional mitigation for that community. Working with consultant to set up survey/questionaire for the meeting. NCDOT is now requiring additional documentation that will require additional work and therefore an ammendment to the contract. Negotiations for the contract ammendment are oppoind.
Last Month:	April 2012 - HDR has been continuing to work with NCDOT on the Planning Phase and NEPA work for the Environmental Assessment. A prefered alternative has been chosen to move forward with and is being communicated to residents. The preferred alternative will affect the Mobile Home Park and will require additional mitigation for that community. NCDOT is now requiring additional documentation that will require a sizeable amount of additional work and therefore an ammendment to the contract. Negotiations for the contract ammendment are ongoing.

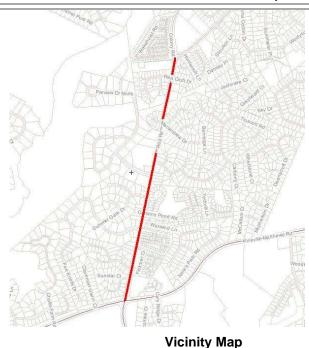
Estimated Cost @ Completion: \$0.00 Planning Activities: In-progress/End 4th Q 2012 Design Activities: TBD Real Estate Activities: TBD Bid Phase Activities: TBD

Construction Activities: TBD

Project Number:	512-03-010
Project Title:	Rea Road Widening
Program Category:	TRANSPORTATION
Program Title:	Local Roads
Fund/Center:	2010/0024908
Project Mgr:	Imad Fakhreddin
Project Mgr Phone:	704-336-7926
Consultant:	THE LPA GROUP INCORPORATED

Project Summary:

This project will improve Rea Road between Hwy 51 and Colony Road by constructing a two-lane median divided roadway with bike lane, sidewalk and planting strip on both sides of the road. It will also improve the sight distance and provide landscaping and street lighting. This project was funding for real estate acquisition and construction in the 2008 transportation bonds. Duke Energy has not started the overhead utility relocation due to workload and storms.



 Project Update:
 Look Ahead:
 Construction is scheduled to start in June 2012.

 Current Status:
 May 25, 2012 - Construction contract was awarded by City Council on May 14. AT&T has not started with the overhead utility relocation work. Construction should not be significantly impacted by this delay if AT&T starts the relocation before July and finish by the end of August.

 Last Month:
 April 27, 2012 - Construction contract is on the May 14 Council agenda for approval. Staff is meeting with the low bidder to get additional information about the company and its staff. March 30, 2012 - Construction bids were received on March 20. Staff is working with AT&T to finalize the agreements and begin relocating AT&T lines for the first phase of construction. AT&T is behind schedule and the relocation work will extend through construction. February 13, City Council approved City Manager's authorization request to approve a contract with AT&T for the

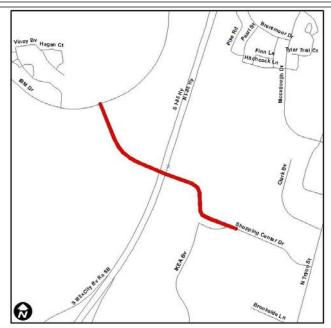
Cost & Schedule Commitments:

Estimated Cost @ Completion: \$22,500,000.00 Planning Activities: Complete Design Activities: Complete Real Estate Activities: Complete Bid Phase Activities: In-progress/End 2nd Q 2012 Construction Activities: Start 4th Q 2012/End 4th Q 2014

Project Number:512-09-068Project Title:Shopping Center Drive ExtensionProgram Category:TRANSPORTATIONProgram Title:Local RoadsFund/Center:2010/0028749Project Mgr:Troy EisenbergerProject Mgr Phone:704-336-4835Consultant:PARSONS, BRINCKERHOFF, QUADE & DOUGLAS, INC

Project Summary:

The intent of the major transportation project is to provide east-west connectivity between the University Research Park, Belgate/IKEA developments, and the CATS Blue Line Extension on North Tryon Street. The project will provide a new bridge across I-85, extending from Ikea Boulevard to IBM Drive. It will tie into the portion of Shopping Center Drive that Crescent Resources is building as part of the Belgate development, and will replace the existing CMS driveway into Martin Middle School. This project would construct a grade separation across I-85, but not an interchange. Substantial interaction with NCDOT, FHWA, CMS, waterway/environmental regulatory agencies, and public stakeholders will be required. It is currently funded only for planning, design, and partial right-of-way acquisition.



Vicinity Map

Project Update: Look Ahead:	Review of 25% conceptual design plans and compilation of comments. Consultant to address comments.
Current Status:	April '12: Project conceptual design plans and planning report have been submitted. Plans are currently being reviewed by project stakeholders. Project did not receive federal TIGER IV grant funding.
Last Month:	March '12: Project conceptual design plans and planning report will be submitted on March 30th. Plans will be distributed for review. Project has applied for a federal TIGER IV grant and is awaiting possible funding.

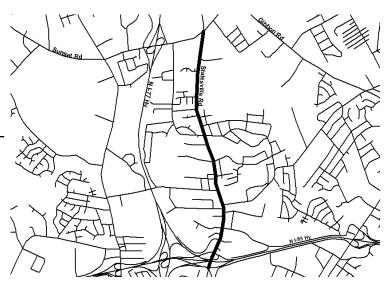
Cost & Schedule Commitments:

Estimated Cost @ Completion:	\$0.00
Planning Activities:	In-progress/End 2nd Q 2013
Design Activities:	TBD
Real Estate Activities:	TBD
Bid Phase Activities:	TBD
Construction Activities:	TBD

Project Number:	512-00-119
Project Title:	Statesville Road (I-85 to Sunset) Widening
Program Category:	TRANSPORTATION
Program Title:	Local Roads
Fund/Center:	2010/0024907
Project Mgr:	Imad Fakhreddin
Project Mgr Phone:	704-336-7926
Consultant:	BARBARA H. MULKEY ENGINEERING, INC.

Project Summary:

Funding for Real Estate Acquisition and Construction was included in the 2008 Transportation Bonds. This project will ultimately widen Statesville Road (Starita Rd to Sunset Rd) to four through lanes with turning lanes, planted median, bike lanes, sidewalks and planting strips.





Project Update:	
Look Ahead:	Construction work to start in June 2012.
Current Status:	May 25, 2012 - A pre-construction conference is scheduled for Friday May 25. The Consultant is modifying the first
Guirent Otatus.	phase of the traffic control plans to reflect AT&T delayed work. A CCD is being prepared to reflect the reduction in the project budget.
	P J
Last Month:	April 27, 2012- A second project team meeting was held on April 19 with the contractor and AT&T to discuss changes
Last Month.	to the traffic control plans in order for the contractor to statrt the work and avoid AT&T poles that are originally impacted
	by the first phase of the traffic control. AT&T will start relocation before construction starts and continue for almost the entire first year of construction along the entire project. March 30, 2012 - Council approved the construction contract
	on March 26. AT&T is behind schedule and the relocation work will impact construction for approximately a year. Staff

Estimated Cost @ Completion: \$35,000,000.00 Planning Activities: Complete Design Activities: Complete Real Estate Activities: In-progress/End 2nd Q 2012 Bid Phase Activities: Complete Construction Activities: Start 3rd Q 2012/End 3rd Q 2014

Project Number:	512-09-030
Project Title:	Stonewall Street Improvements
Program Category:	TRANSPORTATION
Program Title:	Local Roads
Fund/Center:	2010/0047783
Project Mgr:	Troy Eisenberger
Project Mgr Phone:	704-336-4835
Consultant:	Primary Consultant Not Determined

Project Summary:

This project will involve making infrastructure and landscaping improvements along Stonewall Street from McDowell Street to Davidson Street. It will connect the gateway to uptown between The Metropolitan Development and the Hall of Fame. This project is funded for design only.



Vicinity Map

Project Update: Look Ahead:	Continue to 70% Design then put on Hold. Continue Utility Coordination.
Current Status:	April '12: Preliminary Design continues. Field walk with utilities was held on April 3rd, 2012. Consultant has currently verified the path forward for the storm water design.
Last Month:	March '12: Preliminary Design continues. Geotech report completed. Field walk with utilities is scheduled for April 3rd, 2012. Have met with storm water to agree on path forward for the storm water criteria. Consultant is currently reviewing storm water direction to make sure they are okay with the path forward.

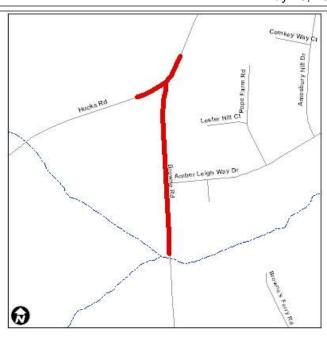
Cost & Schedule Commitments:

Estimated Cost @ Completion: \$7,000,000.00 Planning Activities: Complete Design Activities: In-progress/End 2nd Q 2014 Real Estate Activities: TBD Bid Phase Activities: TBD Construction Activities: TBD

Project Number:	512-08-087
Project Title:	Browne Road Left-Turn Lane at Hucks Road
Program Category:	TRANSPORTATION
Program Title:	Minor Roadway Improvements
Fund/Center:	2010/0245010
Project Mgr:	Alan Morrison
Project Mgr Phone:	704-336-7266
Consultant:	In-House Design Project

Project Summary:

This project involves widening Browne Road to provide a left-turn lane at Hucks Road.



Vicinity Map

Project Update:	
Look Ahead:	Road closeure for Hucks Rd to construct new alignment.
Current Status:	(May 2012) Work is ongoing and approximately 65% complete. Construction is preparing a Change Order to go to
	Council and is expected to be on the June 25th agenda.
Last Month:	(April 2012) Work is ongoing and approximately 40% complete. Construction of the widening has encountered very poor soil and the undercut volume is expected to be about 1500 CY. This is three times the estimated undercut and is going to require a change order to the construction contract. NCDOT has been very involved with the construction progress and is coordinating with the testing firm on acceptable subgrade compaction. The additional work may also
	extend the completion date beyond June 2012. Reviewing proposed budget vesus actual expenditures. NCDOT closed

Estimated Cost @ Completion: \$1,250,000.00 Planning Activities: Complete Design Activities: Complete Bid Phase Activities: Complete Construction Activities: In-progress/End 3rd Q 2012

512-11-051
Old Statesville Rd at David Cox Road
TRANSPORTATION
Minor Roadway Improvements
2010/0245034
Alan Morrison
704-336-7266
In-House Design Project

Project Summary:

This project will widen Old Statesville Road to provide left turn lanes and install a traffic signal. The improvements are required to address congestion and improve air quality. This project will be funded by a CMAQ grant and the Minor Roadway Improvement Program.



Vicinity Map

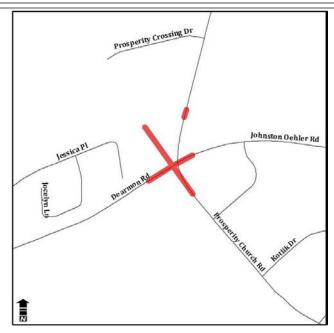
Project Update: Look Ahead:	Conceptual layout submitted to CDOT and NCDOT for review and approval.
Current Status:	(May 2012): NCDOT has requested a man-hour estimate for the project development as well as a statement of qualifications from the project design team. This information is being prepared along witht the conceptual plans for review.
Last Month:	(April 2012): Reviewing conceptual design and coordnating with CDOT on the design criteria that would be acceptable.

Estimated Cost @ Completion:	\$0.00
Planning Activities:	In-progress/End 1st Q 2013
Design Activities:	TBD
Real Estate Activities:	TBD
Bid Phase Activities:	TBD
Construction Activities:	TBD

Project Number:	512-11-059
Project Title:	Prosperity Church Rd Intersection Improvements
Program Category:	TRANSPORTATION
Program Title:	Minor Roadway Improvements
Fund/Center:	0101/0245034
Project Mgr:	Dan Leaver
Project Mgr Phone:	704-336-6388
Consultant:	Primary Consultant Not Determined

Project Summary:

This project will realign the intersection of Prosperity Church Road and Johnston-Oehler/DeArmon Road to line the north leg of Prosperity Church Road up with the proposed round-a-bout on the I-485 interchange. The project will also stub out the existing north leg of PCR.



Vicinity Map

Project Update: Look Ahead:	Finalize any planning work for intersection and roadway then begin design
Current Status:	May 2012 - working to finalize concept plan so design can begin.
Last Month:	April 2012 - Kick off meeting held 4/17/12.

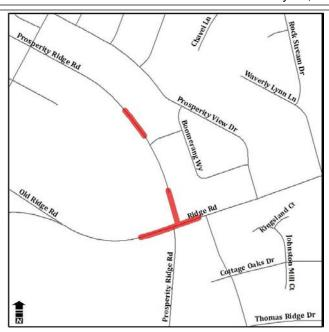
Cost & Schedule Commitments:

Estimated Cost @ Completion:	\$1,700,000.00
Planning Activities:	In-progress/End 2nd Q 2012
Design Activities:	Start 2nd Q 2012/End 1st Q 2014
Real Estate Activities:	TBD
Bid Phase Activities:	TBD
Construction Activities:	Start 1st Q 2015/End 2nd Q 2015

512-10-043
Prosperity Ridge Connection
TRANSPORTATION
Minor Roadway Improvements
2010/0245030
Dan Leaver
704-336-6388
In-House Design Project

Project Summary:

This project is in the Prosperity Village area. It will close two gaps in Prosperity Ridge Road between Prosperity Church Road and Ridge Road in the northeast quadrant of the Village.



Vicinity Map

Project Update: Look Ahead:	Bring plans to 90% complete and order plats. Continued coordination with the SWS representative will be done to ensure the design meets requirements.
Current Status:	May 2012 - Working with Storm Water to finalize design for culvert under Ridge Road. Army Corp of Engineers has reversed it's decision to have this project be included in NCDOT's EIS for I-485. The City will now need to apply for it's own permit if work can't be covered under a Nationwide Permit. A CCD is being reviewed by the client and has not been approved by the Division Manager.
Last Month:	April 2012 - Working with Storm Water to finalize design for culvert under Ridge Road. Army Corp of Engineers has reversed it's decision to have this project be included in NCDOT's EIS for I-485. The City will now need to apply for it's own permit if work can't be covered under a Nationwide Permit. A CCD is being drafted to account for the change and impacts to schedule.

Cost & Schedule Commitments:

Estimated Cost @ Completion:	\$2,100,000.00
Planning Activities:	Complete
Design Activities:	In-progress/End 3rd Q 2013
Real Estate Activities:	TBD
Bid Phase Activities:	TBD
Construction Activities:	Start 2nd Q 2014/End 4th Q 2014

512-12-049
CATS Bus Stop Improvements
TRANSPORTATION
Public Transit
2078/8030412
Becky Chambers
704-336-3280
In-House Design Project

Project Summary:

This project will make improvements to CATS bus stops throughout the City of Charlotte.

(Vicinity Map Not Yet Available)

Vicinity Map

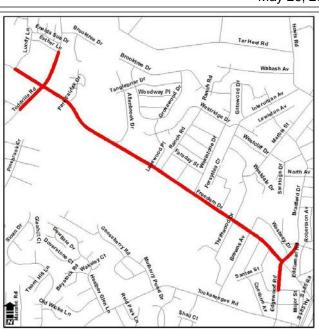
Project Update: Look Ahead:		
Current Status:	May 2012: Starting design on 18 locations throughout Charlotte as identified by CATS. Working on RFQ for RE contract and on-call construction contract.	
Last Month:	April 2012: This is a new project. Initiation document was approved by LT April 24th.	

Estimated Cost @ Completion:	\$0.00
Planning Activities:	
Design Activities:	In-progress/End 3rd Q 2012
Real Estate Activities:	In-progress/End 1st Q 2013
Bid Phase Activities:	In-progress/End 4th Q 2012
Construction Activities:	TBD

Project Number:	512-99-007
Project Title:	Freedom Drive Widening
Program Category:	TRANSPORTATION
Program Title:	State Roads
Fund/Center:	2010/0038500
Project Mgr:	Geen Khoo
Project Mgr Phone:	704-336-4492
Consultant:	GANNETT FLEMING , INC.

Project Summary:

Project includes widening Freedom Drive to a minimum 4 lane facility between Bradford Drie/Edgewood Road and Lundy Lane, approximaly 1.75 miles. The project will provide roadway, sidewalk and bike lane connectivity.



Vicinity Map

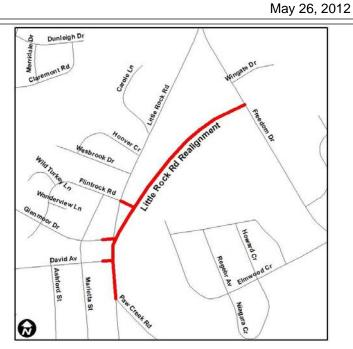
Project Update: Look Ahead:	Complete real estate acquisition. Complete utility relocation work. Complete construction.
Current Status	(May 2012) Real actate acquisition/condomnation/trial continues. On going condomnation trials, Utility relevation work
Current Status:	(May 2012) Real estate acquisition/condemnation/trial continues. On-going condemnation trials. Utility relocation work continues with AT&T local (original completion was May 2012, however per AT&T, there will be a 4-6 months delay). On-going construction - traffic control phase 1 (7% complete).
Last Month:	(April 2012) All parcels acquired but minor revisions needed on 1 last plat due to sanitary sewer easements - scheduled for 4/9/12 on the council for condemnation. Real estate acquisition continues. On-going condemnation trials. Utility relocation work continues with AT&T local (original completion was May 2012, however per AT&T, there will be a 4-6 months delay). Construction NTP was 4/2/12. Sent out an updated newsletter to inform the public about project status. (March 2012) All parcels acquired but minor revisions needed on 1 last plat due to sanitary sewer easements -
Cost & Schedule Co	ommitments:

Estimated Cost @ Completion: \$27,250,000.00 Planning Activities: Complete Design Activities: Complete Real Estate Activities: In-progress/End 4th Q 2012 Bid Phase Activities: Complete Construction Activities: In-progress/End 3rd Q 2014

Project Number:	512-09-069
Project Title:	Little Rock Road Realignment
Program Category:	TRANSPORTATION
Program Title:	State Roads
Fund/Center:	2010/0047486
Project Mgr:	Tom Russell
Project Mgr Phone:	704-336-4639
Consultant:	CONCORD ENGINEERING & SURVEYING, INC.

Project Summary:

The project realigns Little Rock from Paw Creek Road to Freedom Drive. The project will widen the existing Little Rock from 2 lanes to 4 lanes, median divided with landscaping. The project will connect the new Fred D. Alexander project and eliminate the major traffic flow through the existing Little Rock / Moores Chapel /Freedom intersection, addressing safety concerns.



Vicinity Map

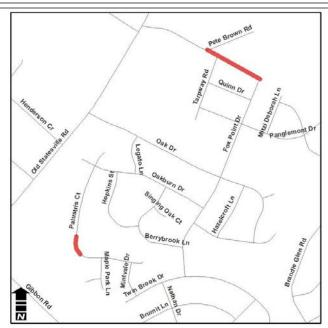
Project Update: Look Ahead:	Complete real estate acquisition.
Current Status:	(May 2012) - Real Estate Acquisition continues. Agents are contacting property owners. Monthly meetings are being held for updates and communication between real estate agents in the field and design team.
Last Month:	(April 2012) - Real Estate Acquisition continues. Agents are contacting property owners. Monthly meetings are being held for updates and communication between real estate agents in the field and design team. (March 2012) - Real Estate kickoff meeting occurred on March 19, 2012. Project Manager and real estate agent met with Mr. Sam Williams who owns approximately 70% of the project area on March 27, 2012 to discuss the project and how fast he wants to sign to make the project go. Monthly meetings are being held for updates and communication between real estate

Estimated Cost @ Completion:	\$6,200,000.00
Planning Activities:	
Design Activities:	Complete
Real Estate Activities:	In-progress/End 4th Q 2012
Bid Phase Activities:	TBD
Construction Activities:	Start 3rd Q 2013/End 1st Q 2015

Project Number:	512-11-042
Project Title:	Pete Brown Road Extension
Program Category:	TRANSPORTATION
Program Title:	Street Connectivity
Fund/Center:	2010/0049468
Project Mgr:	Alan Morrison
Project Mgr Phone:	704-336-7266
Consultant:	In-House Design Project

Project Summary:

This project will extend Pete Brown Road from its dead end to Fox Point Drive. A second part of the project will include a gap fill-in to connect existing segments of Palustris Court.



Vicinity Map

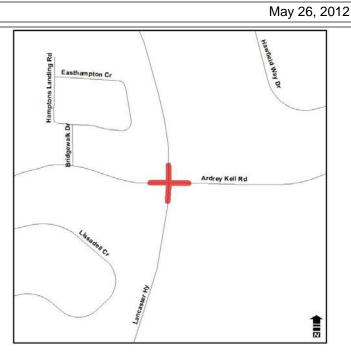
Project Update:	
Look Ahead:	Second public meeting to update residents on revised scope and schedule.
Current Status:	(May 2012) A CCD has been submitted for approval to establish the BST's for phase I of the planned improvements. The project is recommended to be built in two phases to allow the first phase to contiune. Phase II of the project will require coordination with Norfolk Souther and NCDOT Rail Division to implement a signal at NC 115 and Pete Brown Rd. City staff is planning to meet with the Oakebrooke HOA on June 7th to give an update.
Last Month:	(April 2012) The extended scope to include improvements out to NC 115 will be planned and constructed in two phases. The first phase will be very close to the original planned improvements. This phase will proceed in advance of Phase II to have the new access in place as close to the original schedule as possible. Phase II will take longer due to coordination with Norfolk Southern and NCDOT Rail Division. To communicate to the public a postcard was sent out in March. Since that time, the HOA meeting has been planned for June and City staff will attend to update the scope and
Cost & Schedule Co	ommitments:
Estimate	d Cast @ Campletion: \$0.00

imated Cost @ Completion: \$0.00
Planning Activities: In-progress/End 3rd Q 2012
Design Activities: Start 2nd Q 2012/End 1st Q 2015
Real Estate Activities: TBD
Bid Phase Activities: TBD
Construction Activities: TBD

Project Number:	512-12-007
Project Title:	Ardrey Kell Pedestrian Improvements at Lancaster Hwy
Program Category:	TRANSPORTATION
Program Title:	Transportation - Miscellaneous
Fund/Center:	2010/4747201
Project Mgr:	Becky Chambers
Project Mgr Phone:	704-336-3280
Consultant:	In-House Design Project

Project Summary:

Provide design alternatives and cost estimates for Improving pedestrian accessibility and safety at the intersection of Ardrey Kell and Lancaster Hwy (521).



Vicinity Map

Project Update: Look Ahead:	Project on hold for now. Begin design once funding is identified.
Current Status:	May 2012: Traffic analysis is complete. Concept plan is complete. Client has put the start of design on hold until funding is identified. The project has been submitted for CMAQ funding but we do not know yet whether it will receive the funding. If CMAQ funding is not obtained, client will search for alternative funding sources.
Last Month:	April 2012: Awaiting traffic analysis from CDOT to complete concept plans. CCD is underway to reset design start date due to traffc analysis taking longer than originally planned.

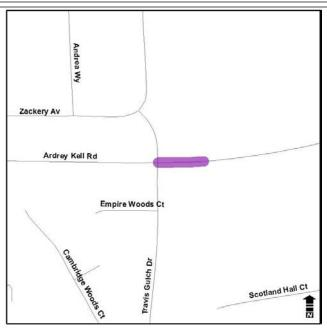
Cost & Schedule Commitments:

Estimated Cost @ Completion: \$0.00 Planning Activities: Complete Design Activities: TBD Real Estate Activities: TBD Bid Phase Activities: TBD Construction Activities: TBD

Project Number:512-12-008Project Title:Ardrey Kell S'walk and Pedestrian BeaconProgram Category:TRANSPORTATIONProgram Title:Transportation - MiscellaneousFund/Center:2010/4747202Project Mgr:Becky ChambersProject Mgr Phone:704-336-3280Consultant:In-House Design Project		
Program Category:TRANSPORTATIONProgram Title:Transportation - MiscellaneousFund/Center:2010/4747202Project Mgr:Becky ChambersProject Mgr Phone:704-336-3280	Project Number:	512-12-008
Program Title:Transportation - MiscellaneousFund/Center:2010/4747202Project Mgr:Becky ChambersProject Mgr Phone:704-336-3280	Project Title:	Ardrey Kell S'walk and Pedestrian Beacon
Fund/Center: 2010/4747202 Project Mgr: Becky Chambers Project Mgr Phone: 704-336-3280	Program Category:	TRANSPORTATION
Project Mgr:Becky ChambersProject Mgr Phone:704-336-3280	Program Title:	Transportation - Miscellaneous
Project Mgr Phone: 704-336-3280	Fund/Center:	2010/4747202
, ,	Project Mgr:	Becky Chambers
Consultant: In-House Design Project	Project Mgr Phone:	704-336-3280
	Consultant:	In-House Design Project

Project Summary:

This project will improve pedestrian safety and accessibility from residences located southwest of Ardrey Kell High School to cross Ardrey Kell Road and access the high school. The project will install sidewalk and curb and gutter on the south side of Ardrey Kell Road from Travis Gulch Drive to approximately 300' east and install a pedestrian beacon on Ardrey Kell where the proposed sidewalk ends.



Vicinity Map

May 26, 2012

Project Update: Look Ahead:	Continue bid phase execution and begin construction processing/schedule pre-construction meeting. Begin tree clearing and utility reloction after completion of RE acquitision.
Current Status:	April 2012: Bid opening was April 24th - apparent low bidder is Econ with a bid of \$82,418. NCDOT encroachment agreement is complete. CCD approval is underway to move up the schedule since we have tentative approval from CMS and the County to provide a Right of Entry if agreements are not approved at April 30th meeting. This will allow tree clearing and utility relocation to begin in June. Construction will follow (with some overlap) and be completed this summer.
Last Month:	March 2012: Final plans are complete. Bid phase is underway. NCDOT encroachment agreement is underway. CCD approval is complete.

Estimated Cost @ Completion:	\$200,000.00
Planning Activities:	Complete
Design Activities:	Complete
Real Estate Activities:	In-progress/End 2nd Q 2012
Bid Phase Activities:	In-progress/End 2nd Q 2012
Construction Activities:	Start 1st Q 2013/End 2nd Q 2013

Project Number:	512-12-044
Project Title:	Barringer Bridge Replacement
Program Category:	TRANSPORTATION
Program Title:	Transportation - Miscellaneous
Fund/Center:	2010/0024806
Project Mgr:	Dan Leaver
Project Mgr Phone:	704-336-6388
Consultant:	Consultant Not Required

Project Summary:

This project will replace the bridge on Barringer Drive over Irwin Creek approximately 500 feet south of Beechnut Drive. Sidewalks on the bridge and improvements to the approaches as deemed necessary will also be provided. As part of the project, an environmental study will be done as required by FHWA.

(Vicinity Map Not Yet Available)

Vicinity Map

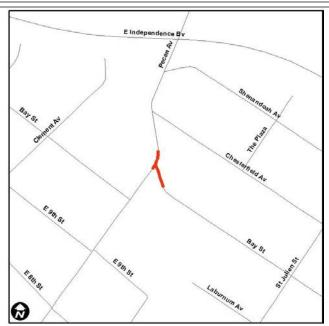
Project Update: Look Ahead:	Consultant selection
Current Status:	May 2012: Working with contracts and NCDOT to prepare RFQ.
Last Month:	April 2012: Request for consultant contract submitted. Presenting Initiation Document to LT on May 1, 2012.

Estimated Cost @ Completion:	\$0.00
Planning Activities:	TBD
Design Activities:	TBD
Real Estate Activities:	TBD
Bid Phase Activities:	TBD
Construction Activities:	TBD

Project Number:	512-10-051
Project Title:	Bay St-Pecan Ave Intersection Improvements
Program Category:	TRANSPORTATION
Program Title:	Transportation - Miscellaneous
Fund/Center:	2010/0047702
Project Mgr:	Dan Leaver
Project Mgr Phone:	704-336-6388
Consultant:	In-House Design Project

Project Summary:

This project will realign Bay Street at Pecan Avenue, adding curb & gutter and installing sidewalk as needed to connect to the existing sidewalk system.



Vicinity Map

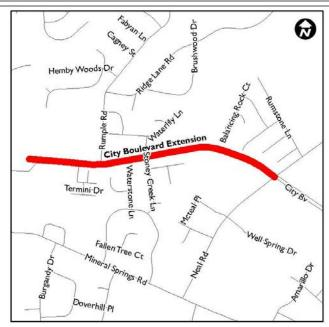
Project Update: Look Ahead:	Approve construction agreement with CSXT and set up Force Account for construction (assuming no revisions are necessary). Continue bid phase.
Current Status:	May 2012: CSX has informed the City that it will take 3 months to review and approve the construction agreement. A CCD was done to put the project on hold. CSX has submitted comments/changes to the contract to the City and we have reviewed those and sent our comments back to CSX for review. Bid phase on hold until construction agreement from CSX is reviewed.
Last Month:	April 2012: CSX has informed the City that it will take 3 months to review and approve the construction agreement. A CCD was done to put the project on hold. Bid phase on hold until construction agreement from CSX is reviewed.

Estimated Cost @ Completion:	\$300,000.00
Planning Activities:	Complete
Design Activities:	In-progress/End 2nd Q 2012
Real Estate Activities:	Complete
Bid Phase Activities:	In-progress/End 4th Q 2012
Construction Activities:	Start 1st Q 2013/End 2nd Q 2013

Project Number:	512-08-012
Project Title:	City Boulevard Extension
Program Category:	TRANSPORTATION
Program Title:	Transportation - Miscellaneous
Fund/Center:	2010/0474001
Project Mgr:	Leslie Bing
Project Mgr Phone:	704-336-7277
Consultant:	URS Corporation - North Carolina

Project Summary:

This project will extend City Boulevard from Neal Road to the proposed Mallard Creek Road Extension.



Vicinity Map

Project Update: Look Ahead:	Bid phase to start by fourth quarter 2012.
Current Status:	May 2012: The acquisition process for the remaining eight parcels has begun. The agent has requested appraisals for these parcels. Once the appraisals are submitted the agents can begin negotiations with the property owners.
Last Month:	April 2012: Real estate acquisition is approximately 80% complete. Real estate represenatives along with the project team continues to negotiate with remaining property owners. Eight parcel plats, (related to the Army Corp permit) will be submitted to Real Estate by the end of the month.
Cost & Schedule Co	ommitments:

Estimated Cost @ Completion: \$10,800,000.00 Planning Activities: Complete Design Activities: In-progress/End 1st Q 2013 Real Estate Activities: In-progress/End 4th Q 2012 Bid Phase Activities: TBD Construction Activities: Start 3rd Q 2013/End 2nd Q 2015

May 26, 2012

Project Number:	512-11-047
Project Title:	Fifth St Sidewalk Widening
Program Category:	TRANSPORTATION
Program Title:	Transportation - Miscellaneous
Fund/Center:	2010/0028100
Project Mgr:	Len Chapman
Project Mgr Phone:	704-336-6750
Consultant:	COLE JENEST & STONE, PA

Project Summary:

This project will provide a wider sidewalk, street trees, and improved lighting along the northeast side of 5th Street from the light rail crossing to North College Street. This project will also reconfigure the curb radius on the opposite side to improve the safety of the pedestrian crossing. This project will be bid and constructed in conjunction with the North College Street Storm Drainage Improvement project.



Vicinity Map

Project Update:	
Look Ahead:	May 2012: Construction Phase is from May 14th through July 31st.
Current Status:	May 25,2012: Blythe starting contruction, NTP given for May 14th, 2012.
Last Month:	April 27th, 2012: Construction contract executed April 17th, Preconstruction conference held April 27th. Blythe to begin construction on May 14th. April 16th, 2012: On April 9th City Council approved construction contract with Blythe Development Company for \$547,497.5. The two TCE's with Bank of America have been obtained and access is now granted. Working with Construction and Contracts folks to assist in the contract execution and construction preparation phase. March 2012: Bid opening held March 22, 2012. Blythe Development Company had low bid of \$547,497.5. The

timated Cost @ Completion: \$800,000.00 Planning Activities: Design Activities: Complete Real Estate Activities: Bid Phase Activities: Complete Construction Activities: In-progress/End 3rd Q 2012 May 26, 2012

Project Number:	512-07-082
Project Title:	FY08 Accessible Ramp/S'Walk Installation
Program Category:	TRANSPORTATION
Program Title:	Transportation - Miscellaneous
Fund/Center:	2010/0331023
Project Mgr:	Becky Chambers
Project Mgr Phone:	704-336-3280
Consultant:	In-House Design Project

Project Summary:

Installing sidewalk and accessible ramps at various locations throughout the City as indicated by CDOT. Current sidewalk projects include N. Summitt Ave., Lancaster Hwy, Sardis Rd., Harrisburg Road, Huntsmoor Dr., Choate Circle at Moss Road.

(no map needed for this project)

Vicinity Map

Project Update:	
Look Ahead:	FY13 Sidewalks and Ramps: Construction: Cotton Creek, Driwood Ct.; Complete Utility Relocation: Sardis Road; Continue Real Estate: Lancaster Hwy, Harrisburg Rd, Huntsmoor Dr; Continue Design: Griffith St./Fairwood Ave./Toomey Ave Ramps , N. Summitt Ave.(at RR tracks), Summitt Ave at Southwood Ave, Choate Cir at Moss Rd, Carmel at Camilla; Continue Survey: Catherine Simmons NIP
Current Status:	May 2012: FY12 Sidewalks and Ramps: Completed construction: S. Tryon bus pads; FY12 contract is now complete. FY13 contract is in construction processing. FY13 Sidewalks and Ramps: Ready for Construction: Cotton Creek, Driwood Ct., Simsbury Road; Utility Relocation: Sardis Road; Real Estate: Lancaster Hwy, Harrisburg Rd, Huntsmoor Dr; Design: Griffith St./Fairwood Ave./Toomey Ave Ramps, N. Summitt Ave.(at RR tracks), Summitt Ave at Southwood Ave, Choate Cir at Moss Rd, Carmel at Camilla; Survey: Catherine Simmons NIP
Last Month:	April 2012: FY12 Sidewalks and Ramps: Completed construction: Tremont at Hawkins, Yorkmont at Tyvola sidewlk for ped signals, Park Road Ramps; In construction: S. Tryon bus pads; FY12 contract will be terminated following completion of the S. Tryon bus pads. FY13 contract is in contract execution (City Council awarded 4/23) FY13 Sidewalks and Ramps: Ready for Construction: Griffith St. at Fairwood Ave. Ramps; Utility Relocation: Sardis Road; Real Estate: Lancaster Hwy, Harrisburg Rd, Huntsmoor Dr; Design: Cotton Creek, N. Summitt Ave.(at RR

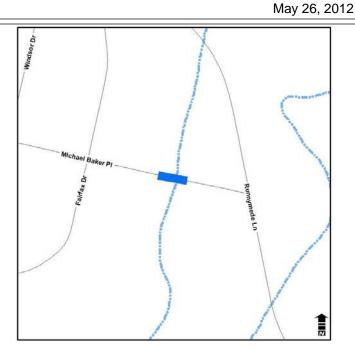
Cost & Schedule Commitments:

Estimated Cost @ Completion: \$0.00 Planning Activities: Design Activities: In-progress/End 3rd Q 2013 Real Estate Activities: In-progress/End 4th Q 2013 Bid Phase Activities: Complete Construction Activities: TBD

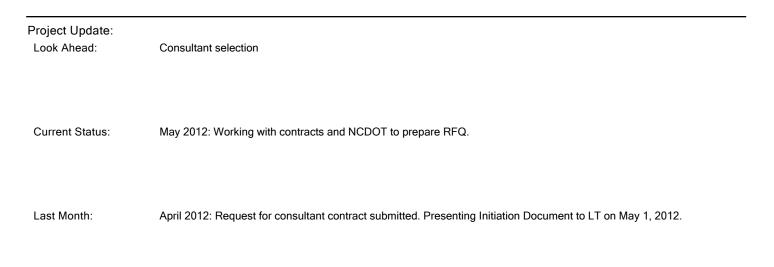
512-12-045
Michael Baker Bridge Replacement
TRANSPORTATION
Transportation - Miscellaneous
2010/0024805
Dan Leaver
704-336-6388
Consultant Not Required

Project Summary:

This project will replace the bridge on Michael Baker Place over Briar Creek along with sidewalks on the bridge and improvements to the approaches as deemed necessary. As part of the project an environmental study will be done as required by FHWA.



Vicinity Map

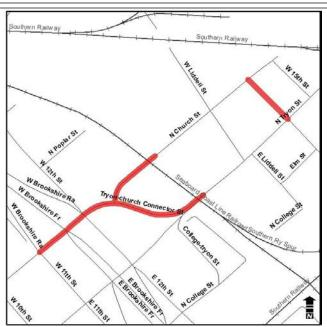


Estimated Cost @ Completion:	\$0.00
Planning Activities:	TBD
Design Activities:	TBD
Real Estate Activities:	TBD
Bid Phase Activities:	TBD
Construction Activities:	TBD

Project Number:	512-11-020
Project Title:	N Church St. Improvements at Wadsworth Place
Program Category:	TRANSPORTATION
Program Title:	Transportation - Miscellaneous
Fund/Center:	2010/0037203
Project Mgr:	Alan Morrison
Project Mgr Phone:	704-336-7266
Consultant:	In-House Design Project

Project Summary:

This project will close the RR crossing on N. Church Street, and make improvements to the Church-Tryon Connector and extend Wadsworth Place, connecting it to N. Church Street.



Vicinity Map

Project Update:	
Look Ahead:	Real Estate Phase to begin when NCDOT provides the authorization to proceed.
Current Status:	(May 2012) NCDOT has indicated that appraisals can be performed with one of the firms on the NCDOT pre-approved listings for appraisers. Engineering is working with Real Estate staff to proceed with the required appraisals. NCDOT has not received confirmation from FRA about proceeding with the acquisition prior to the FONSI approval. A CCD has been submitted to update the delay in beginning the real estate phase.
Last Month:	(April 2012) NCDOT has decided to fund this project through the ARRP program which will require a EA/FONSI approval which is expected in Set 2012. This is the date that the City could begin right-of-way purchase but does not allow the time to relocate the Stampley Enterprise business. NCDOT has sent a letter to FRA requesting permission to acquire right-of-way in advance of the approved environmental document. City staff is proceeding with plat preperation and appraisals to prepare for the acquisition phase. Preparing CCD to update schedule based on the delay of getting
Cost & Schedule Com	imitments:

Estimated Cost @ Completion:	\$1,500,000.00
Planning Activities:	Complete
Design Activities:	In-progress/End 1st Q 2013
Real Estate Activities:	Start 2nd Q 2012/End 4th Q 2013
Bid Phase Activities:	TBD
Construction Activities:	TBD

May 26, 2012

May 26, 2012

Project Number:	512-12-001
Project Title:	Thermal Road Median at Charter Place
Program Category:	TRANSPORTATION
Program Title:	Transportation - Miscellaneous
Fund/Center:	2010/0047700
Project Mgr:	Jonathan Sossamon
Project Mgr Phone:	704-432-0406
Consultant:	Consultant Not Required

Project Summary:

This project will construct a planted median 8 ft wide by 45 ft long. The location will be in the center of the roadway starting at the north stop line of the intersection of Thermal & Charter Place and will run north along the center covering the area which is currently striped. The median is not to block any movements in and out of the existing drives along Thermal Road.



Vicinity Map

Project Update: Look Ahead:	June, '12: Construction completes and project is accepted.
Current Status:	May,'12: Construction begins
Last Month:	April,'12: Preconstruction meeting.

Cost & Schedule Commitments:

Estimated Cost @ Completion: \$0.00 Planning Activities: Complete Design Activities: Complete Real Estate Activities: Bid Phase Activities: Complete Construction Activities: TBD

Project Number:	512-12-009
Project Title:	Tryon St/Austin Drive Safety Improvements
Program Category:	TRANSPORTATION
Program Title:	Transportation - Miscellaneous
Fund/Center:	2010/4747200
Project Mgr:	Becky Chambers
Project Mgr Phone:	704-336-3280
Consultant:	In-House Design Project

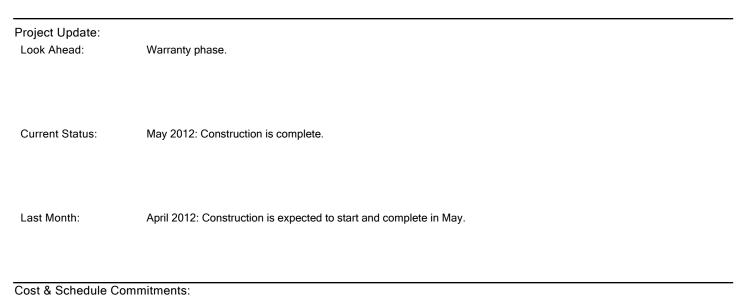
Project Summary:

This project will improve vehicular safety at the intersection of N. Tryon St. and Austin Drive by installing a directional crossover median.



Vicinity Map

May 26, 2012

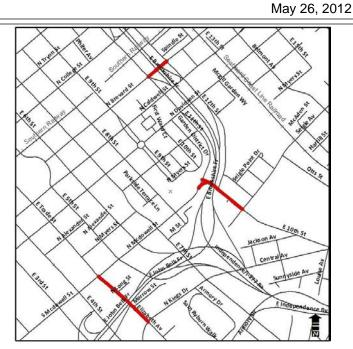


Estimated Cost @ Completion: \$0.00 Planning Activities: Complete Design Activities: Complete Real Estate Activities: Bid Phase Activities: Complete Construction Activities: Completed

Project Number:512-11-006Project Title:Underscape ImprovementsProgram Category:TRANSPORTATIONProgram Title:Transportation - MiscellaneousFund/Center:2010/0047489Project Mgr:Chandler CroftsProject Mgr Phone:704-432-5528Consultant:Primary Consultant Not Determined

Project Summary:

This project will improve pedestrian safety for the following underpasses along the I-277 corridor: 10th Street and N. Brevard St.



Vicinity Map

Project Update: Look Ahead:	Final Accecptance and Duke to install pedestrian scale lighting. (June 20120
Current Status:	Project is currently under construction.(May 2012)
Last Month:	Once all of necessary paperwork has been completed by the contractor this work will be constructed. (April 2012)

Cost & Schedule Commitments:

Estimated Cost @ Completion: \$250,000.00 Planning Activities: Complete Design Activities: In-progress/End 2nd Q 2012 Real Estate Activities: Bid Phase Activities: Complete Construction Activities: TBD